

Patapsco Regional Greenway (PRG) Updates

BPAG

November 20, 2024





PRG Plan

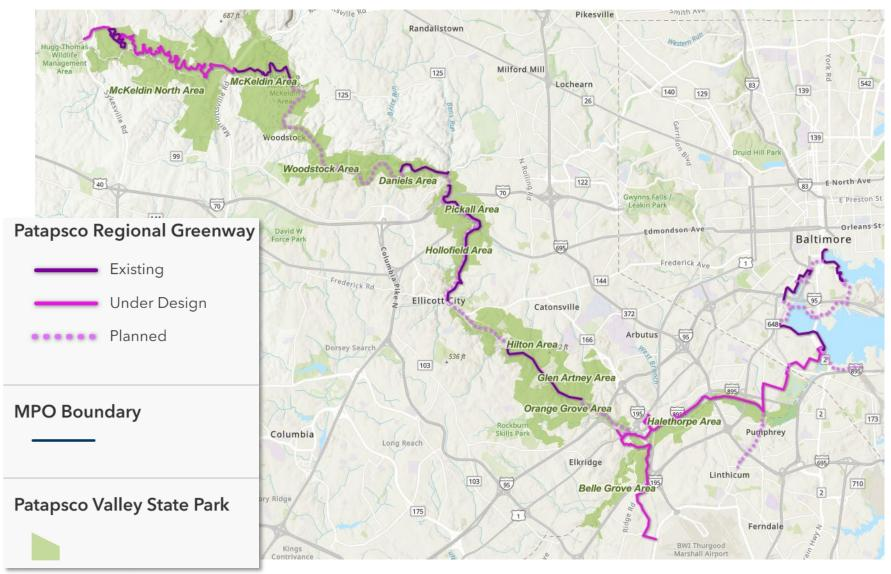
- The <u>Patapsco Regional Greenway Plan</u> was approved by the Baltimore Regional Transportation Board (BRTB) in 2017
- The Plan maps the main alignment of a 40-mile greenway
- Connecting Sykesville in Carroll County to the Baltimore Inner Harbor and traversing the Patapsco Valley in Anne Arundel, Baltimore, and Howard Counties
- Parts of the trail are already constructed and open for use
- Remaining segments will be designed and constructed based on jurisdictional priorities and funding availability

baltometro.org/transportation/plans/patapsco-regional-greenway





PRG Web Map







Existing PRG Segments

- Carroll County
 - Freedom Park Trail (1.6 miles)
- Baltimore County
 - Grist Mill Trail (5.2 miles)
- Baltimore City
 - Gwynns Falls Trail at the Middle Branch (1.6 miles)
 - Gwynns Falls Trail at Ridgely's Cove (1 mile)
 - Jones Falls Trail at the Inner Harbor (0.4 miles)
 - Waterfront Promenade (1.3 miles)
 - Port Covington Waterfront Parks (1.2 miles)





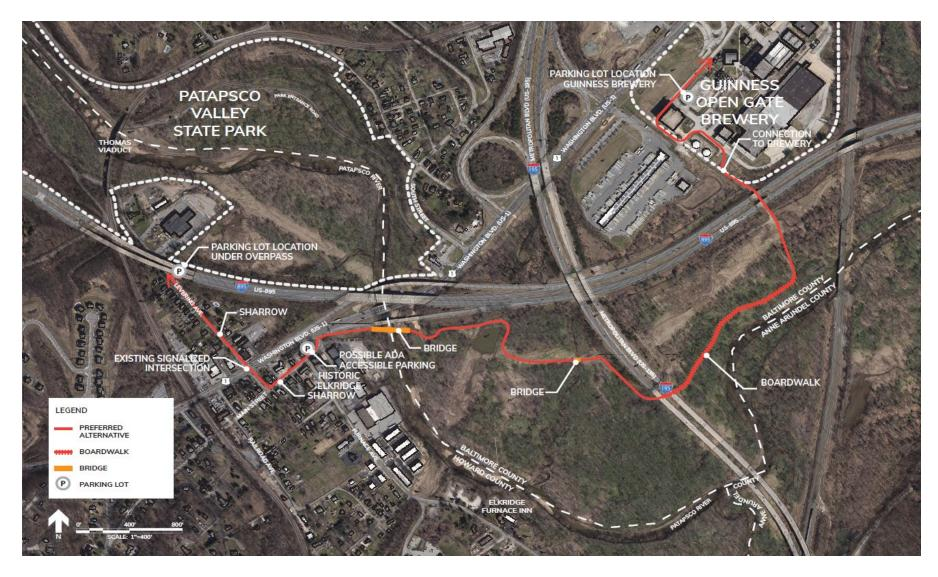
PRG Segment Design Projects

- Final Design Underway
 - Elkridge to Guinness Segment (1.8 miles)
- Preliminary Design Completed
 - Sykesville to McKeldin Segment
 - Sykesville to Freedom Park (0.4 miles)
 - Freedom Park to McKeldin (7.5 miles)
- Preliminary Design Underway
 - Guinness to Southwest Area Park Segment (5.3 miles)
 - Stoney Run Trail (4 miles)
 - Cherry Hill Segment (1.7 miles)





Elkridge to Guinness Segment








Elkridge to Guinness Segment

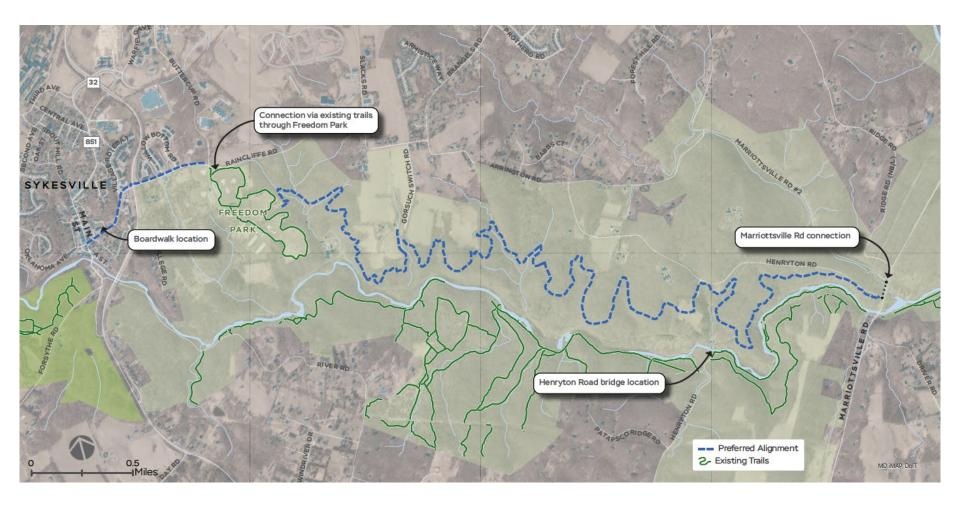
- Length: 1.8 miles
- Funded for 100% design
- 60% design underway
- 30% design completed in 2021
- Sponsored by Howard County and Baltimore County
- Connects Patapsco Valley State Park, Main Street in Elkridge, and the Guinness Open Gate Brewery







Sykesville to McKeldin Segment







Sykesville to McKeldin Segment

- 30% design completed in 2022
- Sponsored by Carroll County
- Connects the City of Sykesville to/through Patapsco Valley State Park
- Sykesville to Freedom Park
 - Length: 0.8 miles (0.4 miles new)
 - Shared use path, sidewalk, boardwalk
- Freedom Park to McKeldin
 - Length: 7.5 miles
 - Natural surface trail, bridges, boardwalk
 - Includes intersection upgrades and potentially a high-visibility crossing

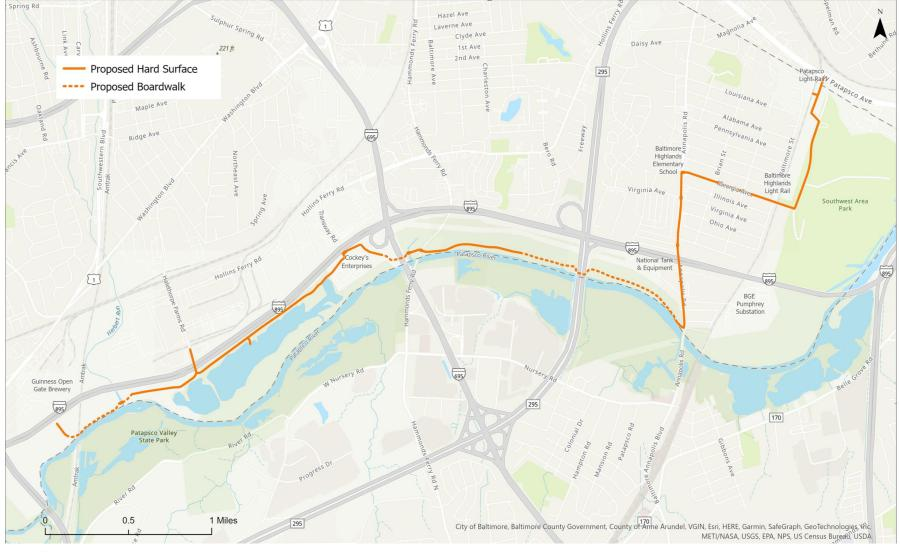








Guinness to Southwest Area Park Segment







Guinness to Southwest Area Park Segment

- Length: 5.3 miles
- 30% design nearing completion
- Sponsored by Baltimore County
- Connects to Elkridge to Guinness segment on the western end
- Connects to Southwest Area Park, MDOT MTA Patapsco Light Rail Station, and Patapsco Avenue on eastern end
- Shared-use path, boardwalk, bridges, RRFP crossings, sidepath, and bike boulevard

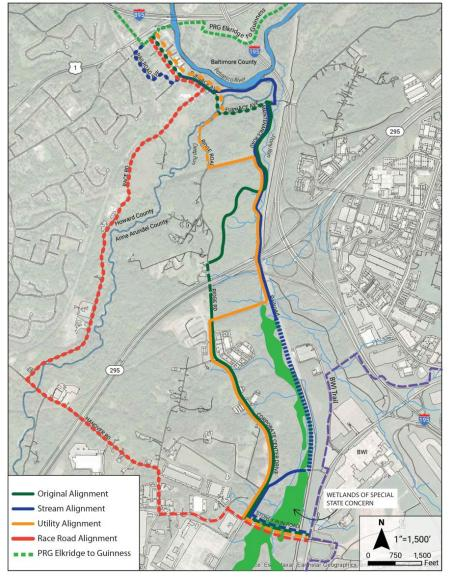






BMC 🕼

Stoney Run Trail







Stoney Run Trail

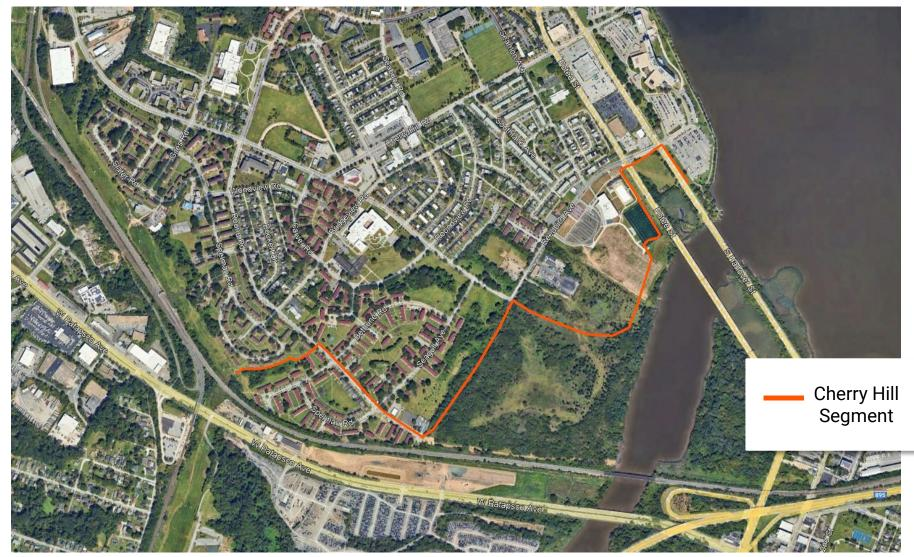
- Length: 4 miles
- 30% design nearing completion
- Sponsored by Anne Arundel County
- Connects Historic Elkridge to BWI Trail
- Preferred alignment is a combination of the Stream and Utility options
- Public comment period
 - November 20 through December 20
- Public meeting
 - Dec 11 at 6:00 p.m.
 - Severn Branch of the Anne Arundel
 - County Public Library System







Cherry Hill Segment







Cherry Hill Segment

- Length: 1.7 miles
- 30% design underway
- Sponsored by Baltimore City
- Southern end connects to planned MDOT MTA Patapsco Ave Pedestrian and Bicycle Bridge
- Northern end connects trailhead #9 of the Gwynns Falls Trail/Middle Branch Trail near the intersection of S. Hanover Street and Reedbird Avenue









PRG Operations and Maintenance Guidelines Project

- Kickoff meeting held this week
- Project approach
 - Existing conditions, policies, and data review
 - Stakeholder interviews and surveys

- Site visits
- Develop draft operations and maintenance guidelines







For More Information

Charlene Mingus | Active Transportation Planner 410.732.0500 x1008 | cmingus@baltometro.org | www.baltometro.org



@BALTOMETROCOUNCIL



