

The preparation of this document has been financed through funds provided by the Maryland Department of
Transportation and the Baltimore Metropolitan Council as matching shares for funds from the Federal Highway
Administration and the Federal Transit Administration of the United States Department of Transportation.

Electronic copies are available from the:

Baltimore Metropolitan Council's website

https://www.baltometro.org/sites/default/files/bmc_documents/general/transportation/tip/23-26/23-26TIP.pdf

Print copies are available from the:

Baltimore Metropolitan Council 1500 Whetstone Way, Suite 300 Baltimore, Maryland 21230

> Phone: 410-732-0500 Fax: 410-732-8248

Transportation Improvement Program - FY 2023-2026



Baltimore Region 2023-2026 Transportation Improvement Program	1
1.A Introduction - Summary	1
1.B Introduction - Metropolitan Planning Organization Self-Certification	6
1.C Introduction - Consistency with Maximize2045	7
II.A Federal Requirements - Requirements of the Fixing America's Surface Transportation (FAST) Act	9
II.B Federal Requirements - Environmental Justice	13
II.C Federal Requirements - Coordinating Human Service Transportation	22
II.D Federal Requirements - Additional Programs for Seniors and Persons with Disabilities	24
II.E Federal Requirements - Status of Projects from the 2022-2025 TIP and New Projects in the 2023-2026 TIP	26
II.F Federal Requirements - Conformity with Air Quality Planning	38
II.G Federal Requirements - Performance Based Planning and Programming	40
III.A Program Development - Integration with Federal, State and Local Programs	57
III.B Program Development - Federal Fund Sources for Surface Transportation Projects	58
IV. Explanation of Terms and Symbols	59
V. The Financial Plan	64
V.A The Financial Plan - Revenue Projections	66
V.B The Financial Plan - Federal Aid Assumptions	69
V.C The Financial Plan - Where the Money Comes From	71
V.D The Financial Plan - Where the Money Goes	72
V.E The Financial Plan - Documentation of Financial Capacity for Transit Activities	73
V. F The Financial Plan - FY 2023 Federal-Aid Annual Element Listing and TIP Funding Summary	74
VI. A TIP Project Information - Project and Environmental Justice Maps by Jurisdiction	97
VI.B TIP Project Information - Detailed Project Listing	105
Anne Arundel County Projects	106
Baltimore City Projects	129

Baltimore County Projects	191
Carroll County Projects	207
Harford County Projects	227
Howard County Projects	249
Maryland Transportation Authority Projects	257
Maryland Port Administration Projects	265
Maryland Transit Administration - Transit Projects	271
Maryland Transit Administration - Commuter Rail Projects	308
Office of the Secretary Projects	317
State Highway Administration (SHA) Projects	321
SHA - Regional Projects	321
SHA - Anne Arundel County Projects	343
SHA - Baltimore County Projects	356
SHA - Carroll County Projects	375
SHA - Harford County Projets	378
SHA - Howard County Projects	382
Appendices	384
Appendix A. Committee and Staff Roster	384
Appendix B. Documentation of Project Prioritization, Financial Reasonableness and Flexible Funding	389
Appendix C. Self Certification	440
Appendix D. Areawide Projects	462
Appendix E. Projects Between Funding Stages (On Hold) and Informational Projects	466
Appendix F. FY 2022-2025 TIP Amendment and Administrative Modification Log	470
Appendix G. Public Participation Component	480

Appendix H. Associated BRTB Resolutions	498
Appendix I. Glossary of Terms	503
Appendix J.	505
Project Index	508

I. INTRODUCTION

A. Summary

The Baltimore Region Transportation Improvement Program (TIP) documents the anticipated timing, cost, and rationale for federally-funded transportation improvements to be made in the Baltimore region¹ over the next four years. It is a program of specific projects, not a plan. In accordance with federal guidelines, the TIP is a translation of recommendations from the long-range transportation plan (LRTP), *Maximize2045*, for the Baltimore region into a short-term program of improvements. This includes specific capacity improvements that have been identified in the LRTP, as well as system preservation projects and operational initiatives that are supported in the LRTP but have not been previously detailed. As such, the TIP ensures consistency between LRTP recommendations and project implementation in the region.

_

The TIP also serves as a multi-modal listing of transportation projects in the region for which federal funding requests are anticipated between fiscal years 2023-2026.²

Chapter II provides a summary of the key federal requirements for the TIP, followed by several sections detailing the requirements in key areas. Chapter III describes the relationship between the TIP and other transportation plans and programs in the region, its fulfillment of federal requirements, and its regional review function. Chapter IV explains the terms and symbols used in the project listings. Chapter V presents the financial plan supporting the projects in the four year program. It also details the amount and source of federal funds to be requested for the coming fiscal year, FY 2023.

Chapter VI includes environmental justice maps and detailed project listings. The detailed project listings include all federally funded and regionally significant projects. The projects are grouped first according to the local jurisdiction or state agency responsible for their implementation. Within those sections

¹ As shown in Exhibit I-1, the Baltimore region is composed of Baltimore City and the City of Annapolis and Anne Arundel, Baltimore, Carroll, Harford, Howard and Queen Anne's counties. As a result of Census 2010, there are three federally recognized urbanized areas in the region. One includes the City of Baltimore and portions of Anne Arundel, Baltimore, Carroll, Howard and Queen Anne's County. The second includes Westminster in Carroll County. The third is Aberdeen – Havre de Grace – Bel Air in Harford County and portions of Cecil County.

 $^{^{2}}$ The Baltimore Region TIP follows the Maryland state fiscal year: July 1 to June 30

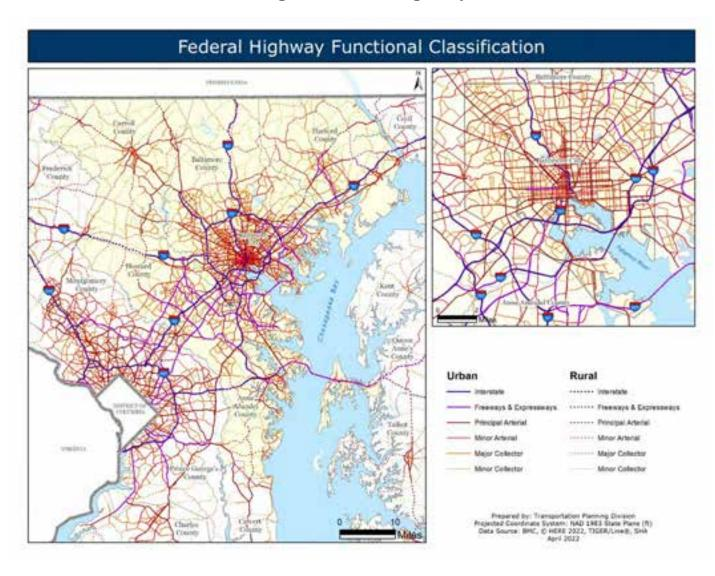
they are then grouped by category in the following order: commuter rail capacity, commuter rail preservation, enhancement program, environmental/safety, emission reduction strategy, highway capacity, highway preservation, transit capacity, transit preservation, ports, and miscellaneous. A timetable for anticipated federal funding requests is presented for each project.

The 2023-2026 TIP programs a total of \$4.25 billion. Federal funds account for \$2.59 billion of this total, with matching funds accounting for the remaining \$1.66 billion. In almost all cases, matching funds are provided by the local or state agency sponsoring the project. Rare circumstances where matching funds are provided by a private source or another local or state agency are noted in the project description in Chapter VI.

Exhibit I-1: The Baltimore Region

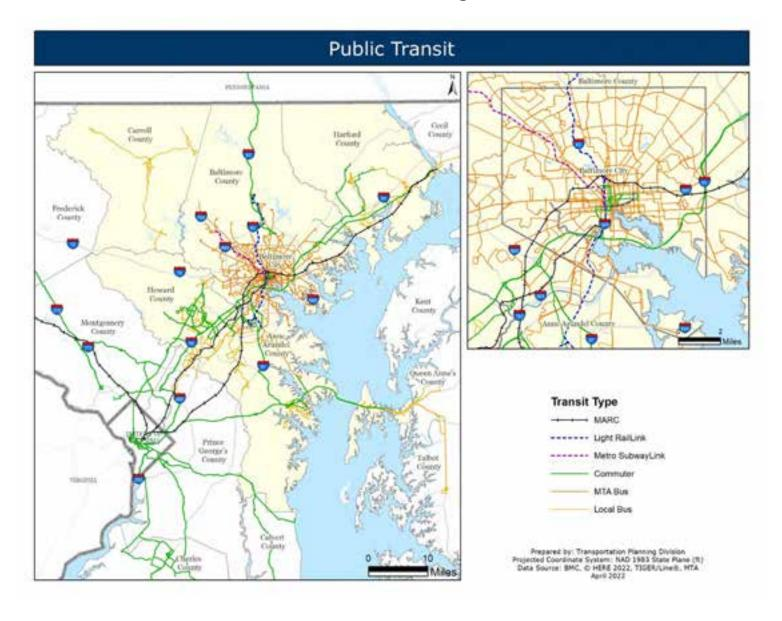


Exhibit I-2: The Baltimore Region Federal Highway Functional Classification*



^{*}See page 60 for a description of Federal Highway Functional Classifications

Exhibit I-3: The Baltimore Region – Transit



B. Metropolitan Planning Organization Self-Certification

At the time the metropolitan TIP, and the projects requesting funds in the coming fiscal year, are endorsed for funding out of the U. S. Department of Transportation (DOT), a Metropolitan Planning Organization (MPO) is required to certify that projects selected through the transportation planning process conform with all applicable federal laws and regulations. The Baltimore Regional Transportation Board (BRTB), in its capacity as the MPO for the Baltimore region, certifies under Resolution #23-04 that the transportation planning process is conducted in a manner that complies with the requirements of 23 USC 134, 49 USC 5303, 23 CFR Part 450 and 49 CFR Part 613, and Sections 174 and 176(c) and (d) of the Clean Air Act. The certification requirement directs members of the BRTB to review the planning process that has been under way and ascertain that the requirements are being met. The review serves to maintain focus on essential activities. Members of the BRTB are listed in Appendix A of this document.

The BRTB's commitment to comply with applicable federal transportation planning requirements is evidenced by the following: • the BRTB has a continuing, cooperative and comprehensive (3-C) transportation planning process that

results in plans and programs consistent with the general land use and master plans of the local jurisdictions in the urbanized area; 2 the BRTB has adopted a public participation process that fulfills the requirements and intent of public participation and outreach as defined in the Metropolitan Planning Regulations; **3** the BRTB adopted a financially constrained long-range transportation plan, Maximize2045, for the Baltimore region consistent with the metropolitan planning factors in the Fixing America's Surface Transportation (FAST) Act; 4 the BRTB maintains a Congestion Management Process (CMP); 6 the BRTB has determined that conformity (8-hour ozone) of Maximize2045 and the 2023-2026 TIP for the Baltimore region has been conducted under the U.S. Environmental Protection Agency's (EPA's) final rule as amended; and 6 the BRTB adheres to the federal Disadvantaged Business Enterprises (DBE) requirements set forth in 49 CFR Part 26.

C. Consistency with Maximize2045

In an effort to plan for future regional transportation needs and to comply with the intention of the FAST Act and the Clean Air Act Amendments of 1990 (CAAA), the BRTB endorsed *Maximize2045: A Performance-Based Transportation Plan*, the long-range transportation plan, in July 2019. The factors that guided development of *Maximize2045* are listed in the Metropolitan Planning Regulations effective May 27, 2016. These regulations continue and strengthen the emphasis on performance-based planning and programming.

Maximize2045 includes a set of overarching regional goals, specific implementation strategies that support these goals, and a series of performance measures and targets. These measures and targets are consistent with the performance-based approach to planning and programming set forth in MAP-21, the FAST Act, and corresponding regulations. These measures and targets help the BRTB and operating agencies gauge progress relative to regional goals and strategies.

The BRTB has developed and adopted performance measures for transit asset management, transit safety, roadway safety, roadway and bridge conditions, and system performance. Target selection was coordinated with the State and public transportation providers to ensure consistency. All required measures and targets were adopted in compliance with federal due dates. The measures and targets will guide the Maryland Department of Transportation and metropolitan planning organizations in carrying out the requirements of the applicable FHWA and FTA laws and regulations.

Section II.G summarizes the performance measures and targets as well as the anticipated impact of investments in the TIP on these performance measures and targets. Appendix B includes a table connecting TIP projects to *Maximize2045* goals and performance measures.

In addition to performance measures and targets, *Maximize2045* reports on forecasted regional growth in population, households and employment to the year 2045 and the projected travel demand resulting from this forecasted growth. It demonstrates how the existing and committed transportation network will likely struggle to accommodate future travel demand based on projected increases in congested VMT and vehicle hours of delay. The region may need to apply additional transportation demand management strategies to meet future performance targets related to regional mobility.

To address the projected demands on the transportation system, Maximize2045 includes a range of projects through the year 2045. It outlines a multimodal array of transportation improvements along with the requisite funding scenario needed to support the program. Non-motorized transportation alternatives are included, as well as intermodal and transportation demand management strategies. The transportation demand management strategies are particularly important to complement the infrastructure improvements and ensure the region meets the conformity requirements for transportation plans and programs by way of national air quality goals and objectives.

The capacity projects in the 2023-2026 TIP "flow" from *Maximize2045*, resulting in a prioritized subset of projects for implementation. In this way, long-range policy recommendations are translated into short-range transportation improvements.

II. FEDERAL REQUIREMENTS AND REGIONAL REVIEW FUNCTION

A. Requirements of the Infrastructure Investment and Jobs Act (IIJA)

The Infrastructure Investment and Jobs Act (IIJA) was signed into law on November 15, 2021. The requirements of the IIJA are consistent with the requirements of the FAST Act. Below is a discussion of key federal requirements that are in place regarding development of the TIP. Requirements of the IIJA include:

• Prioritized list of financially constrained improvements: The BRTB, in cooperation with state and local agencies and transit operators, have developed a prioritized and fiscally constrained TIP. Fiscal constraint means that the funds programmed in the 2023-2026 TIP are reasonably expected to be available over the timeframe covered by the TIP. Projects included in the FY 2023-2026 TIP have been cooperatively determined by members of the BRTB. The project selection process considered air quality implications and regional mobility enhancement prior to inclusion in the final TIP document.

Priority is reflected by the year in which a project is shown. Priorities and financial analysis are provided for all four years of the TIP. Financial reasonableness is evaluated on three fronts:

- MDOT ensures that federal funding requests during the TIP planning process are reasonable for our region; MDOT provides documentation of the state's capacity to meet the match requirements associated with state-sponsored projects in the TIP; and Local governments also provide documentation of the same financial reasonableness requirements to match the federal funds requested for locally sponsored projects.
- <u>Flexing Funds</u>: The TIP is required to take full advantage of the increased flexibility of Federal Highway Administration (FHWA) and Federal Transit Administration (FTA) capital funds. MDOT provides a "statement of concurrence" that consideration of this provision (flexing funds) has been utilized in the development of all state initiatives. Documentation of project prioritization, financial reasonableness and flexible funding is included in Appendix B.
- <u>Financial Plan</u>: IIJA requires that the TIP include a financial plan that demonstrates that the fiscal resources required to construct projects proposed in the TIP are reasonably expected to be available within the timeframe specified. The financial plan in Chapter V demonstrates that the region, through public and

private funding, is reasonably able to generate the projected resources needed to carry out the projects in the TIP.

- Illustrative Projects: Federal regulations for metropolitan transportation planning identify the concept of "illustrative projects" as an element of the planning process. These are projects included in a metropolitan transportation plan for illustrative purposes only. These projects could be included in the adopted transportation plan if additional funds beyond the reasonably anticipated financial resources identified in the plan become available. There is no requirement to select any project from an illustrative list of projects shown in a metropolitan plan at a future date when funding might become available. However, illustrative projects can be helpful in guiding transportation and land use planning efforts at both the regional and local levels. These illustrative projects can provide a resource from which the BRTB can select regional priorities should additional funding become available. A list of illustrative projects is included in Appendix J.
- <u>Congestion Management Process</u>: IIJA states that for "transportation management areas classified as nonattainment for ozone or carbon monoxide. . . , Federal funds may not be advanced in such area for any highway project that will result in

- a significant increase in the carrying capacity for singleoccupant vehicles unless the project is addressed through a congestion management process (CMP)". CMP guidelines were adopted by the BRTB in October, 1997. As potential capacity projects enter the state planning process, the BRTB is invited to participate in interagency discussions. This process allows the BRTB to offer recommendations during the process to address congestion prior to building additional lane capacity. At three stages in this interagency process the BRTB adopts a resolution approving the analysis to date. The BRTB also conducts ongoing data collection and monitoring to assess conditions and ascertain the effectiveness of a range of strategies to relieve congestion. To support regional CMP work, the BRTB CMP Committee meets three times per year to identify and track regional congestion locations and causes and discuss potential approaches to address congestion.
- <u>Public Involvement</u>: The public must have an opportunity to review and comment on the TIP in the early stages of preparation with at least one public meeting. The BRTB updated formal public participation procedures governing metropolitan transportation planning activities in June 2018. These

guidelines reaffirmed a framework for public participation and information dissemination.

The BRTB offered members of the public, affected public agencies, private providers of transportation and other interested parties reasonable opportunities to comment on a draft list of projects.

The draft TIP is made available on the Baltimore Metropolitan Council (BMC) website. A public meeting was held on July 26, 2022 for the public to comment on the draft TIP. This meeting was held virtually due to public health concerns presented by the Coronavirus (COVID-19). Opportunities to comment on the draft TIP were advertised on the BMC website and on BMC social media accounts, with outreach work undertaken by public involvement staff. In addition, the public was able to address the BRTB at its July and August 2022 meetings. Written comments by mail, email, or social media were accepted during the public review period. In addition, members of the public were able to submit comments directly via an interactive TIP project map. A summary of all comments received, both verbal and written, BRTB responses, and the public participation notices is included in Appendix G of the final TIP document.

The public participation process for the TIP also meets the FTA public participation requirements for the MDOT Maryland Transit Administration's (MDOT MTA) program of projects. MDOT MTA, in lieu of a separate mandated public comment period for federal funding assistance under 49 USC Sections 5307, 5310, and 5311 has exercised its option to use the procedures of the BRTB's public involvement process for the 2023-2026 TIP to satisfy the public participation requirements associated with development of the MDOT MTA Program of Projects (POP).

 <u>Listing of Obligated Projects</u>: MPO's must publish an annual listing of projects for which federal funds have been obligated in the preceding year. The list must be consistent with projects identified in the TIP, with the intent of improving the transparency of transportation spending decisions. The FY 2021 obligated listing will include all federal funds obligated in the Baltimore region from July 1, 2020 – June 30, 2021.³

- Performance-Based Planning and Programming (PBPP): The U.S. DOT published updated Metropolitan Planning Regulations on May 27, 2016 following the enactment of the FAST Act. These updated regulations continue and strengthen the emphasis on PBPP. The intent of PBPP is to aid MPOs in gauging progress relative to regionally established goals, strategies, and performance measures and targets. Federal rulemaking required MPOs to adopt a series of 25 performance measures and targets and to link investment priorities in the TIP and LRTP to the achievement of these performance measures and targets. Section II.G provides further details on PBPP.
 - <u>TIP Changes</u>: The project schedules and funding breakdowns for projects in the TIP represent the best estimates by project sponsors at the time the TIP is developed. However, project schedules and funding can change. As a result, the TIP is frequently updated throughout the year through the TIP change process. There are two types of TIP changes. TIP amendments involve major changes to a project

such as the addition or deletion of a project or a major change in project cost, timeline, or scope. Administrative modifications involve minor revisions to project costs, fund sources or project timelines.

The BRTB Public Participation Plan⁴ details procedures for TIP amendments and administrative modifications. All amendments are presented to the BRTB Technical Committee and the BRTB for consideration and approval. In addition, any project that requires a new regional emissions analysis, such as roadway or transit capacity expansions, automatically triggers a 30-day public review and public meeting. Administrative modifications are reviewed and approved by the BRTB Executive Committee.

Appendix F lists all amendments and administrative modifications to the 2022-2025 TIP.

³ The full obligated listing is available here: https://www.baltometro.org/sites/default/files/bmc_documents/general/tra nsportation/tip/21-24/2021 FederalAidObligations.pdf

⁴ The BRTB Public Participation Plan is available here: https://baltometro.org/sites/default/files/bmc_documents/general/transport_ation/advisory/PPP2018.pdf

B. Environmental Justice

Environmental Justice (EJ) seeks to ensure that the benefits and burdens of transportation investments are shared as equitably as possible among all affected communities. Specifically, EJ considers whether low-income and minority populations bear disproportionate impacts resulting from governmental decisions. Historically, EJ was borne out of civil rights and environmental complaints from low-income and minority communities. Concerns were raised, showing that these communities may suffer disproportionately from exposure to toxic chemicals and the siting of industrial plants and waste facilities.

In February 1994, President Clinton signed Executive Order 12898 entitled *Federal Action to Address Environmental Justice in Minority and Low-Income Populations*. In 1997, the U.S. Department of Transportation (DOT) issued an "Order to Address Environmental Justice in Minority Populations and Low-income Populations."

The DOT Order directs consideration of two groups: low-income persons and minorities.

FHWA and FTA allow recipients to establish their own definitions of low-income that are appropriate for the region, as long as they are at least as inclusive as the poverty guidelines set by the U.S. Department of Health and Human Services (HHS). The BRTB previously used the poverty level as its definition of low-income. However, the Public Advisory Committee criticized this definition as too low and recommended increasing it due to the region's cost of living. For example, the 2021 threshold for a four-person family with two children is just \$27,479.

In response to this critique, BMC staff reviewed alternative definitions of low-income for use in Environmental Justice mapping and analysis, the Vulnerable Populations Index, and project scoring for the upcoming LRTP. Staff conducted a review of low-income definitions used by other Metropolitan Planning Organizations (MPO) as well as an analysis of ACS data. In addition to the population living below the national poverty level, the ACS also identifies the population that lives at or below higher percentages of the poverty level to account for the higher costs of living in some areas of the country. Many of the MPOs reviewed used a higher percentage of the poverty level as their definition of low-income.

After reviewing alternatives and practices used by other MPOs, BMC staff recommended 200% of the poverty level as the new definition for low-income populations. This increases the definition of low-income to approximately \$27,000 for a one-adult family and to about \$56,000 for a four-person family. This definition has several advantages. It captures a larger portion of economically insecure persons in the Baltimore region, as the poverty level is not a living wage for the Baltimore region. It is also a close approximation to 50% of Baltimore area AMI, an income level that is utilized for some HUD programs. Another advantage is that it is readily available from the ACS for incorporation into BMC products. Finally, it is also a good approximation of a family-supporting wage. This wage is derived from the Massachusetts Institute of Technology (MIT) living wage calculator and has been utilized in a number of BMC workforce development reports and analyses.

In December 2021, the Technical Committee agreed to move forward with 200% of the poverty level as the definition of lowincome populations for use in future analyses.

Minorities are defined as a person belonging to any of the following groups:

- Person of origin in any of the black racial groups of Africa;
- Person of Mexican, Puerto Rican, Cuban, Central or South American, or other Spanish culture or origin;
- Person having origins in any of the original peoples of the Far East, Southeast Asia, or the Indian subcontinent;
- Person having origins in any of the original people of North America (American Indian, Alaskan Native) and who maintains cultural identification through tribal affiliation or community recognition; or
- Person having origins in any of the original peoples of Hawaii, Guam, Samoa, or other Pacific Islands

The DOT Order applies to all policies, programs and other activities undertaken, funded or approved by the DOT, including metropolitan planning. There are three fundamental DOT environmental justice principles:

 To avoid, minimize, or mitigate disproportionately high and adverse human health and environmental effects, including social and economic effects, on minority populations and low-income populations.

- To ensure the full and fair participation by all potentially affected communities in the transportation decision-making process.
- To prevent the denial of, reduction in, or significant delay in the receipt of benefits by minority and low-income populations.

MPOs are responsible for assessing the benefits and burdens of transportation system investments for different socio-economic groups. This includes both a data collection effort and engagement of minority and low-income populations in public involvement activities.

EJ Populations in the Baltimore Region

Low-income Populations

As stated previously, the BRTB defines low-income populations as the population below 200% of the poverty level. The primary source of data on low-income persons is the Census Bureau's American Community Survey (ACS). The Census Bureau uses a set of income thresholds that vary by size of family and number of children to determine poverty (and 200% of the poverty level). If a family's total income is less than the threshold for 200% of the poverty level, then that

family and every individual in it is considered to have an income less than 200% of the poverty level. For example, the 2021 poverty threshold for a four-person family with two children is \$27,479. This means that the 200% poverty threshold for a four-person family with two children is \$54,958.

Table 1 summarizes low-income population by jurisdiction. Population at or below 200% of the poverty line are not evenly distributed throughout the region, ranging from 12.2% of the population in Howard County to 38.3% of the population in Baltimore City. In total, 21.4% of the population in the Baltimore region have incomes at or below 200% of the poverty line.

Table 1. Low-Income Population by Jurisdiction

Jurisdiction	*Total	At or Below 200% of Poverty Line				
Jurisdiction	Population	Low Income Population	Share			
Anne Arundel	558,904	78,927	14.1%			
Baltimore City	580,311	222,432	38.3%			
Baltimore Co	807,679	176,281	21.8%			
Carroll	164,625	21,501	13.1%			
Harford	251,593	40,539	16.1%			
Howard	319,424	38,853	12.2%			
Queen Anne's	49,566	7,244	14.6%			
BRTB Region Total	2,732,102	585,777	21.4%			

Source: U.S. Census Bureau, 2016-2020 American Community Survey 5-Year Estimates (Table C17002)

^{*}Total Population for which poverty level is counted

Minority Populations

The ACS also serves as the primary data source for identifying minority populations. Minorities include individuals who are members of several population groups including Hispanic persons and non-Hispanic persons who are Black, American Indian or Alaskan Native, and Asian or Pacific Islander. Non-minorities are defined as those that are both white and non-Hispanic.

Table 2 summarizes minority population by jurisdiction. As with low-income populations, minorities are not evenly distributed throughout the region. According to the latest 5-year estimates from the ACS, the share of minorities in BRTB jurisdictions ranges from 11.7% in Carroll County to 72.7% in Baltimore City. In total, minorities make up 44.2% of the Baltimore region population while white, non-Hispanics make up the remaining 55.8%. Exhibit II-1 at the end of this section summarizes minority individuals by Hispanic or Latino origin and race.

Table 2. Minority Population by Jurisdiction

Jurisdiction	Minority Population	White, non- Hispanic Population	Minority Share	White, non- Hispanic Share
Anne Arundel	189,554	385,867	32.9%	67.1%
Baltimore City	437,857	164,417	72.7%	27.3%
Baltimore Co	363,166	465,027	43.9%	56.1%
Carroll	19,621	148,612	11.7%	88.3%
Harford	62,662	191,074	24.7%	75.3%
Howard	159,004	163,403	49.3%	50.7%
Queen Anne's	7,313	42,850	14.6%	85.4%
BRTB Region Total	1,239,177	1,561,250	44.2%	55.8%

Source: U.S. Census Bureau, 2016-2020 American Community Survey 5-Year Estimates (Table B03002)

Mapping EJ Populations in the Baltimore Region

The BRTB uses Transportation Analysis Zones (TAZ) as a basis for identifying EJ areas. TAZs are a basic unit of geography used to predict travel behavior in the BRTB's travel demand model. They are constructed using census block information and are smaller than census tracts. Having established that TAZs will be the geographic unit of analysis, we need a way to identify EJ and non-EJ TAZs. This is done through the use of a regional threshold. A TAZ is identified as an EJ area if it has a concentration of low-income population (below 200% of poverty level) or minorities greater than their respective regional averages.

The percentage of low-income population (income below 200% of the poverty level) in the Baltimore region is 21.4%. Thus, TAZs with a concentration of low-income population greater than 21.4% are considered low-income TAZs for EJ purposes. Similarly, TAZs with a concentration of minorities greater than the regional average of 44.2% are considered minority TAZs for EJ purposes. Exhibits II-2 and II-3 show the low-income population and minority population, respectively, by TAZ. Exhibit II-4 shows all EJ TAZs, breaking EJ TAZs into those exceeding the regional average for low-income population, those exceeding the regional average for minority concentration, and those exceeding both regional averages.

Additional EJ maps are available in Section VI.A: Project and Environmental Justice Maps by Jurisdiction. These maps show the locations (by jurisdiction) of specific TIP projects in relation to EJ TAZs. When these and other transportation projects enter project planning, consideration of EJ is undertaken. These studies are conducted by the appropriate state agency (e.g. MDOT SHA, etc.) or a local jurisdiction during the project planning phase. Opportunities for public participation are central to these efforts.

LRTP. Maximize2045. includes The an extensive environmental justice analysis. BMC staff utilized several measures to compare the effects on EJ and non-EJ TAZs of projects in the preferred alternative of Maximize2045, including all nonexempt projects in the TIP. These measures include accessibility to jobs and shopping, travel times for commuting and for other purposes, and proximity to key destinations such as supermarkets and hospitals. The BRTB continues to evaluate methods used by other MPOs as well as guidance issued by FHWA for additional environmental justice analysis of the TIP.

Exhibit II-1: BRTB Region Minority Populations by Race and Hispanic or Latino Origin

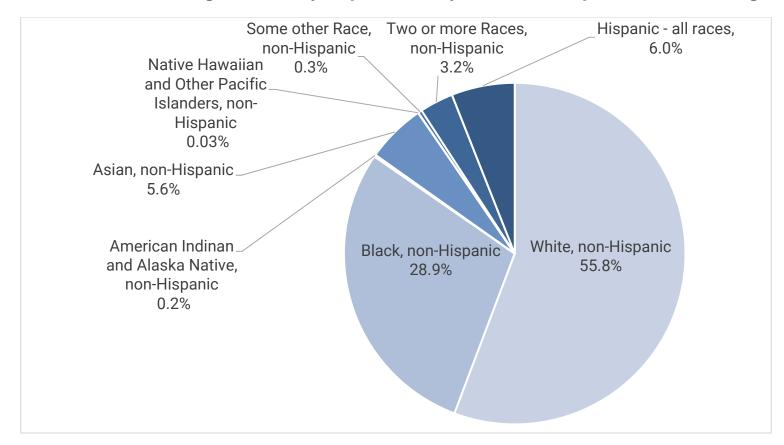


Exhibit II-2: Low Income Population by TAZ

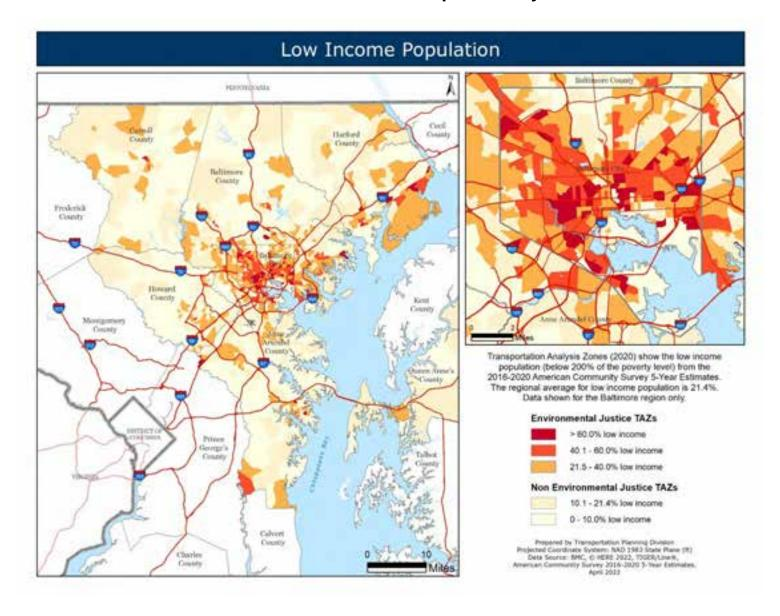


Exhibit II-3: Minority Population by TAZ

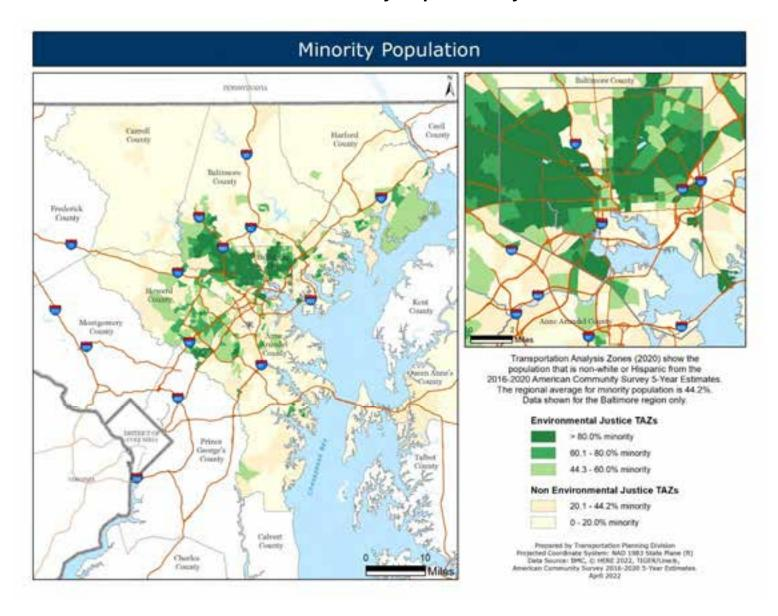
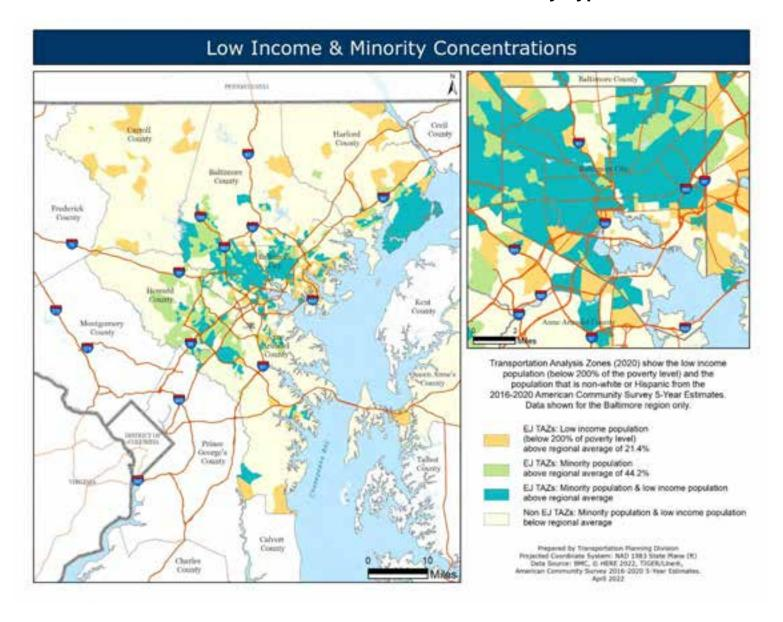


Exhibit II-4: Environmental Justice TAZs by Type



C. Coordinating Human Service Transportation

The FAST Act supported transportation initiatives for elderly and disabled populations through the FTA Section 5310 Capital Grant Program, or Enhanced Mobility of Seniors and People with Disabilities. Low-income populations are served through job access and reverse commute projects under FTA's Urbanized Area Formula Grants (Section 5307) and Formula Grants for Rural Areas (Section 5311) programs. While the FAST Act expired and was replaced by the Infrastructure Investment and Jobs Act in November 2021, some of the FAST Act funding is still in use within the current program cycles. The MDOT Maryland Transit Administration (MDOT MTA) is the administrator for all three programs, and consults with the BRTB on program implementation.

Grant recipients must certify that projects funded through these programs "are included in a locally developed, coordinated public transit-human services transportation plan". The coordinated plan identifies the transportation needs of individuals with disabilities, older adults, and people with low incomes; provides strategies for meeting those local needs; and prioritizes transportation services for funding and implementation. The BRTB is responsible for working with

MDOT MTA to facilitate the Coordinated Public Transit-Human Services Transportation Plan for the Baltimore Region. This regional plan includes the Cities of Baltimore and Annapolis, and Anne Arundel, Baltimore, Carroll, Harford, and Howard Counties. The BRTB works with MTA to review applications and make recommendations for the Section 5310 program. The Coordinated Public Transit-Human Services Transportation Plan was last updated in December 2019. An update is expected to be prepared later in 2022. Queen Anne's County is included in Coordinated Public Transit-Human Services Transportation Plan for the Upper Shore Region, which is on the same schedule.

The Maryland Job Access Reverse Commute Program (MD-JARC) was passed by the General Assembly in 2018. Modeled after the former FTA grant program of the same name, MD-JARC is designed to connect target populations with employment areas that have experienced significant growth in employment opportunities, by funding transportation services. Target populations reside in low-income areas, have limited or no access to a personal vehicle, and have limited access to fixed route transit service. Up to \$400,000 each year will be available for grants, with 70 percent of the funds

for use in urbanized areas and 30 percent for rural areas. The minimum request is \$10,000 and must be matched by a 25% local contribution.

Sample projects include 1) Extension of service hours on local fixed route systems, 2) Vanpool services, 3) Employer-provided transportation services, and 4) Demand Response / Deviated Fixed Route service. Baltimore Region projects must be endorsed by the BRTB to be considered. The BRTB last endorsed applications in January 2021. Applications are considered every two years.

D. Additional Programs for Seniors and Persons with Disabilities

In addition to administering the FTA Section 5310 and MD-JARC Programs, MDOT MTA provides paratransit service for the elderly and persons with disabilities. MDOT MTA also operates a fleet of buses that is fully accessible to the elderly and persons with disabilities. All new bus purchases are liftequipped.

As part of their training program, bus drivers receive disability awareness/passenger assistance technique training for passengers with special needs. The needs of the elderly and disabled customers, those with hidden disabilities and blind, deaf and mentally disabled travelers are discussed. The training emphasizes Americans with Disabilities Act (ADA) service requirements and techniques for communicating with the elderly and people who are disabled. Drivers also learn how to operate lift equipment and assist riders who are disabled.

MDOT MTA operates Mobility and a Reduced Fare Program for the elderly and persons with disabilities. Mobility provides comparable ADA service for those who cannot use fixed-route bus service. The Reduced Fare Program provides a 50% discount for the elderly and persons with disabilities in accordance with requirements for recipients of federal operating assistance from FTA (49 CFR 609.23).

In addition to these programs, MDOT MTA initiated two programs: MDOT MTA Call-a-Ride Service and the Senior Rides Program.

MDOT MTA Call-a-Ride

The MDOT MTA Call-a-Ride Service is open to eligible MDOT MTA Mobility customers. This program offers program participants same day transportation options through a network of taxi and sedan providers. Participants in the program can use the service for any purpose and take it to anywhere within the service area of Mobility. There is a fee of \$3.00 for each one way ride with a meter reading of \$40 or less. MDOT MTA will pay the fare up to \$40, and the participant is responsible for paying the balance of the fare that exceeds the \$40 limit in cash. Participants may be accompanied by up to 3 people per trip if all passengers start and end the ride at the same location. A limited number of wheelchair accessible taxis and sedans are available to individuals with mobility impairments who use motorized or nonfolding wheelchairs. A list of participating companies is available to users.

Senior Rides Program

Since FY 2006, MDOT MTA has awarded grants to qualified applicants statewide to encourage and facilitate the development of volunteer transportation services for low-income and moderate-income seniors. MDOT MTA has offered approximately \$180,000 in State funds each year to be matched by 25% local contributions. The projects must provide door-to-door transportation service, use primarily volunteer drivers, and have a dispatching system.

FY 2022 awards went to the following organizations in the Baltimore Region:

- Action in Maturity (AIM)
- Commissioners of St. Mary's County, Dept. of Aging
- Grace Memorial Church in Deer Creek Parish/Wilson Ministries (Getting There Ride Share)
- Lifestyles of Maryland
- Neighbor Ride
- Partners in Care Maryland
- Worcester Commission On Aging

E. Status of Projects from the 2022-2025 TIP and New Projects in the 2023-2026 TIP

As mandated by the federal regulations for metropolitan planning, major projects from the previous TIP, the 2022-2025 TIP, must be tracked and any significant delays in the planned implementation of these major projects must be explained. In order to meet this guideline, Table II-1 lists all projects from the 2022-2025 TIP by jurisdiction including the TIP ID, year of operation in the 2022-2025 TIP, year of operation in the 2023-2026 TIP (if any), and status of the project.

Table II-1 sometimes lists the year of operation in the 2023-2026 TIP as XX. This means the project is not in the new TIP either because funds have been received, the project is complete, the project is between funding stages, the project is on hold, or the project is not being pursued. The reason is noted in the project status. Ongoing means that this project continues year after year. NA means not applicable, usually used for a study where the year of operation has yet to be determined.

Table II-2 lists projects that are new to the 2023-2026 TIP. Additional details on these projects are available in Chapter VI.

Table II-1: Status of Projects from the 2022-2025 TIP					
Year of Operation					
Project	TIP ID	22-25 TIP	23-26 TIP	Project Status	
Anne Arundel County					
Hanover Road Corridor Improvement	11-1801-42	TBD	TBD	The project is at 90% design, with land acquisition in progress	
Furnace Avenue Bridge over Deep Run	11-1103-13	TBD	TBD	In Schematic Design. Anticipated completion of NEPA 10/22. Anticipated Ad 6/24 with NTP 12/24 and completion 12/25.	
Harwood Road Bridge over Stocketts Run	11-1208-13	2023	2023	Project Scheduled to Advertise in June 2023, and is on track.	
Magothy Bridge Road Bridge over Magothy River	11-1402-13	2024	2024	Project is ready to advertise pending final permitting from the Coast Guard.	
O'Connor Road Bridge over Deep Run	11-1403-13	2026	2026	In Schematic Design, NEPA phase underway with approval expected June 2022. Anticipated Ad date July 2024, NTP Jan. 2025 with completion in March 2026.	
McKendree Road Culvert over Lyons Creek	11-1601-19	2023	2023	Started final design, Plats underway. Possible Design Change due to MDE hydraulic calculations, working with MDOT SHA to resolve.	
Polling House Road Bridge over Rock Branch	11-1602-13	2026	2026	To accommodate potential stream restoration project, negotiating modification with consultant. NEPA approval expected Feb. 2023. Ad date January 2024, NTP July 2024 with construction completion in July 2025	
Hanover Road Bridge over Deep Run	11-2105-13	2026	2026	In Schematic Design. Anticipated NEPA approval July 2023, Ad for construction June 2024, NTP Dec. 2024, completion Dec. 2025.	
Conway Road Bridge over Little Patuxent River	11-2106-13	2027	2027	In Schematic Design. Surveys underway. NEPA approval expected in Nov. 2022, Ad for construction March 2025, NTP Sept. 2025, Completion Sept. 2026.	
Jacobs Road Bridge over Severn Run	11-2107-13	2027	2027	In Schematic Design. 15% Design Review anticipated in Spring. NEPA approval expected Nov. 2022, Ad for construction March 2025, NTP Sept. 2025 with completion in Sept. 2026.	
Parole Transportation Center	11-2101-66	2025	2025	In Schematic Design. NEPA - 9/22, AD - 7/23, NTP - 1/24, Construction Complete - 1/25	
Baltimore City					
Citywide Traffic Signals, Intelligent Transportation System and Safety Improvements	12-1218-07	Ongoing	Ongoing	Signal construction at 28 locations, CCTV and rewiring, ITS deployment, and signal timing optimization work planned for FY23-26	

Table II-1: Status of Projects from the 2022-2025 TIP					
Year of Operation					
Project	TIP ID	22-25 TIP	23-26 TIP	Project Status	
Transportation Management Center Upgrade	12-1701-04	2022	2025	Signal construction at 28 locations, CCTV and rewiring, ITS deployment, and signal timing optimization work planned for FY 23-26	
Greenway Middle Branch Phase 2	12-2102-03	2025	2025	Construction delayed until FY24 due to engineering contract procurement delays.	
Perring Parkway Ramp over Herring Run	12-1215-13	2023	2025	95% design stage, advertisement for construction in 2022. Year of operation delayed due to delays in advertisement for construction.	
Sisson Street Bridge over CSX Railroad	12-1216-13	2024	2024	Design is complete,. CSX is no longer providing funding. Bridge closed in February 2022 due to deteriorated conditions. BCDOT to re-evaluate funding.	
Wilkens Avenue Bridge over Gwynns Falls	12-1403-13	2025	XX	Design complete, advertising for construction in early 2022 with project completion in 2025	
Belair Road Complete Streets	12-1404-11	2025	2026	Phase I is complete. Phase III funded for FY 2023; final phase II design funds were appropriated in FY 2022. Design is expected to be complete in 2023 with advertisement in FY 2024.	
Remington Avenue Bridge over Stony Run	12-1602-13	2024	2024	95% Design Stage. Expecting to advertise for construction in 2022. Working on re-authorization of NEPA.	
Radecke Avenue and Sinclair Lane over Moores Run	12-1603-13	2026	2026	Design is expected to start in 2023. Need the Federal Aid design contracts in order to have consultant selection process.	
I-83 Concrete Deck Mill and Resurface	12-1604-13	2025	2026	Engineering funds were authorized in FY 2020 but design has not yet begun. Construction advertisement anticipated in FY 2024.	
Moravia Road Ramp Bridge over Pulaski Highway	12-1605-13	2026	2029	Design is expected to start in 2023. Need the Federal Aid design contracts in order to have consultant selection process.	
MLK Boulevard and Howard Street Intersection Improvements	12-1706-11	2023	XX	Project advertised for construction on Dec. 27, 2021. Contracts not yet awarded. Project completion in 2023.	
25 th Street Rehabilitation from Greenmount Avenue to Kirk Avenue	12-2001-11	2026	2027	Funds for final design appropriated in FY 2022 with engineering expected to be complete in FY 2023; estimated total cost has been revised due to changes in preliminary estimated cost. NEPA has been approved.	
41st Street over I-83, MTA Light Rail Tracks, and Jones Falls	12-2002-13	2030	2030	Design is expected to start in 2023. Need the Federal Aid design contracts in order to have consultant selection process.	

	Table II-1: Sta	-		UZZ-ZUZƏ TIP	
Year of Operation					
Project	TIP ID	22-25 TIP	23-26 TIP	Project Status	
Citywide Asset Management	12-2003-19	Ongoing	Ongoing	A citywide ADA ramp analysis and an ADA self-compliance report were completed in FY 2021. BCDOT is finalizing its citywide GIS asset inventory. Programmed funds will be used for a pavement management system including the collection of pavement condition data and the creation of an optimized six-year maintenance and Capital Improvement Plan. BCDOT will utilize federal aid funding for eligible roads and local funding for the remaining roads of the network.	
Fremont Avenue Rehabilitation from Lafayette Avenue to Presstman Street	12-2007-11	2025	2025	Funds appropriated for final design in FY 2022; Estimated total cost has been revised. Construction is expected to begin in FY 2024	
Hanover Street over CSX	12-2008-13	2027	2027	Design is expected to start in 2023. Need the Federal Aid design contracts in order to have consultant selection process.	
Madison Street Rehabilitation from North Milton Avenue to Edison Highway	12-2010-11	2025	2025	Funds appropriated for final design in FY 2022; Estimated total cost has been revised as a result of material escalation. Construction to begin in fall of 2024.	
Park Heights Avenue from West Rogers Avenue to Strathmore Avenue	12-2011-11	2026	2027	Funds for final design in FY 2023 with design completion in FY 2024; Estimated total cost has been revised.	
Patapsco Avenue from Magnolia Avenue to Patapsco River Bridge	12-2012-11	2026	2026	Funds for final design in FY 2023 with completion expected in FY 2024; Construction to begin in 2025. Estimated total cost has been revised.	
Pennington Avenue Rehabilitation from Birch Street to East Ordnance Road	12-2013-11	2026	2026	Funds appropriated for final design in FY 2022 with completion in FY 2023; Estimated total cost has been revised. Construction will be advertised in FY 2024.	
RAISE Transit Priority Project (Previously known as East-West Bus Corridor)	12-2201-64	2025	2025	Funding agreement between BCDOT and MDOT MTA was signed and engineering began in FY 2022. Advertisement anticipated in Spring 2024 with completion in fall of 2025	
Harford Road Bridge over CSX	12-2106-13	2024	2024	65% design stage. CSX is leading and funding design. Construction advertisement is anticipated in FY 2022.	
Capital Project Delivery Services	12-1901-99	Ongoing	Ongoing	BCDOT continues its design efforts for the project management tool, Oracle's Unifier. Initial rollout is expected in FY 2022. Following implementation, Unifier will be used to enhance project management capacity in BCDOT's workforce.	

	Table II-1: Sta	-		022-2025 TIP
Positive	TID ID		of Operation	Port of Other
Project	TIP ID	22-25 TIP	23-26 TIP	Project Status
Baltimore County				
Dogwood Road Bridge No. B-0072 Over Dogwood Run	13-0001-13	2024	2024	Project is in production. Re-coordination of NEPA/Section 106 review underway. County is engaging a design consultant for the redesign efforts due to change in stream alignment and updated design criteria. The cost of the redesign will be 100% County funded. Current schedule is to advertise in June 2023 with construction being completed in 2024. This schedule is contingent on clearing all environmental and right of way acquisitions.
Mohrs Lane Bridge No. B-0143 over CSX Railroad	13-0803-13	2025	2026	Engineering is proceeding with a redesign necessitated by resolution of a drain issue with CSX. Engineering is anticipated to be completed in early 2023 and advertise for construction in July 2023. The ad date is contingent on clearing environmental and right of way constraints.
Hammonds Ferry Road Bridge No. B-0100 over CSX Railroad	13-1012-13	2024	2024	Project is in engineering production with an anticipated construction advertisement date of April 2023. This advertisement date is contingent on clearing all utility and CSX coordination issues in a timely manner.
Lansdowne Boulevard Bridge No. B-0113 over CSX Railroad	13-1105-13	2028	XX	Engineering is tentatively planned to begin in FY 2023 with construction beginning in FY 2026 but funding has not been identified.
Piney Grove Road Bridge No. B-0140 over CSX railroad	13-1107-13	2032	2029	Engineering is planned to begin in FY 2023 with construction beginning in FY 2027. Project requires transfer bridge ownership from CSX to Baltimore County.
Peninsula Expressway Bridge No. B-0119 over CSX Railroad	13-1108-13	2030	2026	Engineering has been moved up to begin in FY 2023. NEPA/Section 106 review to take place during preliminary design. This project has been advanced due to the current condition of the structure making it a higher priority project. Construction is anticipated in FY 2024.
Sparks Road Bridge No. B-0018 over Gunpowder Falls	13-1206-13	2024	XX	This project has been removed from the program as it is being re-scoped as a maintenance/repair project fully funded by the County.
Golden Ring Road Bridge No. B-0110 over Stemmers Run	13-1208-13	2027	2027	This project has been moved up in the program due to advanced deterioration that has resulted in the need to close the bridge to traffic. Engineering is to begin in FY 2022 and construction is planned for FY 2023.

	Table II-1: Sta	-		022-2025 TIP
			of Operation	
Project	TIP ID	22-25 TIP	23-26 TIP	Project Status
Rolling Road Bridge No. B-0358 over Branch of Dead Run	13-1209-13	2031	XX	This project has been removed from the program. Due to structure type and location of defects, full replacement is not necessary. County to investigate repair options.
Rossville Boulevard Bridge No. B-0132 over Amtrak & Orems Road	13-1701-13	2029	2027	Engineering is planned to begin in FY 2023 with the NEPA/Section 106 review taking place during preliminary design. Construction is planned for FY 2025. Due to size of structure, AMTRAK involvement and the need to construct the new bridge in stages, a three year construction duration is anticipated.
Bridge Inspection Program	13-8901-14	Ongoing	Ongoing	Ongoing program
Carroll County				
Shepherds Mill Road Bridge over Little Pipe Creek	14-1102-13	2022	XX	Revised PS&E submitted July 2021, ROW Certification obtained January 2022, Authorization to Advertise received from FHWA on 3/1/22. Construction anticipated Summer/Fall 2022/Spring 2023 dependent on how quickly NTP for Construction can be issued.
Stone Chapel Road Bridge over Little Pipe Creek	14-1103-13	2025	2025	Design is underway - Revised design study submitted December 2021 and February 2022. Need new proposal with MDOT SHA to progress design forward. Engineering funds allocated in 2022 are sufficient to progress the design. Anticipated schedule includes Preliminary Engineering through Environmental Clearance in FY 23 and Final Engineering will be completed in FY 24. Anticipated Construction in FY 25.
Babylon Road Bridge over Silver Run	14-1601-13	2026	XX	Project needs revisions made to Type, Size, and Location (TS&L) submission before it can be approved by MDOT SHA.
Gaither Road Bridge over South Branch Patapsco River	14-1602-13	2029	2029	Administrative preliminary paperwork to be completed at a later date due to reorganization of priorities, with engineering planned to begin in FY 2025. Anticipated year of operation extended to 2029.
McKinstrys Mill Road Bridge over Sam's Creek	14-1603-13	2025	2025	Design Study was submitted in October 2021. Revised Design Study submitted December 2021. Will need new proposal with MDOT SHA to progress design forward in 2022.
Hughes Shop Road Bridge over Bear Branch	14-1802-13	2025	2025	Design Study submitted October 2021. Revised Design Study submitted December 2021. Will need new proposal with MDOT SHA to progress design forward in 2022.

	Table II-1: Stat	tus of Projec	ts from the 20	022-2025 TIP
		Year o	of Operation	
Project	TIP ID	22-25 TIP	23-26 TIP	Project Status
Old Kays Mill Culvert over Beaver Run	14-2101-13	2028	2028	Administrative paperwork to be completed at a later date due to reorganization of project priorities. Holding action repairs may be needed. Preliminary engineering may be moved out to FY27, and Construction moved out to FY29.
Brown Road Culvert over Roaring Run	14-2102-13	2026	2026	Planning for preliminary engineering will begin in FY 2024.
McKinstrys Mill Road over Little Pipe Creek	14-2103-13	2027	2027	Administrative preliminary paperwork to be completed at a later date due to reorganization of projects based on priority. Planning for preliminary engineering will begin in FY26.
Patapsco Road Bridge over East Branch Patapsco River	14-2201-13	2024	2024	Administrative preliminary paperwork to be completed. Preliminary Engineering work will begin in FY23. This was newly added to the TIP via amendment in FY22.
Upper Beckleysville Road Bridge over Murphy Run	14-2202-13	2024	2024	Administrative preliminary paperwork to be completed. Preliminary Engineering will begin in FY23. Project was newly added to the TIP via amendment in FY22.
Bridge Inspection Program	14-9401-14	Ongoing	Ongoing	Ongoing program.
Harford County				
Abingdon Road Bridge #169 over CSX Railroad	15-1001-13	2025	2025	Expected to be in operation in 2025. TSL/Foundation + NEPA Approved, currently working with consultant to finalize scope for final design. Construction anticipated in FY 24.
Stafford Road Bridge #24 over Deer Creek	15-1501-13	2023	XX	Project advertised for construction, with completion expected in May 2023. Construction will be scheduled so that the bridge is closed between Labor Day and Memorial Day to limit the impact to summer traffic in Susquehanna State Park.
Glenville Road Bridge #30 over Mill Brook	15-1601-13	2025	2026	Project is in the preliminary stage with anticipated construction advertisement in spring/summer of 2026 and completion in fall/winter of 2026
Grier Nursery Road Bridge #43 over Deer Creek	15-2001-13	2025	2025	Project funded for construction in FY 2025. Working towards TSL/Foundation submission which is anticipated by August/September 2022. NEPA approval 2022/2023.
Hookers Mill Road Bridge #13 over Bynum Run	15-2002-13	2024	2026	Funded for construction in FY25. Delayed due to design work approval. Design started in FY21. Project is in the preliminary stage. Anticipated advertisement in spring/summer of 2026 and completion in fall/winter of 2026.

Table II-1: Status of Projects from the 2022-2025 TIP							
		Year o	of Operation				
Project	TIP ID	22-25 TIP	23-26 TIP	Project Status			
Madonna Road Bridge #113 over Deer Creek	15-2101-13	2025	2026	Funded for construction in FY 26. Design has not started yet. Waiting on the approvals and the NTP. Anticipated constructions advertisement and completion in 2026.			
St. Clair Bridge Road Bridge #100 over Deer Creek	15-2102-13	2028	2028	Preliminary design/NEPA to begin in 2025.			
Stafford Road Bridge #162 over Buck Branch	15-2103-13	2027	2027	Preliminary design/NEPA to begin in 2023.			
Trappe Church Road Bridge #161 over Hollands Branch	15-2104-13	2027	2027	Funded for construction in FY 2026. Design has not started yet. Working on project scope, man-hours and submission for the approvals. The consultant has not been assigned yet on this project.			
Moores Road Bridge #78 over a tributary of Gunpowder Falls	15-2201-13	2027	2027	Engineering to begin in FY 24.			
Hess Road Bridge #81 over Yellow Branch	15-2202-13	2029	2029	Design to begin in FY 2025			
Bridge Inspection Program	15-9411-14	Ongoing	Ongoing	Ongoing			
Howard County							
Snowden River Parkway: Broken Land Parkway to Oakland Mills Road	16-1410-41	2025	2025	Two break out intersection projects have been completed, construction of sidewalk between Berger Rd and Lincoln Tech entrance and land acquisition of EB right turn lane into Minstrel are underway			
US 29/Broken Land Parkway Interchange and North South Connector Road	16-1901-42	2023	2024	This is a developer project. The project is at 60% design and is expected to be complete in 2024			
Bridge Repairs and Deck Replacement	16-0436-13	Ongoing	Ongoing	All projects are in design or construction phases			
Replacement of Bridge No. HO-040 on Union Chapel Road over Cattail Creek	16-2201-13	2024	2024	Design consultant selected to develop 30% plans including NEPA. Final design expected to be complete by Dec. 2023 with anticipated ad in spring 2024			
Maryland Port Administration							
Dundalk Marine Terminal Resiliency and Flood Mitigation Improvements	30-2101-82	2026	2026	The NEPA process is ongoing. Construction is anticipated to begin in FY 2023 and be complete in 2026.			
Howard Street Tunnel	32-2101-83	2025	2025	Pre-construction activities are ongoing. The Environmental Assessment for NEPA approval was issued on Feb. 26, 2021. Construction is anticipated to begin in FY 2022 after agreements are signed with FRA and CSX. Construction completion delayed to early 2025 as a result of delays in obtaining NEPA approval.			

Table II-1: Status of Projects from the 2022-2025 TIP							
		Year o	of Operation				
Project	TIP ID	22-25 TIP	23-26 TIP	Project Status			
Maryland Transportation Authority							
I-95 Fort McHenry Tunnel: Port Covington Access	22-1901-45	2029	2029	Planning is underway and planning funding is shown for MDTA's oversight of the planning phase which is being funded by a private developer. Construction schedule to be determined.			
I-895/Baltimore Harbor Tunnel Toll Plaza and Interchange Improvements	22-2201-19	2027	2027	Engineering should be completed in the FY 2023 to FY 2024 timeframe. Construction is anticipated to begin in the FY 2025 timeframe, with project completion in 2027.			
I-95 Express Toll Lane Northbound Extension	25-1801-41	2027	2027	The I-95 ETL Northbound Extension (part of Section 200) is being developed in two phases. Phase I has a total of 9 projects. Six projects are complete, two are currently under construction and construction is expected to start in summer 2022 for the last project. Phase 2 has a total of 15 projects. Four are complete, four are under construction, one is in the procurement stage and the remaining 6 are in design.			
I-95 Southbound Part-Time Shoulder Use	25-2101-41	2025	2026	Engineering resumed in October 2020. Engineering will be completed in FY 2023 timeframe. Year of Operation changed to 2026.			
MTA - Transit				-			
MDOT MTA Transportation Alternatives Program Grants	40-2104-29	Ongoing	XX	Engineering for Belair Road and Garrison Boulevard Transit Priority Initiatives and the Patapsco bike/ped bridge began 2021 with completion 11/2022. No additional funds are being requested at this time.			
Urban Transit Systems – Capital Assistance	40-1602-05	Ongoing	Ongoing	Projects are ongoing and on schedule			
Bus and Paratransit Vehicle Overhaul and Replacement	40-1802-05	Ongoing	Ongoing	Project is ongoing. FY 2022			
Rural Transit Systems - Capital Assistance	40-9501-05	Ongoing	Ongoing	Projects are ongoing and on schedule			
Small Urban Transit Systems – Capital Assistance	40-9502-05	Ongoing	Ongoing	Projects are ongoing and on schedule			
Ridesharing - Baltimore Region	40-9901-01	Ongoing	Ongoing	Projects are ongoing and on schedule			
Small Urban Transit Systems - Operating Assistance	40-0104-61	Ongoing	Ongoing	Projects are ongoing and on schedule			
Kirk Bus Facility Replacement - Phase 1 & 2	40-1203-65	2021	2021	Building became operational June 2021. Completion of punch list work and commissioning ongoing including warranty period to remain in affect 2 years after opening, anticipated to remain active for warranty period till June 2023			

	Table II-1: Stat	tus of Project	ts from the 20	022-2025 TIP					
	Year of Operation								
Project	TIP ID	22-25 TIP	23-26 TIP	Project Status					
Bus and Rail Preventive Maintenance	40-1204-64	Ongoing	Ongoing	Preservation projects ongoing					
Seniors and Individuals with Disabilities	40-1502-69	Ongoing	Ongoing	Projects are ongoing and on schedule					
Urban Transit Systems – Operating Assistance	40-1603-61	Ongoing	Ongoing	Projects are ongoing and on schedule					
Agencywide System Preservation and Improvement	40-1801-64	Ongoing	Ongoing	Various projects ongoing					
Bus System Preservation and Improvement	40-1803-64	Ongoing	Ongoing	Project is ongoing. Boiler and other miscellaneous facility preservation improvement projects in the future. No funding programmed until FY 2023.					
Metro and Light Rail Rolling Stock Overhauls and Replacement	40-1804-63	Ongoing	Ongoing	29 of 53 Light Rail Vehicles accepted for revenue service. Projected delivery of final car is 1/31/2024.					
Metro and Light Rail System Preservation and Improvement	40-1805-64	Ongoing	Ongoing	Various projects are ongoing					
Rural Transit Systems - Operating Assistance	40-9204-61	Ongoing	Ongoing	Project is ongoing and on schedule					
MTA - Commuter Rail									
MARC Rolling Stock Overhauls and Replacement	70-1501-53	Ongoing	Ongoing	Nineteen overhauled cars have been delivered to MTA and are operating in revenue service. Nine cars are at the contractor's facility in various stages of overhaul					
MARC Improvements	70-1502-54	Ongoing	Ongoing	Funds for this project are split 50/50 between the Baltimore and Washington region TIPs as commuter rail funds can be used anywhere MARC runs. Construction on the Brunswick and Camden lines began late 2019. MARC Positive Train Control (PTC) is ready to begin testing on the Penn Line pending Amtrak readiness. The MARC Penn-Camden Connector has completed design. Partial procurement scheduled and funded in FY 2025.					
MARC Facilities	70-1503-55	Ongoing	Ongoing	Various projects ongoing					
MDOT - Office of the Secretary									
State Safety Oversight	90-1401-39	Ongoing	Ongoing	Ongoing project					
Baltimore-Washington Superconducting Maglev (SCMAGLEV) Project	90-1901-99	NA	NA	Planning activities are underway. The Draft Environmental Impact Statement and Draft Section 4(f) Evaluation were released for public comment in January 2021.					
State Highway Administration									
Areawide Transportation Alternatives Projects	60-9903-29	Ongoing	Ongoing	Ongoing					
Areawide Environmental Projects	60-9506-38	Ongoing	Ongoing	Ongoing					

Table II-1: Status of Projects from the 2022-2025 TIP							
		Year o	of Operation				
Project	TIP ID	22-25 TIP	23-26 TIP	Project Status			
Areawide Congestion Management	60-9504-04	Ongoing	Ongoing	Ongoing			
Areawide Bridge Replacement And Rehabilitation	60-9310-13	Ongoing	Ongoing	Ongoing			
Areawide Resurfacing And Rehabilitation	60-9501-11	Ongoing	Ongoing	Ongoing			
Areawide Safety And Spot Improvements	60-9508-19	Ongoing	Ongoing	Ongoing			
Areawide Urban Reconstruction	60-9511-19	Ongoing	Ongoing	Ongoing			
Morgan State University Transportation Research Program	60-0702-99	Ongoing	Ongoing	Ongoing			
MD 175: Sellner Road/Race Road to McCarron Court	61-1701-41	2024	2025	Project advertised 2/17./22 NTP 4/25/22 Construction anticipated to begin in spring 2022			
MD 173: Bridge Replacement over Rock Creek	61-2101-13	TBD	TBD	Engineering ongoing; construction not currently funded			
I-695: US 40 to MD 144	63-1601-41	2021	2021	Road construction completed in summer 2021; noise barrier construction to begin in 2022			
I-695: I-70 to MD 43	63-1802-41	2024	2024	Construction underway. Estimated completion fall 2024			
I-83: Bridge Replacement over Padonia Road	63-1701-13	2022	2022	Construction to be complete in July 2022			
US 1: Bridge Replacement over CSX	63-1704-13	2022	2022	Construction ongoing with completion anticipated in fall 2022			
US 40: Bridge Replacements over Little & Big Gunpowder Falls	63-1706-13	2022	2023	Construction ongoing with completion anticipated in early 2023. Project delayed due to water infiltration work.			
MD 151/MD 151B: Bridge Replacements	63-2001-13	2024	2024	Construction ongoing with anticipated completion in 2024. Utility work will continue into FY 2025			
I-695: Bridge Replacement on Putty Hill Avenue	63-2002-13	2023	2025	Utility relocation ongoing; bridge construction delayed due to complicated utility relocation			
I-695: Reconstruction of Interchange at I-70	63-2201-12	2027	2027	Engineering, public involvement and NEPA activities underway. Advertisement for Construction anticipated in Summer 2023			
I-95/I-695 Interchange Bridge Deck Replacement	63-2202-13	2024	2024	Engineering ongoing with construction to begin in summer 2022			
MD 91: Bridge Replacements over North Branch of Patapsco River and MD Midland Railroad	64-2201-13	2024	2024	Engineering and right-of-way acquisition underway; initiated as part of areawide project. Anticipated project completion in winter 2-23/2024.			
MD 24: South of Stirrup Run Culvert to Deer Creek Bridge, Section G	65-1601-12	TBD	TBD	Engineering ongoing with approximately 75% design complete.			
US 1: Bridge Replacements at Tollgate Road and Winters Run	65-2101-13	2025	2026	Engineering ongoing with 30% design complete. Advertisement date delayed due to design funding.			
MD 32: Linden Church Road to I-70, Capacity & Safety Improvements	66-1703-41	2022	2022	Construction ongoing, with completion anticipated in fall 2022			

Table II-1: Status of Projects from the 2022-2025 TIP						
Year of Operation						
Project	TIP ID	22-25 TIP	23-26 TIP	Project Status		
MD 835C Sidewalk: Cockey Lane to Old Love Point Road	67-2101-03	TBD	XX	Engineering Complete. Project is not yet funded for construction.		

	Table II-2: New Projects in the 2023-2026	TIP		
Agency	Project	TIP ID	Project Category	Year of Operation
Baltimore City	Northern Parkway at Falls Road Traffic Safety and Bike Facility Improvements	12-2301-39	Environmental/Safety	2027
Baltimore City	Russell Street Pavement Rehabilitation from Russell Street	12-2302-11	Highway Preservation	2027
Baltimore City	Frederick Avenue ADA Upgrades (Brunswick to S. Pulaski)	12-2303-25	Environmental/Safety	2028
Baltimore City	Communication Upgrades - Wireless	12-2304-07	Emission Reduction Strategy	2028
Baltimore City	Orleans Street Bridge over I-83 and City Streets*	12-1601-13	Highway Preservation	2028
Baltimore City	Brehms Lane over Herring Run*	12-2005-13	Highway Preservation	2028
Baltimore City	Howard Street over I-83, CSX, Amtrak, and Jones Falls*	12-2009-13	Highway Preservation	2030
Baltimore City	Waterview Avenue over Ramp to 295*	12-2015-13	Highway Preservation	2027
Baltimore City	Pavement Management System*	12-1206-99	Miscellaneous	2026
MDOT – Maryland Port Administration	Port of Baltimore Rail Capacity Modernization Project	30-2301-83	Ports	2026
MDOT – Maryland State Highway Administration	MD 2: US 50 to Arnold Road	61-2301-41	Highway Capacity	TBD
MDOT – Maryland State Highway Administration	MD 3: Waugh Chapel Road/Riedel Road to MD 32/I-97	61-2302-41	Highway Capacity	TBD
MDOT – Maryland State Highway Administration	MD 170: Norcross Lane to Wieker Road	61-2303-41	Highway Capacity	TBD
MDOT – Maryland State Highway Administration	MD 214: MD 468 to Camp Letts Road	61-2304-41	Highway Capacity	TBD
MDOT – Maryland Transit Administration	Eastern Bus Facility	40-2301-65	Rehabilitation of Facilities	2026
MDOT – Maryland Transit Administration	Zero Emission Infrastructure and Rolling Stock	40-2302-63	Rehabilitation of Facilities	2026

^{*}Projects appeared in previous TIPs but were not included in the 2022-2025 TIP due to lack of funding and are now requesting funds in the 2023-2026 TIP.

F. Conformity with Air Quality Planning

The Clean Air Act Amendments require careful evaluation of the conformity between transportation plans and programs against the applicable State Implementation Plan (SIP) for attaining air quality standards. The procedures for performing this evaluation have been documented and issued by the U.S. Environmental Protection Agency (EPA) in the final rule, "Criteria and Procedures for Determining Conformity to State or Federal Implementation Plans of Transportation Plans, Programs and Projects Funded or Approved under Title 23 USC or the Federal Transit Act", hereafter termed Final Rule.

The Baltimore region is designated as a nonattainment area with regard to the 8-hour ozone National Ambient Air Quality Standard (NAAQS). The BRTB has conducted a comprehensive analysis of conformity for the 2023-2026 TIP with air quality goals as a pre-condition of its acceptance by federal funding agencies. The results of this work, as summarized below and in an accompanying report entitled Conformity Determination of the 2023-2026 Transportation Improvement Program and Maximize 2045, concluded that the

region's transportation plan and program are in conformity with air quality goals.

The conformity determination referred to above is founded upon technical analyses of the impact on areawide emissions of air pollutants associated with building, or not building, projects contained in the TIP. These air quality analyses are based upon Round 10 cooperative socio-economic forecasts, which was approved by the BRTB by Resolution #23-1 on July 15, 2022. All projects that serve as emission reduction strategies (ERS) in the TIP are identified as such by the ERS heading on the top right corner of the page. ERS-related projects are documented in the conformity determination report.

Many of the projects contained in the TIP involve non-capacity improvements bridge replacement, such as bridge rehabilitation, streetscaping, road reconstruction. road resurfacing, road rehabilitation, traffic engineering, safetv projects, and bicycle and pedestrian facilities. These improvements do not alter the functional traffic capacity of the facilities being improved and are "exempt" from the requirement to determine conformity according to the Final Rule. Therefore they were not included in the travel demand model-based technical analysis.

Projects in the TIP that are not identified as exempt in the Final Rule are identified in the conformity document as "non-exempt." They are not exempt from the requirement to determine conformity. These projects in the TIP typically involve capacity changes such as building a new roadway or adding lanes to an existing roadway. Non-exempt projects which are regionally significant were included in the travel demand model. Non-exempt, non-regionally significant projects were evaluated to determine whether they were suitable to be included in the travel demand model. Non-exempt, non-regionally significant projects which were not able to be evaluated in the travel demand model were reviewed through a manual quantitative analysis.

Upon completion of the travel demand forecasting task, the results were analyzed by the Maryland Department of Environment (MDE) to estimate the emission effects of the highway based transportation system. The results are portrayed in tons per day of NO_x and VOC for future horizon years.

Conformity determinations by the BRTB were made with input from the local jurisdictions and modal administrations. All projects were assessed by the Interagency Consultation Group (ICG) to determine conformity status for testing. Through coordination with the submitting agencies, the BRTB made a determination of conformity by testing projects in the model or performing quantitative analyses.

G. Performance Based Planning and Programming

The U.S. DOT published updated Metropolitan Planning Regulations on May 27, 2016 following the enactment of the FAST Act. These updated regulations continue and strengthen the emphasis on performance-based planning and programming. The intent of performance-based planning and programming is to aid MPOs in gauging progress relative to regionally established goals, strategies, performance measures, and performance targets.

- **Goals** are broad aspirations or guiding principles for the region (e.g. "Improve system safety")
- **Strategies** are specific approaches or policies aiding the implementation of goals (e.g. "Eliminate hazardous or substandard conditions in high-crash locations and corridors")
- **Performance Measures** are specific metrics the region can use to assess progress towards achieving a goal (e.g. "Decrease number of highway fatalities")
- **Performance targets** are specific levels to be reached within a certain time frame (e.g. "Decrease the number of highway fatalities to 121 by 2030")

Federal rulemaking requires MPOs to adopt a series of 25 performance measures and targets and to link investment priorities in the TIP and LRTP to the achievement of these performance measures and targets. The BRTB coordinated target selection with the State and public transportation providers to ensure consistency. All 25 of the federally mandated performance targets have been adopted by the BRTB.

Performance measures and targets cover several broad categories including transit asset management, transit safety, highway safety, traffic congestion, on-road mobile source emissions, pavement and bridge condition, and travel time reliability.

The following paragraphs summarize each of these performance measures and targets as well as the anticipated impact of investments in the TIP towards their achievement. The BRTB will continue to work to improve the methods utilized to analyze the linkage between TIP investments and regional progress towards performance measures and targets.

Transit Asset Management: Performance Measures and Targets

FTA's final rule on transit asset management (TAM) requires transit agencies receiving FTA funding to develop asset management plans and monitor performance for public transportation assets, including: vehicles, facilities, equipment, and other infrastructure. The BRTB adopted the four required transit asset management targets in June 2017, with an update in February 2019:

1) Percentage of revenue vehicles within an asset class that have either met or exceeded their Useful Life Benchmarks (ULBs). Table 1 summarizes these targets.

Table 1. MDOT MTA Revenue Vehicle Performance Targets

% of vehic	% of vehicles at or past their ULB						
Mode	Asset Class	2017 Target 2018 Target 2019 Targ					
Bus	bus (40-ft)	4.7%	4.7%	0.0%			
Bus	bus (60-ft)	0.0%	0.0%	0.0%			
Light Rail	light rail vehicle	0.0%	0.0%	0.0%			
Metro	heavy rail vehicle	88.9%	88.9%	88.9%			
MARC	locomotive	0.0%	0.0%	0.0%			
MARC	passenger coach	0.0%	0.0%	0.0%			
Mobility	cutaway bus	0.0%	0.0%	0.0%			
Mobility	vans	0.0%	0.0%	0.0%			
Mobility	automobile	4.4%	4.4%	4.4%			

2) Percentage of non-revenue vehicles that have either met or exceeded their ULBs. Table 2 summarizes these targets.

Table 2. MDOT MTA Non-Revenue Vehicle Performance Targets

% of vehicles at or past their ULB						
Asset Class	2018 Target	2019 Target				
Steel wheel vehicles	61.1%	61.1%	61.1%			
Other rubber tire vehicles	54.4%	54.4%	54.4%			

3) Infrastructure (rail fixed-guideway, track, signals, systems): percentage of track segments with performance restrictions. Table 3 summarizes these targets.

Table 3. MDOT MTA Guideway Performance Targets

% of guideway under performance restriction						
Mode 2017 Target 2018 Target 2019 Target						
MARC	3.5%	3.5%	3.5%			
Metro 3.5% 3.5% 3.5%						
Light Rail	5.8%	5.8%	5.8%			

4) Facilities: Percentage within an asset class rated below condition 3 on the FTA Transit Economic Requirements Model (TERM) scale. Table 4 summarizes the TERM scale and Table 5 summarizes the facilities targets.

Table 4. FTA Transit Economic Requirements Model (TERM) Scale

General	Condition A	Assessment Rating Scale
Rating	Condition	Description
5	Excellent	No visible defects, new or near new condition, may still be under warranty
4	Good	Good condition, but no longer new, may have some slightly defective or deteriorated component(s), but is overall functional
3	Adequate	Moderately deteriorated or defective components but has not exceeded useful life
2	Marginal	Defective or deteriorated component(s) in need of replacement; exceeded useful life
1	Poor	Critically damaged component(s) or in need of immediate repair; well past useful life

Table 5. MDOT MTA Facilities Performance Targets

% of facilities rated below condition 3 on the TERM scale *						
Asset Class	2017 Target	2018 Target	2019 Target			
administrative facility	21%	21%	21%			
maintenance facility	65%	65%	50%			
passenger facility	17%	17%	17%			
parking lot	58%	58%	50%			

In addition to the TAM targets for MDOT MTA listed above, there are separate performance targets for Tier II agencies. Tier II agencies include Locally Operated Transit Systems (LOTS) in the Baltimore region. MDOT MTA is a Tier 1 agency and Maryland's direct recipient of federal funds. Tier 1 providers are those transit operators with 101 or more vehicles in revenue service during peak regular service or operators of rail fixed-guideway public transportation systems. MDOT MTA is also

overseeing asset management for 22 sub-recipients (two Tier I agencies and 20 Tier II agencies). Tier II providers are those transit operators that do not operate rail fixed-guideway public transportation systems and have 100 or fewer vehicles in service during peak regular service. Table 6 summarizes Tier II targets.

Table 6. Tier II Performance Targets

% of vehicles at or past their ULB		
Asset Class	Current Performance	2019 Target
bus	40.7%	40.7%
cutaway bus	52.3%	52.3%
automobile	66.7%	66.7%
van	85.4%	85.4%
trucks and other rubber tire vehicles	50.0%	50.0%
administrative facility	40.9%	40.9%
combined administrative/maintenance facility	11.1%	11.1%
maintenance facility	21.1%	21.1%
passenger/parking	25.0%	25.0%

The 2023-2026 TIP includes sixteen projects related to the purchase, maintenance and rehabilitation of transit assets. MDOT MTA is the project sponsor for all TAM related projects except for the Anne Arundel County sponsored Parole Transportation Center. Table 7 summarizes these projects. The 2023-2026 TIP includes a total of \$1.038 billion in TAM related investments. Federal sources such as CMAQ and FTA

sections 5307, 5337, and 5339 account for \$818.3 million of this total. Matching funds account for the remaining \$220.0 million. This investment represents 24.4% of the \$4.26 billion programmed in the 2023-2026 TIP.

Table 7. 2023-2026 TIP Projects Related to Transit Asset Management

Project	TAM Target	Federal	Matching	Total TIP Funds
MARC Rolling Stock Overhauls and Replacement	Vehicles	\$32,548	\$8,135	\$40,683
Bus and Paratransit Vehicle Overhaul and Replacement	Vehicles	\$100,962	\$25,235	\$126,197
Metro and Light Rail Rolling Stock Overhauls and Replacement	Vehicles	\$190,337	\$47,582	\$237,919
Bus and Rail Preventive Maintenance	Vehicles and Infrastructure	\$156,412	\$39,100	\$195,512
MARC Improvements	Infrastructure	\$62,271	\$15,565	\$77,836
MARC Facilities	Facilities	\$55,535	\$13,882	\$69,417
Bus System Preservation and Improvement	Facilities	\$4,221	\$1,053	\$5,274
Kirk Bus Facility Replacement - Phase 1 & 2	Facilities	\$1,769	\$442	\$2,211
Agencywide System Preservation and Improvement	Facilities and Infrastructure	\$28,555	\$7,138	\$35,693
Metro and Light Rail System Preservation and Improvement	Facilities and Infrastructure	\$40,880	\$10,218	\$51,098
Parole Transportation Center (Anne Arundel County)	Tier II Facilities	\$0	\$15,487	\$15,487
Rural Transit Systems - Capital Assistance	Tier II Facilities and Vehicles	\$1,011	\$252	\$1,263
Small Urban Transit Systems - Capital Assistance	Tier II Facilities and Vehicles	\$1,556	\$389	\$1,945
Urban Transit Systems - Capital Assistance	Tier II Facilities and Vehicles	\$2,725	\$680	\$3,405
Eastern Bus Facility	Tier II Facilities and Vehicles	\$69,016	\$17,254	\$86,270
Zero Emission Infrastructure and Rolling Stock	Tier II Facilities and Vehicles	\$70,454	\$17,612	\$88,066
Funding 1	Total (in \$1,000s)	\$818,252	\$220,024	\$1,038,276

Transit Safety: Performance Measures and Targets

FTA's final rule requires transit agencies to develop four transit safety performance measures and targets. MDOT, regional LOTS and the BRTB coordinated on a methodology to develop measures to be tracked annually. The BRTB adopted the four required transit asset management targets in January 2021. The adopted performance measures include:

- 1) Fatalities: The total number of reportable fatalities and rate per total vehicle revenue miles (VRM) by mode
- 2) Injuries: The total number of reportable injuries and the rate per total VRM by mode
- 3) Safety Events: The total number of reportable events and the rate per total VRM by mode
- 4) System Reliability: The mean distance between major mechanical failures by mode

The thresholds for reportable fatalities, injuries, and safety events are defined in the National Transit Database (NTD) Safety and Security Reporting Manual. Reportable major mechanical failures are defined in the NTD Glossary as "a failure of some mechanical element of the revenue vehicle that prevents the vehicle from completing a scheduled revenue trip

or from starting the next scheduled revenue trip because actual movement is limited or because of safety concerns."

Tables 8 and 9 summarize the required transit safety performance measures and targets for MDOT MTA and the regional LOTS. Targets for these measures can be found in columns two, four, six and eight respectively. Fatalities, injuries, and safety events also include performance measures for the rate per total VRM by mode. These targets are listed in columns three, five, and seven respectively. System Reliability is shown in column eight.

Table 8. Transit Safety Performance Measures and Targets - MDOT MTA

Mode of Transit Service	Fatalities	Fatalities (per 1 million VRM)	Injuries	Injuries (per 1 million VRM)	Safety Events	Safety Events (per 1 million VRM)	System Reliability (VRM/Failures)
Local Bus	3	0.1	184	8.7	143	6.8	5,727
Light Rail	1	0.3	15	5.1	15	5.1	1,383
Metro Subway	1	0.2	37	8.1	38	8.3	2,820
Mobility	0	0.0	107	4.8	90	4.1	14,000
Commuter Bus	0	0.0	0	0.0	0	0.0	14,975

Table 9. Transit Safety Performance Measures and Targets - LOTS

Performance Measure	Fatalities	Fatalities (per 1 million VRM)	Injuries	Injuries (per 1 million VRM)	Safety Events	Safety Events (per 1 million VRM)	System Reliability (VRM/Failures)
Annapolis Transit							
Demand Response (Paratransit)	0	0	0	0	0	0	NA
Fixed Route	0	0	0	0	0.6	0.1	NA
Baltimore County							39,614 miles
Demand Response (Paratransit)	0	0	0	0	0	0	between failures
Carroll Transit							
Demand Response	0	0	1	0.15	15	2.30	>265,000
Fixed Route	0	0	1	0.53	5	2.66	>82,000
Queen Anne's County							
Demand Response	0	0	0	0	0	0	95%
Fixed Route	0	0	0	0	0	0	95%
Anne Arundel OOT							
Demand Response	0	0	2	0	2	0	25,000
Fixed Route	0	0	1	0	1	0	75,000
Harford Link							
Demand Response		0		0.25		<5	98%
Fixed Route		0		1		<10	98%
Deviated Fixed Route		0		0.5		0	98%
Charm City Circulator							5,000 miles
Charm City Circulator Fixed Route	0	0	0	0	1 or fores	1.0	between
Fixed Roule	0	0	0	0	4 or fewer	1.0	breakdowns
RTA (Howard)							Miles bw failures
Fixed Route	0	0	20	1.5	20	1.5	6,000
Demand Response (Paratransit)	0	0	3	0.25	5	0.40	6,000
Demand Taxi	0	0	0	0	0	0	0

The 2023-2026 TIP includes ten projects related to the transit safety performance measures and targets. MDOT MTA is the project sponsor for all of these projects aside from the East-West Bus Corridor (Baltimore City) and State Safety Oversight

(MDOT Office of the Secretary). Table 10 summarizes these projects. The 2023-2026 TIP includes a total of \$698.76 million in transit safety related investments. Federal sources account for \$558.7 million of this total. Matching funds account for the

remaining \$140.1 million. This investment represents 17.3% of the \$4.26 billion programmed in the 2023-2026 TIP.

Table 10. 2023-2026 TIP Projects Related to Transit Safety

Project	Federal	Matching	Total TIP Funds
RAISE Transit Priority Project (Formerly East-West Bus Corridor)	\$22,000	\$28,000	\$50,000
MARC Improvements	\$62,271	\$15,565	\$77,836
MARC Rolling Stock Overhauls and Replacement	\$32,548	\$8,135	\$40,683
Bus and Paratransit Vehicle Overhaul and Replacement	\$100,962	\$25,235	\$126,197
Bus and Rail Preventive Maintenance	\$156,412	\$39,100	\$195,512
Metro and Light Rail Rolling Stock Overhauls and Replacement	\$190,337	\$47,582	\$237,919
Rural Transit Systems - Capital Assistance	\$1,011	\$252	\$1,263
Small Urban Transit Systems - Capital Assistance	\$1,556	\$389	\$1,945
Urban Transit Systems - Capital Assistance	\$2,725	\$680	\$3,405
State Safety Oversight (MDOT TSO)	\$1,600	\$800	\$2,400
Funding Total (in \$1,000s)	\$571,422	\$165,738	\$737,160

Highway Safety: Performance Measures and Targets

The FHWA's final rule established five performance measures for state DOTs and MPOs to use to carry out the Highway Safety Improvement Program (HSIP). MDOT and the BRTB coordinated on a methodology using crash data to develop regional targets. The source for all fatality data is the most recently available NHTSA Fatality Analysis Reporting System (FARS) data. Serious injury data were obtained through the state's crash data system. Compliant with the final rule, the methodology uses 5-year rolling averages for each of the measures.

Table 11 summarizes the five required highway safety performance measures and targets. The table reflects targets adopted by the BRTB in January 2022. The rightmost column in Table 11 shows 2040 VZ/ZD goals. This refers to the state's and the region's continued commitment to the concept of "Vision Zero/Zero Deaths." While MDOT and the BRTB have adopted short-term yearly highway safety targets in accordance with regulatory guidance and advice from the FHWA, both organizations nonetheless maintain their long-term commitment to achieving zero deaths on the state's and the region's highways. Consistent with the state's Highway Safety

Improvement Plan, the 2030 TZD targets are half the 2008 baseline targets.

Table 11. Highway Safety Performance Measures and Targets

Measures related		ng und	ler the	Highway	Safety
Improvement Progr	am (HSIP)				
Measure	2005- 2009 Baseline	2019 Actual	2020 Actual	2018- 2022 Target	2040 VZ/ZD Goal
Number of fatalities	244	208	248	208	194
Number of serious injuries	2,094	1,509	1,409	1,166	882
Fatality rate per 100 million VMT	0.94	0.75	1.06	0.75	0.67
Serious injury rate per 100 million VMT	8.06	5.42	6.04	4.23	3.04
Number of non- motorized (ped/bike) fatalities and serious injuries	290	342	331	333	272

Table 12 summarizes the three MDOT State Highway Administration (MDOT SHA) projects programming HSIP funds. HSIP funds are programmed in three MDOT SHA areawide projects focusing on environmental improvements, resurfacing and rehabilitation, and safety and spot improvements. Areawide projects group together many smaller projects throughout the region that do not affect air quality, otherwise known as exempt projects. The complete project list is not available from MDOT SHA, but Appendix D lists known projects that MDOT SHA will

pursue as a part of these areawide projects in FY 2023. The 2023-20256 TIP includes \$77.52 million in federal HSIP funds along with \$19.38 million in matching funds for a total of \$96.9 million. This investment represents 2.3% of the \$4.25 billion programmed in the 2023-2026 TIP.

Table 12. 2023-2026 TIP Projects Programming HSIP Funds

Agency	Project	HSIP Federal	HSIP Matching	Total TIP Funds
MDOT SHA	Areawide Environmental Projects	\$2,320	\$580	\$2,900
MDOT SHA	Areawide Resurfacing And Rehabilitation	\$17,280	\$4,320	\$21,600
MDOT SHA	Areawide Safety And Spot Improvements	\$57,920	\$14,480	\$72,400
Fu	inding Total (in \$1,000s)	\$77,520	\$19,380	\$96,900

While the FHWA-required highway safety performance measures and targets are focused specifically on implementation of the HSIP, the 2023-2026 TIP includes many other projects identified by project sponsors as supporting the BRTB's highway safety goals. Examples include the provision of bicycle and pedestrian facilities along roadways as well as other cost effective safety countermeasures (e.g. rumble strips, signal phasing, etc.). These projects program a variety of funds including other federal sources, state funds, and local funds. Appendix B includes a complete table relating 2023-2026 TIP projects to LRTP goals and performance measures.

In addition to TIP investments, the BRTB has lead or participated in the development and completion of several major projects related to safety throughout the Baltimore region in recent years. Most notably among these are the development and implementation of local Strategic Highway Safety Plans (SHSP), the adoption of Complete Streets policies, and the staffing of pedestrian/bicycle coordinators in local Departments of Transportation or Public Works.

In addition, the BRTB is updating a Congestion Management Process, encouraging traffic incident management training for all first responders through the Traffic Incident Management for the Baltimore Region (TIMBR) committee, and promoting use of the MDOT SHA Transportation Systems Management and Operations (TSMO) Strategic Deployment Plan to ensure that safety is considered for all roadway projects. BMC is also supporting non-motorist safety projects including the Look Alive regional pedestrian and bicycle safety campaign and the promotion of Bike to Work Week which helps to raise awareness of the rules of the road for drivers, pedestrians, and cyclists, and also highlights the need for continued expansion of safe sidewalks, bike lanes and safe crossings.

Traffic Congestion and Emissions: Performance Measures and **Targets**

The Baltimore region is classified as a nonattainment area for the 8-hour ozone standard. As such, the region must work to ensure it maintains conformity with the state's air quality plan. The Congestion Mitigation and Air Quality Improvement (CMAQ) program provides funding for transportation programs and projects that reduce air pollution and mitigate congestion in the transportation system in nonattainment areas.

The FHWA's final rule established three performance measures for state DOTs and MPOs to use to report on traffic congestion to carry out the CMAQ program. This final rule requires state DOTs and MPOs to coordinate and report on a single unified set of performance targets for each of the measures for the urbanized area. These measures are:

1) Annual hours of peak-hour excessive delay (PHED): This measure presents the annual hours of PHED that occur within an urbanized area on the National Highway System (NHS). The threshold for excessive delay is either 20 miles per hour or 60% of the posted speed limit travel time, whichever is greater, and is measured in 15-minute intervals. Peak travel hours are

defined as 6-10 a.m. local time on weekday mornings and either 3-7 p.m. or 4-8 p.m. local time on weekday afternoons.

- 2) Percentage of non-single-occupancy vehicle (SOV) travel: This measure is the percentage of non-SOV vehicles traveling within an urbanized area, calculated using American Community Survey (ACS) commuting (journey to work) data from the U.S. Census Bureau.
- 3) On-road mobile source emission reductions: This measure tracks the total emission reductions attributed to projects funded through the CMAQ program. Total emissions reductions are calculated by summing 2- and 4-year totals of emissions reductions of an applicable criteria pollutant and precursor, in kilograms per day, for all projects funded with CMAQ funds. The applicable pollutants for 8-hour ozone are Volatile Organic Compounds (VOCs) and nitrogen oxides (NOx).

Table 13 summarizes the current traffic congestion and emissions performance measures and targets for the first performance period. The BRTB adopted initial traffic congestion targets in May 2018 and the emissions target in June 2018, with an update approved in October 2020. BRTB is in coordination with MDOT to develop targets for the second performance period which are expected in October 2022.

Table 13. Traffic Congestion and Emissions Performance Targets

Measures related to funding under the Congestion Mitigation and Air Quality Improvement (CMAQ) Program						
Measure	Baseline (Year)	2-year Targets (2018-2019)	4-Year Targets (2018-2021)			
Annual per capita hours of peak-hour excessive delay (PHED)	20.2 hours (2017)	<21.8 hours	<22.6 hours			
Percentage of non-SOV travel	25.1% (2016)	24.8%	24.8%			
Reduction of VOC (kg/day)	12.825 (2014-2017)	6.74	8.13			
Reduction of NOx (kg/day)	139.478 (2014-2017)	88.91	124.00			

Table 14 summarizes the TIP projects programming CMAQ funds. The 2023-2026 TIP includes \$308.5 million in federal CMAQ funds along with \$76.6 million in matching funds for a total of \$385.2 million. This investment represents 9.1% of the \$4.25 billion programmed in the 2023-2026 TIP.

MDOT MTA accounts for nearly 94.5% of CMAQ funds programmed in the TIP, with MDOT SHA accounting for the remainder. MDOT MTA sponsored projects include two projects focused on the overhaul and replacement of bus, metro, and light rail vehicles as well as funding for ridesharing in the Baltimore region. MDOT SHA sponsored projects include two areawide projects focused on congestion management and

safety and spot improvements. As mentioned previously, Appendix D lists known projects that MDOT SHA will pursue as a part of these areawide projects in FY 2023.

Table 14. 2023-2026 TIP Projects Programming CMAQ Funds

Agency	Project	CMAQ Federal	CMAQ Matching	Total TIP Funds
MDOT MTA	Bus and Paratransit Vehicle Overhaul and Replacement	\$100,962	\$25,235	\$126,197
MDOT MTA	Metro and Light Rail Rolling Stock Overhauls and Replacement	\$190,337	\$47,582	\$237,919
MDOT MTA	Ridesharing - Baltimore Region	\$2,004	\$0	\$2,004
MDOT SHA	Areawide Congestion Management	\$5,760	\$1,440	\$7,200
MDOT SHA	Areawide Safety And Spot Improvements	\$9,480	\$2,370	\$11,850
Fur	nding Total (in \$1,000s)	\$308,543	\$76,627	\$385,170

Pavement and Bridge Condition: Performance Measures and Targets

The FHWA's final rule established six performance measures for state DOTs and MPOs to use to assess the performance of the NHS under the National Highway Performance Program (NHPP). These include four measures of pavement condition and two measures of bridge condition.

Pavement condition is based on a calculation using measures of international roughness index (IRI), cracking, and rutting or faulting. Bridge condition is based on National Bridge Inventory (NBI) condition ratings for the bridge deck, superstructure, substructure, and culvert. Pavement sections and bridges are assigned a rating of good, fair, or poor based on the worst score among the rated elements. For example, if the bridge deck is rated poor while the other elements are rated fair, the bridge condition will be rated poor.

The pavement and bridge condition targets adopted by the BRTB are based on projecting current conditions out to the target years, considering planned and programmed maintenance. However, the targets do not necessarily represent what the BRTB would like to accomplish with respect to pavement and bridge conditions. The results of this target setting may be considered as a factor in redirecting funds if deemed appropriate.

Table 15 summarizes the six required performance measures and targets for pavement and bridge condition. The BRTB adopted these measures and targets in October 2018.

Table 15. Pavement and Bridge Condition Performance Measures and Targets

2-Year 4-Year Targets Baseline Targets Measure (2018-(2018-2021) 2019) % of NHS interstate pavement in good condition 63.8% 60.0% 60.0% (2016 baseline) % of NHS interstate pavement in poor condition 0.4% 2.0% 2.0% (2016 baseline) % of NHS non-interstate pavement in good condition 29.7% 30.0% 30.0% (2016 baseline) % of NHS non-interstate 8.6% pavement in poor condition 7.0% 8.0% (2016 baseline) % of NHS bridges by deck area in good condition (2017 29.7% 20.0% 20.0% baseline) % of NHS bridges by deck area in poor condition (2017 5.0% 3.0% 5.0% baseline)

Table 16 summarizes funds programmed in the 2023-2026 TIP for projects related to pavement condition. Projects are categorized as interstate or non-interstate NHS for consistency with the required performance measures and targets. Project scopes vary and include many elements that do not affect pavement condition. As a result, only a small portion of the funds listed may be utilized to improve pavement condition. The year

of operation for each project is listed in parenthesis after the project name.

In addition to the projects listed in Table 16, MDOT SHA's areawide projects for resurfacing and rehabilitation, safety and spot improvements, and urban reconstruction include funds applicable to pavement condition, though not all of the funds will contribute to improved pavement condition and those that do may not be used on the NHS. Known projects that will be pursued under these areawide projects in FY 2023 are listed in Appendix D. These areawide TIP projects program \$471.2 million in federal funds along with \$108.8 million in matching funds for a total of \$589 million. \$229 million of the funds in these projects are programmed under the National Highway Performance Program, which is used on NHS facilities.

Table 16. 2023-2026 TIP Projects Related to Pavement Condition

Agency	Project Name (Year of Operation)	Federal	Matching	Total TIP Funds
	tate Projects			
MDOT SHA	I-695: I-70 to MD 43 (2024)	\$141,144	\$172	\$141,316
MDOT SHA	I-695: US 40 to MD 144 (2021)	\$0	\$15,426	\$15,426
	NHS Interstate Subtotal (In \$1,000s)	\$141,144	\$15,598	\$156,742
Agency	Project Name (Year of Operation)	Federal	Matching	Total TIP Funds
Non-Interst	tate NHS Projects			
Baltimore City	Belair Road Complete Streets (2026)	\$6,640	\$1,660	\$8,300
Baltimore City	25th Street Rehabilitation from Greenmount Avenue to Kirk Avenue	\$8,000	\$2,000	\$10,000
Baltimore City	Freemont Avenue Rehabilitation from Lafayette Avenue to Presstman Street	\$5,600	\$1,400	\$7,000
Baltimore City	Madison Street Rehabilitation from North Milton Avenue to Edison Highway (2025)	\$6,800	\$1,700	\$8,500
Baltimore City	Park Heights Avenue from West Rogers Avenue to Strathmore Avenue (2027)	\$11,560	\$2,890	\$14,450
Baltimore City	Patapsco Ave. from Magnolia Ave. to Patapsco River Bridge (2026)	\$11,960	\$2,990	\$14,950
Baltimore City	Pennington Ave. Rehabilitation from Birch St. to East Ordnance Rd (2026)	\$9,400	\$1,600	\$8,000
Baltimore City	Russell Street Pavement Rehabilitation from Russell Street Viaduct to City Line	\$4,320	\$1,080	\$5,400
MDOT SHA	MD 24: South of Stirrup Run Culvert to Deer Creek Bridge, Section G	\$429	\$0	\$429
MDOT SHA	MD 32: Linden Church Road to I-70, Capacity & Safety Improvements (2022)	\$1,684	\$837	\$2,521
	-Interstate NHS Subtotal (In \$1,000s)	\$66,393	13,157	\$79,550
Interst	tate and Non-Interstate NHS Funding Total (In \$1,000s)	\$207,537	\$28,755	\$236,292

Table 17 summarizes the funds programmed in the 2023-2026 TIP for bridge projects on the NHS. The programmed funds listed are for various project phases including engineering, right-of-way, and construction. The year of operation for each project is listed in parenthesis after the project name. The 2023-2026 TIP includes a total of \$281.35 million in federal funds for these projects along with \$26.16 million in matching funds for a total of \$307.51 million. The reconstruction of the interchange at I-695 and I-70 accounts for 58.6% of this total.

Table 17. 2023-2026 TIP Bridge Projects on the NHS

Agency	Project Name (Year of Operation)	Federal	Matching	Total TIP Funds
Baltimore City	Hanover Street over CSX (2027)	\$735	\$185	\$920
Baltimore City	Harford Road Bridge over CSX (2024)	\$9,000	\$3,500	\$12,500
Baltimore City	I-83 Concrete Deck Mill and Resurface (2026)	\$10,720	\$2,680	\$13,400
Baltimore City	Monroe Street Ramp over CSX and Russell Street over CSX (2031)	\$23,520	\$5,880	\$29,400
Baltimore City	Moravia Road Ramp Bridge over Pulaski Highway (2029)	\$960	\$240	\$1,200
Baltimore City	Perring Parkway Ramp over Herring Run (2025)	\$8,000	\$2,000	\$10,000
MDOT SHA	MD 173: Bridge Replacement over Rock Creek (TBD)	\$263	\$87	\$350
MDOT SHA	I-695: Reconstruction of Interchange at I-70 (2027)	\$171,550	\$8,647	\$180,197
MDOT SHA	I-83: Bridge Replacement over Padonia Road (2022)	\$141	\$0	\$141
MDOT SHA	US 1: Bridge Replacement over CSX (2022)	\$2,509	\$40	\$2,549
MDOT SHA	US 40: Bridge Replacements over Little & Big Gunpowder Falls (2023)	\$154	\$0	\$154
MDOT SHA	I-695: Bridge Replacement on Putty Hill Avenue	\$8,891	\$555	\$9,446
MDOT SHA	US 1: Bridge Replacements at Tollgate Road and Winters Run (2026)	\$13,811	\$850	\$14,661
MDOT SHA	I-95/I-695 Interchange Bridge Deck Replacement (2024)	\$31,100	\$1,499	\$32,599
	\$26,163	\$307,517		

In addition to the projects listed in Table 17, the TIP also includes a number of additional investments in bridges including:

• <u>I-95 Express Toll Lanes Northbound Extension</u>: This Maryland Transportation Authority project will add two express toll lanes on I-95 northbound from north of MD 43 to north of MD 24. The

project includes the reconstruction of five overpasses over I-95 and the widening of several bridges along I-95 northbound. The project is anticipated to be complete in 2027.

- Areawide Bridge Replacement and Rehabilitation: This MDOT SHA TIP project programs funds for major upgrades and maintenance of structures on state highways. The project programs \$195.3 million in federal funds along with \$4.8 million in matching funds for a total of \$244.1 million. These funds include both NHS and non-NHS structures. \$139.4 million of the funds in this project are programmed under the National Highway Performance Program, which is used on NHS facilities.
- Local and state bridge projects not on the NHS: The TIP also includes 46 additional local and state sponsored non-NHS bridge rehabilitation and replacement projects. The 2023-2026 TIP includes \$145.8 million in federal funds for these projects along with \$38.2 million in matching funds for a total of \$184.0 million.

Travel Time Reliability: Performance Measures and Targets

The FHWA's final rule established three performance measures for state DOTs and MPOs to use to assess the performance of the NHS under the National Highway Performance Program (NHPP). These include two measures related to Level of Travel

Time Reliability (LOTTR) as well as a Truck Travel Time Reliability (TTTR) Index. The specific performance measures are:

- 1) Percentage of person-miles traveled on the Interstate System that are reliable
- 2) Percentage of person-miles traveled on the non-interstate NHS that are reliable
- 3) Ratio of Interstate System mileage indicating reliable truck travel times

Level of Travel Time Reliability (LOTTR) is defined as the ratio of travel times in the 80th percentile to a "normal" travel time (50th percentile), using data from FHWA's National Performance Management Research Data Set (NPMRDS) or equivalent. Data are collected in 15-minute segments during all time periods between 6 a.m. and 8 p.m. local time. The measures are the percent of person-miles traveled on the relevant portion of the NHS that are reliable. Segments are considered reliable if the 80th percentile travel time divided by the 50th percentile travel time is less than 1.5. Person-miles take into account the users of the NHS, including bus, auto, and truck occupancy levels.

The TTTR index is a measure comparing the time it takes trucks to travel segments of the NHS in congested conditions (as shown by the 95th percentile time) relative to the time it takes to make a trip in "normal" conditions (as shown by the 50th percentile time). For example, say the 95th percentile truck travel time is 56 minutes for a segment of the NHS that normally takes 30 minutes. This translates into a ratio of 56 minutes / 30 minutes, or 1.87.

Table 18 summarizes the travel time reliability performance measures and targets. The BRTB adopted these targets in October 2018.

Table 18. Travel Time Reliability Performance Measures and Targets

Measures related to travel time reliability				
Measure	2017 Baseline	2-year Targets (2018-2019)	4-Year Targets (2018-2021)	
LOTTR (Interstate) measure: Percentage of person-miles traveled on the Interstate System that are reliable	71.5%	72.1%	72.1%	
LOTTR (non-Interstate) measure: Percentage of person-miles traveled on the non-Interstate NHS that are reliable	82.0%	not applicable *	81.7%	
TTTR Index: Ratio of Interstate System mileage indicating reliable truck travel times	1.87	1.87	1.88	

^{*} For the first performance period only, FHWA does not require state DOTs and MPOs to set a 2-year target for the LOTTR non-interstate measure

There are no federal funding sources tied directly to travel time reliability on Interstate and non-Interstate NHS facilities. However, a number of projects in the TIP have the potential to improve travel time reliability. Example projects include:

Baltimore City's Traffic Signals and Intelligent Transportation
 System project (TIP ID 12-1218-07)

- MDOT SHA's implementation of hard shoulder running on I-695 during peak travel periods between I-70 and MD 43 (TIP ID 63-1802-41)
- MDOT SHA's Areawide Congestion Management project (TIP ID 60-9504-04)
- MDTA's I-95 Southbound Part-Time Shoulder Usage project (TIP ID 25-2101-41)
- MDTA's I-95 Express Toll Lanes Northbound Extension (TIP ID 25-1801-41)

In addition to investments in the TIP, BMC staff are working on the development of an analysis tool for congestion in the Baltimore region. This tool overlays project data from the TIP and *Maximize2045*, the Baltimore region's top 25 bottlenecks, traffic speed data, and a travel time index. This tool will be useful in analyzing the effectiveness of transportation investments in mitigating congestion in the Baltimore region.⁵

 $available\ here: \underline{https://www.baltometro.org/transportation/planning-areas/congestion-management-process}$

⁵ More information on the BRTB Congestion Management Process, including the Congestion Management Process Analysis Tool, is

Future Performance Monitoring

In cooperation with MDOT and its modal agencies, as well as its other state agency partners, the BRTB will continue to monitor how investments in the TIP are influencing the performance of the region's transportation systems. This includes improving the methods utilized to analyze the anticipated effect of TIP investments towards achieving the performance targets discussed in this section. In addition, the BRTB will use the established targets to help in identifying strategies and in making investment decisions about programs and projects.

For more information on performance measures and targets, please see the System Performance Report in Chapter 5 of Maximize 2045.6

 $\frac{https://www.baltometro.org/transportation/plans/long-range-transportation-plan/maximize 2045}{}$

[.]

⁶ More information on *Maximize2045*, including the system performance report, is available here:

III. PROGRAM DEVELOPMENT

A. Integration with Federal, State and Local Programs

The projects contained in the 2023-2026 TIP flow from *Maximize2045* with detailed information extracted from the capital programs of state and local agencies responsible for implementing transportation projects in the region. Project information was provided by these agencies from the 2023-2026 portions of their respective multi-year improvement programs.⁷ For a surface transportation project to be eligible for inclusion in the State TIP (STIP), and thus to receive federal aid, it must first be listed in the TIP.

Because the TIP must reflect regional priorities and be consistent with recommendations contained in the LRTP, it is important that a "regional voice" be expressed in the preparation of individual agencies' capital programs. Meetings that take place as part of the effort to produce a short-range element begin to accomplish this. The meetings foster a more fully coordinated project selection process for the TIP, providing for sound technical analysis early in the programming

process, full discussion among local and state agencies and avoidance of unrealistic over-programming.

⁷ A list of contributing agencies can be found in Appendix A.

B. Federal Fund Sources for Surface Transportation Projects

Federal regulations require that certain highway and transit projects inside or serving the urbanized area be included in the TIP to gain federal approval. Projects proposed to be funded through the following programs in the current or following fiscal years must be included in the TIP:

- 1702 High Priority Projects
- Congestion Mitigation and Air Quality Improvement Program (CMAQ)
- FTA Capital and Operating Sections 5307, 5307 flexed from STBG, 5310, 5311, 5329, 5337, and 5339, 5339C
- Better Utilizing Investments to Leverage Development (BUILD) grants
- Highway Safety Improvement Program
- Infrastructure for Rebuilding America (INFRA) grants
- National Highway Freight Program
- National Highway Performance Program
- Rebuilding American Infrastructure with Sustainability and Equity (RAISE)
- Surface Transportation Block Grant Program
- Transportation Alternatives Program

The BRTB endorsement of the TIP is a DOT requirement and is an opportunity for the BRTB to support or oppose proposed projects in the above program categories.⁸ Inclusion of these projects in the TIP indicates endorsement by the BRTB for federal funding of the proposed project phase(s).

⁸ Endorsement of projects for planning or engineering does not imply any commitment of funds for later phases (right-of-way acquisition, construction).

IV. EXPLANATION OF TERMS AND SYMBOLS

The TIP covers a four year period. It includes projects for which federal funds are expected to be requested in Fiscal Years 2023, 2024, 2025, and 2026. The full project listing is contained in Chapter VI. A project index is included at the end of the document.

Projects in Chapter VI are listed first by sponsoring agency – The City of Annapolis, Baltimore City and the six counties in alphabetical order, the MDOT Office of the Secretary, and the MDOT modal administrations, included as the Maryland Transportation Authority (MDTA), the Maryland Port Administration (MPA), Maryland Transit Administration (MTA) MTA – Transit, MTA – Commuter Rail, and the State Highway Administration (MDOT SHA). Projects implemented by MDOT SHA are broken down further by county in alphabetical order. While a portion of Queen Anne's County is now a part of the Baltimore urbanized area, there are no local projects for Queen Anne's County in the 2023-2026 TIP.

Within these groups, projects are listed by category in the following order: commuter rail capacity, commuter rail preservation, enhancement program, environmental/safety, emission reduction strategy, highway capacity, highway

preservation, transit capacity, transit preservation, ports and miscellaneous.

The project numbers (TIP ID) printed below each project name show the project's location and type according to the following codes: **AB-CCC-DD**, where:

- **A** Implementing Agency
 - 0 Other State Agencies
 - 1 Local Project
 - 2 Maryland Transportation Authority
 - 3 Maryland Port Administration
 - 4 Maryland Transit Administration (Transit)
 - 5 Maryland Aviation Administration
 - 6 State Highway Administration
 - 7 Maryland Transit Administration (Commuter Rail)
 - 8 Baltimore Metropolitan Council
 - 9 Office of the Secretary
- **B** Location / Jurisdiction selected
 - 0 Regional
 - 1 Anne Arundel County
 - 2 Baltimore City
 - 3 Baltimore County
 - 4 Carroll County
 - 5 Harford County
 - 6 Howard County
 - 7 Queen Anne's County
 - 8 City of Annapolis

CCCC The first two digits display the fiscal year the project first appeared in the TIP; the last two digits are a unique count of the number of projects for that agency, jurisdiction, and fiscal year.

DD Project Type by Category:

EMISSION REDUCTION STRATEGY (ERS)

- 01 Ridesharing
- 02 Park-and-ride lots
- 03 Bicycle/pedestrian facilities
- 04 Traffic engineering
- 05 Fleet improvement
- 06 System expansion
- 07 ITS
- 09 Other (ERS)

HIGHWAY PRESERVATION

- 11 Road resurfacing/rehabilitation
- 12 Road reconstruction
- 13 Bridge repair/deck replacement
- 14 Bridge inspections
- 19 Other

ENHANCEMENT PROGRAM

- 21 Archaeology
- 22 Acquisition/preservation of easements or sites
- 23 Rehabilitation/operation of historic transportation structures/facilities
- 24 Landscaping
- 25 Bicycle/pedestrian facility
- 29 Other

ENVIRONMENTAL/SAFETY

- 31 Noise barriers
- 32 Lighting, signs
- 33 Wetland mitigation
- 34 Scenic beautification, reforestation
- 38 Environmental other
- 39 Safety other

HIGHWAY CAPACITY

- 41 Roadway widening
- 42 New or extended roadways
- 43 Bridge widening
- 44 New bridge/elimination of at-grade crossing
- 45 Interchange ramp added or widened
- 46 New interchange

COMMUTER RAIL CAPACITY

57 - Commuter rail capacity expansion

COMMUTER RAIL PRESERVATION

- 51 Operating assistance
- 52 Operations support equipment
- 53 Fleet improvement
- 54 Preservation and improvements
- 55 Rehabilitation of facilities
- 56 New rail facilities
- 59 Other

TRANSIT CAPACITY

67 - Transit capacity expansion

TRANSIT PRESERVATION

- 61 Operating assistance
- 62 Operations support equipment
- 63 Fleet improvement
- 64 Preservation and improvements
- 65 Rehabilitation
- 66 New bus facilities
- 69 Other

AIRPORTS

- 71 Facility maintenance
- 72 Facility rehabilitation
- 73 Facility expansion
- 79 Other

PORTS

- 81 Facility maintenance
- 82 Facility rehabilitation
- 83 Facility expansion
- 89 Other

MISCELLANEOUS

99 - Miscellaneous

Conformity Status reflects one of two classifications: Exempt (for projects which are exempt from the requirement to determine conformity) or Not Exempt (for capacity type projects evaluated using the travel demand model or evaluated off-model) in accordance with meeting the Clean Air Act Amendments. Wherever possible, local Capital Improvement

Program (CIP) or state Consolidated Transportation Program (CTP) page numbers are provided to assist in finding projects in their respective capital improvement or development programs.

Year of Operation indicates the calendar year the facility or service will be open to traffic or for public use. For road and bridge projects, the **Functional Class** of the existing facility as specified by the FHWA functional classification system is given. Functional classes are:

- Interstate
- Freeway
- · Principal arterial
- Minor arterial
- Collectors, major or minor
- Local

The **Physical Data** line, which pertains to road and bridge projects, indicates the project length in **Miles** and the present/future number of **Lanes**. The **Estimated Total Cost** lists the entire cost of the project. This is useful as projects in the TIP are often long-term phased projects that began before or extend beyond the four fiscal years covered by the TIP.

Also included for road projects is an indication if the project is part of the **National Highway System**. The National Highway System Designation (NHS) was signed into law on November 28, 1995. The NHS designates key road segments that provide improved access to work and markets; to ports, airports, and rail stations; to our national parks; and to bordering countries. Principal contributions of the NHS are to facilitate sustainable economic growth by enhancing intermodal and highway system connections, improving productivity and efficiency of commercial vehicle operations, facilitating the movement of agricultural produce, advancing safety, alleviating congestion, national defense, and supporting improving system performance. Nationally, the total mileage is about 164,000 miles and includes the Interstate Highway System, as well as other roads important to the nation's economy, defense and mobility.

As called for in the Moving Ahead for Progress in the 21st Century Act (MAP-21), Section 1104 expanded the NHS to include urban and rural principal arterials that were not included in the NHS before October 1, 2012.

The project **Description** and **Justification** provide a detailed project scope and reason(s) that the project deserves funding

over others. The **Connection to Long-Range Transportation Planning Goals** connects TIP projects to the long-range plan goals and strategies that the project helps the region to achieve.

Funding Source indicates the source of federal aid. Project funding source(s) are designated in the funding table on the second page of the project summary. Funding sources are abbreviated as follows:

Federal Highway Administration Funds:

•	1702	Section 1702 High Priority Project
•	BUILD	Better Utilizing Investment to Leverage
		Development Grants
•	CMAQ	Congestion Mitigation and Air Quality
•	HSIP	Highway Safety Improvement Program
•	INFRA	Infrastructure for Rebuilding America Grants
•	NHPP	National Highway Performance Program
		(National Highway System, Interstate
		Maintenance, Bridge (on-system))
•	STBG	Surface Transportation Block Grant Program
•	TAC	Transportation Alternatives (including Safe
		Routes to School)
•	FRA	Federal Railroad Administration

Federal Transit Administration Funds:

 5307C Section 5307 Urbanized Area Formula Program (Funding for capital projects)

•	5307F	Section 5307 Flex (STBG funds flexed to
		Section 5307)
•	5307O	Section 5307 Urbanized Area Formula Program
		(Funding for operating projects)
•	5310	Section 5310 Enhanced Mobility of Seniors and
		Individuals with Disabilities Program
•	53110	Section 5311 Non-urbanized Area Formula
		Program (funding for operating assistance in
		non-urbanized areas)
•	5329	Section 5329 (State Safety Oversight)
•	5337	Section 5337 (State of Good Repair Formula
		Program)
•	5339F	Section 5339 (Bus and Bus Facilities Formula
		Program)
•	CMAQ	Congestion Mitigation and Air Quality (flexed to
		transit becomes 5307)

Project costs in the funding tables represent anticipated funding requests during a particular year by project phase. **All figures are in thousands of dollars.** The abbreviations in the **Phase** column stand for the following:

- PL Planning: Initial phase of project development where the need and feasibility of a project is documented and scoping is broad and involves the public.
- ENG Engineering: Engineering projects include preliminary and final design. Engineering funds involving detailed environmental studies and engineering to obtain NEPA are under preliminary design. Design activities

- following preliminary design involve the preparation of final construction plans and are under final design.
- ROW Right-of-Way: Funding to provide the necessary land for the project, or to protect corridors for future projects.
- CON Construction: Funding to build the designed facility.
- OTH Other⁹: This funding may include permits, inspections, utility costs, and other non-infrastructure costs or in the case of transit, the purchase of capital equipment.

The **Matching Funds** column indicates the state and/or local funds programmed to match the federal funding requested for that fiscal year. In all but a few cases, matching funds are provided by the agency or jurisdiction under which the project is listed.

_

⁹ The 2023-2026 TIP includes \$226.5 million for the Other phase including:

MDOT MTA projects including bus and rail preventive maintenance, section 5310 grants, ridesharing, funding for LOTS agencies, and state safety oversight of light rail and metro (\$180.3 million or 80% of total)

MDOT SHA Areawide Congestion Management funds not involving construction such as CHART vehicle purchases (\$34.0 million or 15.1% of total)

[•] Permits, inspection fees, and local bridge inspection programs (\$11.3 million or 5.0% of total)

[•] Non-infrastructure funds for project delivery services and research (\$.9 million or 0.4% of total)

V. THE FINANCIAL PLAN

The Metropolitan Planning Regulation (23 CFR 450) requires that the Transportation Improvement Program (TIP) be financially constrained, meaning that the amount of funding programmed must not exceed the amount of funding estimated to be reasonably available. In developing the TIP, the BRTB has taken into consideration the transportation funding revenues expected to be available during the four years of the TIP (FY 2023 through FY 2026).

Further, the 2023-2026 TIP is financially constrained by program and by year. The framework of both *Maximize2045*, the regional long-range transportation plan (LRTP), and the 2023-2026 TIP meet this requirement. This section of the TIP includes the documentation of reasonably available finances that demonstrates how this TIP, once approved, can be implemented. In developing the TIP, the MPO members, MDOT, and state (MDOT MTA) and local transit operator(s) have cooperatively developed estimates of funds that are reasonably expected to be available to support TIP implementation. The revenue and cost estimates for the TIP

reflect year of expenditure dollars, based on reasonable financial principles and information as described here.

The Maryland Department of Transportation (MDOT)'s 2022 -2027 Consolidated Transportation Program (CTP) provides investment in the transportation system for all modes of transportation across the State. The CTP development process is instrumental to the development of the TIP. The transportation priorities guiding the CTP originate from the local jurisdictions that share their transportation priorities with the Transportation Secretary and at the Secretary's Annual Capital Program Tour each fall. The Tour process is stipulated by State law and requires the Transportation Secretary to visit with and present the draft CTP to elected officials from each county and the City of Baltimore. Meetings are held with local jurisdiction staff before the Tour meeting. These meetings give local staff an opportunity to coordinate priorities and to hear firsthand from MDOT staff the current status of the CTP and the revenue and investments that have changed since the previous year.

The draft CTP becomes the basis for development of the metropolitan TIP. The state and federal financial forecast that supports the TIP is based on a six-year Financial Plan

developed by MDOT that is updated semi-annually. The forecasted revenues and expenditures use the latest available economic estimates.

The TIP is based on conservative assumptions formulated from historical trends for projected funding. The TIP serves several purposes. It is the documentation of the intent to implement specific facilities and projects from the LRTP. It provides a medium for local elected officials, agency staffs, and interested members of the public to review and comment on the priorities assigned to the selected projects. The TIP also establishes eligibility for federal funding for those projects selected for implementation during the first program year, known as the Annual Element of the program.

Sections V.A through V.D discuss state and federal revenue sources and projections as well as general uses for those funds. Section V.E fulfills the FTA requirement to assess the financial capacity of applicants for certain FTA fund sources. Section V.F summarizes TIP funding in FY 2023 and for FY 2023-2026. It includes:

 A summary of FY 2023 federal fund requests by sponsoring agency and federal funds available by fund source.

- A project-by-project listing of FY 2023 federal funding requests and the source of matching funds.
- An overall summary of funding in the 2023-2026 TIP by fiscal year, sponsoring agency, project category, phase, and fund source.

Further funding information can be found in Chapter VI and Appendix B. Chapter VI includes information on each project, including tables detailing programmed funds by source, year, and project phase. Appendix B includes letters that document availability of matching funds from project sponsors.

A. Revenue Projections

In developing the CTP and establishing funding levels, MDOT must account for State and local economic growth, fluctuations in State transportation revenue, and allocations of federal funding. The State's Transportation Trust Fund supports MDOT investments through a dedicated account. The Transportation Trust Fund utilizes a variety of revenue sources, which provides funding that enables MDOT to address important capital and operating needs including congestion relief, safety improvements, and transit availability, as well as maintaining the competitiveness of the Port of Baltimore and BWI Marshall Airport.

The economic challenges and uncertainty surrounding the COVID-19 global pandemic impacted virtually all MDOT operations and revenues. At the worst point, traffic volumes on Maryland roads, ridership across all MDOT MTA services, and passenger traffic at BWI Marshall Airport were all severely down. As more people become vaccinated and businesses return to more normal operations, MDOT has seen revenues gradually recover. In anticipation of that recovery, estimated state revenues for this Final FY 2022 – FY 2027 CTP are \$2.5 billion higher than the estimates for

the previous Final CTP. Total projected revenues amount to \$32.2 billion for the six-year period. This estimate is based on the revenue sources used by MDOT and includes bond proceeds and federal funds that will be used for operating, capital and debt payment expenses.

Pertinent details are as follows:

- Opening Balance: MDOT increased its minimum fund balance policy to \$200 million in FY 2022 to accommodate working cash flow needs throughout the year.
- Motor Fuel Tax: This revenue is projected to be \$7.1 billion during the six-year period. As of July 1, 2021, the motor fuel tax rates were 36.1 cents per gallon gasoline and 36.85 cents per gallon diesel fuel, which is a 0.2 cents per gallon decline from the previous tax rate. The Consumer Price Index (CPI) effect is estimated to average 5.3 cents per gallon during the program period. The 5 percent sales and use tax equivalent rate effective July 1, 2021 is 9.0 cents per gallon. The rate is estimated to average 10.3 cents per gallon during the program period. This revenue estimate is up \$460 million from the estimate in the previous Final CTP, reflecting the anticipated recovery from the impacts of COVID-19.

- Motor Vehicle Titling Tax: This source is projected to yield \$6.3 billion. The titling tax of 6 percent of the fair market value of motor vehicles, less an allowance for trade-in vehicles, is applied to new and used vehicles sold and to vehicles of new residents. During the six-year planning period, vehicle sales, which declined at the peak of the global pandemic, are projected to recover and follow a normal business cycle around an underlying upward trend.
- Motor Vehicle Registration/Miscellaneous, and Other Fees: These fees are projected to generate \$4.0 billion. This forecast assumes revenues will increase an average of 1.5 percent every two-year cycle. Although the timing of revenues from this source has been delayed due to MDOT MVA branch closures and later re-opening by appointment, the overall revenue estimate remains essentially the same during the six-year period.
- Corporate Income Tax: The transportation share of corporate income tax revenues is estimated to be \$1.8 billion. MDOT receives 14.6 percent of the State's 8.25 percent corporate income tax revenues.
- Federal Aid: This source is projected to contribute \$8.0 billion for operating and capital programs. This amount does

- not include \$714.7 received directly by WMATA. The majority of federal aid is capital; although COVID-19 relief and recovery funds are more than doubling funds programmed for operating assistance in the six-year program. Since federal aid supports a significant portion of the capital program, a more detailed discussion of federal aid assumptions is presented in the next section of this summary.
- Operating Revenues: These revenues are projected to provide a six-year total of \$2.6 billion, with \$742 million from MDOT MTA, \$328 million from MDOT MPA, and \$1.5 billion from MDOT MAA. MDOT MTA revenues primarily include rail and bus fares, which are indexed to inflation. MDOT MPA revenues include terminal operations, the World Trade Center, and other Port-related revenues. MDOT MAA revenues include flight activities, rent and user fees, parking, airport concessions, and other aviation-related fees.
- Bond Proceeds: It is projected that \$1.7 billion of Consolidated Transportation Bonds will be sold in the six-year period. The level of bonds issued during the six-year period is determined by capital funding needs. This level of

bonds is affordable within the financial parameters used by MDOT.

• Other Sources: The remaining sources are projected to provide \$746 million. These sources include investment income, reimbursements, the use of fund balances, and other miscellaneous revenues.

B. Federal Aid Assumptions

The current federal authorization is the Infrastructure Investment and Jobs Act (IIJA) also known as the Bipartisan Infrastructure Law (BIL), which provides vital federal funding for highway, transit, and other multimodal projects. The IIJA was signed by President Biden November 15, 2021 and provides authorization for federal fiscal years 2022 through 2027 (FFY 2022- FFY 2027). This Act is more than the usual transportation authorization and much of the discretionary funding was both authorized and appropriated in the Act. The traditional transportation funding still needs FFY 2022 appropriations before it can be utilized.

Federal Stimulus Funding

In addition to federal relief funds provided directly to MTA, SHA, and MAA, MDOT received \$500 million in American Rescue Plan Act of 2021 (ARPA) funding through the state of Maryland. This funding was leveraged to preserve capital projects in the program as well as enable additional high priority projects to move forward. A majority of these funds were directed to critical system preservation needs. The MDOT SHA utilized funding to ensure that the MDOT SHA bridge and highway assets remain in a state of good repair.

In addition to two major bridge preservation projects, a portion of these funds was applied to multiple highway resurfacing projects statewide, to include the use of diamond grinding, a preventative maintenance solution, as well as high friction surface treatment, which provides the highest skid resistance of any treatment used in the highway industry. These funds also enabled ongoing extensive resurfacing work being performed on the MDOT state highway network throughout at least five different counties over the next several years. The MDOT MTA was also able to preserve funding for state of good repair needs for bus, Metro, MARC and Light Rail facilities and systems as well as enable investments in a Zero Emission Bus fleet, dedicated bus lanes, safe access to bus stops, shelters and an investment in ADA goals. The MDOT MVA was able to preserve funding for critical preservation needs related to branch office buildings as well as Customer Connect upgrades.

The MDOT was able to restore funding to high priority projects impacted by budget constraints resulting from the COVID-19 global pandemic. The MDOT MAA was able to preserve funding for critical infrastructure projects such as

the Airline Maintenance Facility Infrastructure as well as the North Cargo Fuel Tank Expansion. The MDOT MPA utilized funds to preserve ongoing projects contributing to the preservation of the 50-foot channel system into the Port of Baltimore, to include the expansion of the Masonville Dredged Material Containment Facility (DMCF). The COVID-19 global pandemic significantly impacted the Transportation Trust Fund revenues, and by effectively leveraging ARPA funds, MDOT was able to continue to provide critical services and invest in critical infrastructure needs.

Federal Highway and Transit

Along with the relief and stimulus federal funds received by MDOT traditional federal funding comes from the Federal Highway Trust Fund (FHTF), which provides transportation investment for projects in the following areas: highways and transit; multimodal freight; safety and security; system preservation; bike and pedestrian; congestion mitigation; and electric vehicle infrastructure.

The CTP allocates these federal funds to projects in the program based on reasonable assumptions of authorization given the passage of the IIJA. MDOT expects to have \$731.8 million in highway formula funding and \$291.6 million

in transit formula funding in FFY 2022 for MDOT projects. This is dependent on the passage of an FFY 2022 appropriations bill. The Purple Line received a commitment from the Federal Transit Administration for New Starts funding totaling \$900 million. The Purple Line also received an additional allocation of \$106.2 million in New Starts funding from ARPA.

Federal highway program funds authorized and apportioned to the states are subject to annual ceilings, which determine how much of the appropriated money can be obligated in any given year. This ceiling is referred to as Obligational Authority (OA) and is imposed by Congress annually in response to prevailing economic policy. Since FFY04, OA has ranged from 84 percent to 95 percent. The OA level received in FFY 2019 was 90.1 percent, in FFY20 was 90.6 percent and in FFY21 was 88.9 percent. This CTP assumes an OA level of 90 percent for FFY22 through FFY27.

C. Where the Money Comes From

Maryland's transportation system is funded through several dedicated taxes and fees, federal aid, operating revenues, and bond sales, which are assigned to the Transportation Trust Fund. This fund is separate from the state's General Fund, which pays for most other state government operations and programs. MDOT's customers pay user fees for transportation infrastructure and services through motor fuel taxes, vehicle titling taxes, registration fees, operating revenues, and corporate income taxes. The motor fuel tax and vehicle titling tax are two of the largest sources of MDOT revenue. Operating revenues include transit fares and usage fees generated at the Port of Baltimore and BWI Marshall and Martin State Airports. In addition to collecting revenue within the state, Maryland also receives federal aid for its transportation program. These federal funds must be authorized by a congressional act. The United States Congress enacted federal surface transportation authorizing legislation as part of the Infrastructure Investment and Jobs Act (IIJA), also known as the Bipartisan Infrastructure Act (BIL), in November 2021, which provided investment in transportation infrastructure through FFY27. There is

appropriation legislation still pending in the House and Senate that will provide the yearly approval of the formula funding in the IIJA. Total projected Trust Fund revenues for operating and capital amount to \$32.2 billion for the six-year period covered by this CTP. These amounts are based on the assumption that the economy will return to a moderate growth scenario during the next six years. MDOT maximizes its finances by leveraging them with bonds, discretionary grants and public-private partnerships.

D. Where the Money Goes

The MDOT program is fiscally constrained, meaning that the list of projects is tied to estimates of future revenue. The Transportation Trust Fund supports operation and maintenance of state transportation systems, administration, debt service, grants, and capital projects, as well as Maryland's portion of operating and capital subsidies for WMATA. A portion of these funds is directed for General Fund purposes, including environmental, fuel tax collection, and state police programs. Funding also is provided as capital grants to Maryland's counties and Baltimore City for local transportation needs. After operating costs, debt service, and local transportation grants, the remaining money goes toward funding capital projects. This document, Maryland's Final CTP, is the six-year capital budget for all state transportation projects. This Final FY 2022 - FY 2027 CTP totals \$17.7 billion, \$15.0 billion of which comes through the Transportation Trust Fund and \$2.7 billion from "Other" fund sources, including local contributions, WMATA direct funding, airport Passenger Facility Charges (PFC) fees, airport revenue bonds, and airport rental car Customer Facility Charges (CFC).

E. Documentation of Financial Capacity for Transit Activities

On January 30, 2002, the FTA issued circular C7008.1A. This circular states that FTA will assess the financial capacity of applicants for Sections 5307 and 5309 funding on the basis of overall current financial condition and future financial capability. In response to FTA's requirement, the TIP provides evidence of satisfactory financial capacity from agencies and local jurisdictions seeking Sections 5307 and 5309 funding. All transit projects are reflected under the MDOT MTA headings in Chapter VI. Documentation of local match for transit projects is provided in Appendix B.

The MDOT Maryland Transit Administration

The MDOT MTA derives financial capacity through Maryland's Transportation Trust Fund. The fund is credited with transportation-related receipts, including proceeds of motor vehicle titling and fuel taxes, a portion of the State's corporate income tax, registration fees for motor vehicles, bus and rail fares, port fees and airport revenues, together with bond and note proceeds, federal funds and other receipts. Capital expenditures are financed from net revenues of the

Department, federal grants and the proceeds of sales of Consolidated Transportation Bonds.

City of Annapolis

Matching funds for the City's transit projects are provided by the City and the State of Maryland. The City's portion of the local match is provided through the Off-Street Parking Fund. Documentation and approval of the local funds are contained in the City of Annapolis operating Budget and Capital Improvement Program (CIP). The State portion of the match is provided through the Transportation Trust Fund.

Harford County

State and local matching funds have been committed for Harford County transit services. State funds are provided through the Transportation Trust Fund. Local funds are dedicated in the County Office of Economic Development budget.

Howard County

State and local matching funds have also been committed for Howard County transit services. Adequate matching funds in the form of bonds and local revenues are available to match TIP projects.

F. FY 2023 Federal-Aid Annual Element Listing and TIP Funding Summary

In accordance with federal regulations, a separate listing of all projects in the TIP for which federal funds will be sought in FY 2023 is provided in Table 2. This list brings together information found in Chapter VI, the chapter containing individual project listings for each sponsoring agency. Projects in the Annual Element can also be identified in the individual project listings as those with dollar amounts in the FY 2023 columns.

Table 1 summarizes, by sponsoring agency, the level of federal funds requested in the FY 2023 Annual Element and federal funds available by fund source. It shows that FY 2023 federal fund requests do not exceed federal funds anticipated to be available in FY 2023. MDOT provided FY 2023 federal fund apportionment figures for the Baltimore region. In doing so, MDOT assumed that federal funding levels would increase by the same amount as in previous years. These figures also assume that Baltimore City receives 5.5% of the State's share of federal funds, with the Baltimore region receiving 43.5% of the remaining 94.5% of federal funds for the State.

Table 2 shows the projects in the FY 2023 Annual Element, the source of funds, the federal funds requested and the matching

funds to be provided. Table 3 shows total funds, both federal and matching, programmed for FY 2023 through FY 2026 by sponsoring agency.

Exhibits 1 through 7 graphically summarize the 2023-2026 TIP. Exhibit 1 compares the total amount programmed in the 2020-2023, 2021-2024, 2022-2025 and 2023-2026 TIP documents. Exhibit 2 displays 2023-2026 TIP funding by fiscal year. Exhibit 3 summarizes federal and matching funds in the 2023-2026 TIP by sponsoring agency. Exhibits 4 and 5 summarize the number of projects and share of funding in the 2023-2026 TIP by project category. Exhibit 6 displays the share of FY 2023 funds by project phase while Exhibit 7 shows FY 2023 federal fund requests by funding source.

Table 1: Annual Element (Funding in Thousands)

Summary of the FY 2023 Federal-Aid Annual Element (continued on next page)

Sponsoring Agency	1702	5307C	5307F	5307O	5310	53110	5329	5337	5339F	BUILD
Anne Arundel County										
Baltimore City										
Baltimore County										
Carroll County										
Harford County										
Howard County										
MTA - Commuter Rail		\$4,528						\$62,766		
MTA - Transit		\$136,501		\$2,114		\$238		\$23,263	\$12,215	
Maryland Port Administration										\$3,480
Office of the Secretary							\$400			
SHA - Anne Arundel County										
SHA - Baltimore County										
SHA - Carroll County										
SHA - Harford County										
SHA - Howard County										
SHA - Queen Anne's County										
SHA - Regional										
Total Programmed	\$0	\$141,029	\$0	\$2,114	\$0	\$238	\$400	\$86,029	\$12,215	\$3,480
				_						
FY 2023 Appropriation*	\$0	\$99,749	\$0	\$9,494	\$5,595	\$7,911	\$1,285	\$95,352	\$9,695	\$0
Previous Funds Still Available*	\$0	\$50,267	\$0	\$0	\$0	\$0	\$0	\$0	\$6,295	\$3,480
MDOTs Total Federal Apportionment for the Baltimore Region*	\$0	\$150,016	\$0	\$9,494	\$5,595	\$7,911	\$1,285	\$95,352	\$15,990	\$3,480

1702	Section 1702 High Priority Project
5307C	Section 5307 Urbanized Area Formula Program (funding for capital projects)
5307F	Section 5307 Flex (STBG funds flexed to Section 5307)
5307O	Section 5307 Urbanized Area Formula Program (funding for operating projects)
5310	Section 5310 Enhanced Mobility of Seniors and Individuals with Disabilities Program
53110	Section 5311 Non-urbanized Area Formula Program (funding for operating assistance in non-urbanized areas)
5329	Section 5329 State Safety Oversight
5337	Section 5337 State of Good Repair Formula Program
5339F	Section 5339 Bus and Bus Facilities Formula Program
BUILD	Better Utilizing Investments to Leverage Development Discretionary Grant Program

^{*}Figures provided by MDOT

Summary of the FY 2023 Federal-Aid Annual Element (continued)

Sponsoring Agency	CMAQ	FRA	HSIP	NHFP	NHPPC	Other	STBG	TAC	Total
Anne Arundel County							\$10,728		\$10,728
Baltimore City					\$12,880		\$53,215		\$66,095
Baltimore County							\$9,200		\$9,200
Carroll County							\$946		\$946
Harford County							\$2,780		\$2,780
Howard County							\$7,216		\$7,216
MTA - Commuter Rail									\$67,294
MTA - Transit	\$54,755								\$230,146
Maryland Port Administration									\$3,480
Office of the Secretary		\$731							\$1,131
SHA - Anne Arundel County					\$1,592		\$13,158		\$14,750
SHA - Baltimore County				\$10,486	\$107,332		\$7,002		\$124,820
SHA - Carroll County							\$4,515		\$4,515
SHA - Harford County					\$1,653		\$429		\$2,082
SHA - Howard County					\$1,572				\$1,572
SHA - Queen Anne's									\$0
SHA - Regional	\$3,960		\$24,080		\$105,560	\$45	\$125,800	\$6,520	\$265,965
Total Programmed	\$58,715	\$731	\$24,080	\$10,486	\$230,589	\$45	\$234,989	\$6,520	\$812,720
FY 2023 Appropriation*	\$57,462	\$0	\$19,560	\$9,079	\$120,172	\$0	\$88,420	\$8,580	\$532,354
Previous Funds Still Available*	\$54,755	\$731	\$31,041	\$17,890	\$126,471	\$45	\$176,031	\$18,852	\$479,563
MDOTs Total Federal Apportionment for the Baltimore Region*	\$112,217	\$731	\$50,601	\$26,969	\$246,643	\$45	\$264,451	\$27,432	\$1,011,917

CMAQ Congestion Mitigation and Air Quality (flexed to transit becomes 5307)

FRA Federal Railroad Administration
HSIP Highway Safety Improvement Program
NHFP National Highway Freight Program

INFRA Infrastructure for Rebuilding America Discretionary Grant Program

NHPPC National Highway Performance Program (National Highway System, Interstate Maintenance, Bridge (on-System))

Other Other (includes National Summer Transportation Institute Program)

STBG Surface Transportation Block Grant Program

TAC Transportation Alternatives (including Safe Routes to School) – subset of STBG

^{*}Figures provided by MDOT

Summary of the FY 2024 Federal-Aid Annual Element (Funding in Thousands - continued below)

Sponsoring Agency	5307C	5307O	5310	53110	5329	5337	5339F	BUILD
Anne Arundel County								
Baltimore City								
Baltimore County								
Carroll County								
Harford County								
Howard County								
MTA - Commuter Rail	\$4,630					\$23,635		
MTA - Transit	\$77,914	\$2,114	\$3,370	\$238		\$23,729	\$6,278	
Maryland Port Administration								\$3,390
Office of the Secretary					\$400			
SHA - Anne Arundel County								
SHA - Baltimore County								
SHA - Carroll County								
SHA - Harford County								
SHA - Howard County								
SHA - Regional								
Total Programmed	\$82,544	\$2,114	\$3,370	\$238	\$400	\$47,364	\$6,278	\$3,390

Summary of the FY 2024 Federal-Aid Annual Element (continued)

Sponsoring Agency	CMAQ	HSIP	INFRA	NHPPC	Other	STBG	TAC	Total
Anne Arundel County						\$7,175		\$7,175
Baltimore City				\$6,400		\$28,285		\$28,285
Baltimore County						\$31,500		\$31,500
Carroll County						2,846		2,846
Harford County						\$7,560		\$7,560
Howard County						\$1,976		\$1,976
MTA - Commuter Rail								\$28,265
MTA - Transit	\$58,294							\$171,937
Maryland Port Administration			\$40,000					\$40,000
Office of the Secretary								\$400
SHA - Anne Arundel County				\$210		\$15,470		\$15,680
SHA - Baltimore County				\$121,593		\$3,293		\$124,886
SHA - Carroll County						\$5,985		\$5,985
SHA - Harford County				\$4,345				\$4,345
SHA - Howard County				\$112				\$112
SHA - Regional	\$3,760	\$24,480		\$82,556	\$0	\$116,960	\$5,720	\$233,476
Total Programmed	\$62,054	\$24,480	\$40,000	\$215,216	\$0	\$221,050	\$5,720	\$714,218

Summary of the FY 2025 Federal-Aid Annual Element (Funding in Thousands - continued below)

Sponsoring Agency	5307C	5307O	5310	53110	5329	5337	5339F	BUILD
Anne Arundel County								
Baltimore City								
Baltimore County								
Carroll County								
Harford County								
Howard County								
MTA - Commuter Rail	\$4,193					\$22,062		
MTA - Transit	\$78,670	\$2,114		\$238		\$24,203	\$6,388	
Maryland Port Administration								\$2,220
Office of the Secretary					\$400			
SHA - Anne Arundel County								
SHA - Baltimore County								
SHA - Carroll County								
SHA - Harford County								
SHA - Howard County								
SHA - Regional								
Total Programmed	\$82,863	\$2,114	\$0	\$238	\$400	\$46,265	\$6,388	\$2,220

Summary of the FY 2025 Federal-Aid Annual Element (continued)

Sponsoring Agency	CMAQ	HSIP	INFRA	NHPPC	NHFP	STBG	TAC	Total
Anne Arundel County								\$0
Baltimore City				\$15,320		\$56,980		\$72,300
Baltimore County						\$3,840		\$3,840
Carroll County						\$3,494		\$3,494
Harford County						\$7,540		\$7,540
Howard County								\$0
MTA - Commuter Rail								\$26,255
MTA - Transit	\$63,947							\$175,560
Maryland Port Administration			\$35,000					\$37,220
Office of the Secretary								\$400
SHA - Anne Arundel County						\$13,896		\$13,896
SHA - Baltimore County				\$63,365	\$14,963	\$61		\$78,389
SHA - Carroll County								\$0
SHA - Harford County				\$5,398				\$5,398
SHA - Howard County								\$0
SHA - Regional	\$3,760	\$14,480		\$66,156		\$97,400	\$5,720	\$187,516
Total Programmed	\$67,707	\$14,480	\$35,000	\$150,239	\$14,963	\$183,211	\$5,720	\$611,808

Summary of the FY 2026 Federal-Aid Annual Element (Funding in Thousands - continued below)

Sponsoring Agency	5307C	5307O	5310	5329	5337	5339F	BUILD
Anne Arundel County							
Baltimore City							
Baltimore County							
Carroll County							
Harford County							
Howard County							
MTA - Commuter Rail	\$4,220				\$24,320		
MTA - Transit	\$78,750	\$2,114	\$3,370		\$24,687	\$69,341	
Maryland Port Administration							\$910
Office of the Secretary				\$400			
SHA - Anne Arundel County							
SHA - Baltimore County							
SHA - Carroll County							
SHA - Harford County							
SHA - Howard County							
SHA - Regional							
Total Programmed	\$82,970	\$2,114	\$3,370	\$400	\$49,007	\$68,281	\$910

Summary of the FY 2026 Federal-Aid Annual Element (continued)

Sponsoring Agency	CMAQ	HSIP	NHFP	NHPPC	STBG	TAC	Total
Anne Arundel County							\$0
Baltimore City					\$23,340		\$23,340
Baltimore County					\$3,200		\$3,200
Carroll County					\$1,088		\$1,088
Harford County					\$3,880		\$3,880
Howard County							\$0
MTA - Commuter Rail							\$28,540
MTA - Transit	\$43,915						\$222,517
Maryland Port Administration							\$910
Office of the Secretary							\$400
SHA - Anne Arundel County							\$0
SHA - Baltimore County			\$14,963	\$22,787			\$37,750
SHA - Carroll County							\$0
SHA - Harford County				\$2,415			\$2,415
SHA - Howard County							\$0
SHA - Regional	\$3,760	\$14,480		\$55,436	\$95,960	\$6,920	\$176,556
Total Programmed	\$47,675	\$14,480	\$14,963	\$80,638	\$127,468	\$6,920	\$500,596



Table 6: FY 2023 Annual Element (Funds in \$1000s)

Project Name	Project ID	Project Type	Funding Source	Federal Funds	Matching Funds
Anne Arundel County - Anne Arundel County					
Furnace Avenue Bridge over Deep Run	11-1103-13	Bridge repair/deck replacement	STBG	505	126
Harwood Road Bridge over Stocketts Run	11-1208-13	Bridge repair/deck replacement	STBG	2,200	933
Magothy Bridge Road Bridge over Magothy River	11-1402-13	Bridge repair/deck replacement	STBG	3,470	1,798
D'Connor Road Bridge over Deep Run	11-1403-13	Bridge repair/deck replacement	STBG	800	460
AcKendree Road Culvert over Lyons Creek	11-1601-19	Other	STBG	200	72
Polling House Road Bridge over Rock Branch	11-1602-13	Bridge repair/deck replacement	STBG	760	190
Hanover Road Corridor Improvement	11-1801-42	New or extended roadways	Other	0	11,600
Parole Transportation Center	11-2101-66	New bus facilities	Other	0	3,883
Hanover Road Bridge over Deep Run	11-2105-13	Bridge repair/deck replacement	STBG	565	142
Conway Road Bridge over Little Patuxent River	11-2106-13	Bridge repair/deck replacement	STBG	1,500	375
acobs Road Bridge over Severn Run	11-2107-13	Bridge repair/deck replacement	STBG	728	182
Subtotal				10,728	19,761
Baltimore City - Baltimore City					
Perring Parkway Ramp over Herring Run	12-1215-13	Bridge repair/deck replacement	STBG	8,000	2,000
Sisson Street Bridge over CSX Railroad	12-1216-13	Bridge repair/deck replacement	STBG	1,500	6,000
Citywide Traffic Signals, Intelligent Transportation System and	12-1218-07	ITS	STBG	9,600	2,400
Safety Improvements Belair Road Complete Streets	12-1404-11	Road resurfacing/rehabilitation	NHPPC	560	140
Orleans Street Bridge over I-83 and City Streets	12-1601-13	Bridge repair/deck replacement	STBG	512	128

Page 80 of 514 2023-2026



Table 6: FY 2023 Annual Element (Funds in \$1000s)

Project Name	Project ID	Project Type	Funding Source	Federal Funds	Matching Funds
Remington Avenue Bridge over Stony Run	12-1602-13	Bridge repair/deck replacement	STBG	7,200	1,800
Radecke Avenue and Sinclair Lane over Moores Run	12-1603-13	Bridge repair/deck replacement	STBG	400	100
Moravia Road Ramp Bridge over Pulaski Highway	12-1605-13	Bridge repair/deck replacement	STBG	960	240
Transportation Management Center Upgrade	12-1701-04	Traffic engineering	STBG	4,000	1,000
Capital Project Delivery Services	12-1901-99	Miscellaneous	STBG	500	125
Citywide Asset Management	12-2003-19	Other	STBG	384	816
Brehms Lane over Herring Run	12-2005-13	Bridge repair/deck replacement	STBG	480	120
Hanover Street Over CSX	12-2008-13	Bridge repair/deck replacement	STBG	735	185
Howard Street over I-83, CSX, Amtrak, and Jones Falls	12-2009-13	Bridge repair/deck replacement	STBG	800	200
Park Heights Avenue from West Rogers Avenue to Strathmore Avenue	12-2011-11	Road resurfacing/rehabilitation	STBG	640	160
Patapsco Avenue from Magnolia Avenue to Patapsco River Bridge	12-2012-11	Road resurfacing/rehabilitation	NHPPC	640	160
Waterview Avenue over Ramp to 295	12-2015-13	Bridge repair/deck replacement	STBG	384	96
Harford Road Bridge Over CSX	12-2106-13	Bridge repair/deck replacement	STBG	9,000	3,500
RAISE Transit Priority Project	12-2201-64	Preservation and improvements	RAISE	22,000	28,000
Northern Parkway at Falls Road Traffic Safety and Bike Facility	12-2301-39	Bicycle/pedestrian facility	STBG	1,280	320
Improvements Russell Street Pavement Rehabilitation from Russell Street Viaduct to City Line	12-2302-11	Facility rehabilitation	NHPPC	320	80
Subtotal				69,895	47,570
Baltimore County - Baltimore County					
Dogwood Road Bridge No. B-0072 Over Dogwood Run	13-0001-13	Bridge repair/deck replacement	STBG	2,320	580

Page 81 of 514 2023-2026



Table 6: FY 2023 Annual Element (Funds in \$1000s)

Project Name	Project ID	Project Type	Funding Source	Federal Funds	Matching Funds
Hammonds Ferry Road Bridge No. B-0100 over CSX Railroad	13-1012-13	Bridge repair/deck replacement	STBG	4,640	1,160
Piney Grove Road Bridge No. B-0140 over CSX railroad	13-1107-13	Bridge repair/deck replacement	STBG	800	200
Peninsula Expressway Bridge No. B-0119 over CSX Railroad	13-1108-13	Bridge repair/deck replacement	STBG	800	200
Golden Ring Road Bridge No. B-0110 over Stemmers Run	13-1208-13	Bridge repair/deck replacement	STBG	0	0
Rossville Boulevard Bridge No. B-0132 over Amtrak & Orems Road	13-1701-13	Bridge repair/deck replacement	STBG	640	160
Subtotal				9,200	2,300
Carroll County - Carroll County					
Patapsco Road Bridge over East Branch Patapsco River	14-2201-13	Bridge repair/deck replacement	STBG	482	121
Upper Beckleysville Road Bridge over Murphy Run	14-2202-13	Bridge repair/deck replacement	STBG	464	116
Subtotal				946	237
Harford County - Harford County					
Glenville Road Bridge #30 over Mill Brook	15-1601-13	Bridge repair/deck replacement	STBG	280	70
Grier Nursery Road Bridge #43 over Deer Creek	15-2001-13	Bridge repair/deck replacement	STBG	320	80
Stafford Road Bridge #162 over Buck Branch	15-2103-13	Bridge repair/deck replacement	STBG	320	80
Trappe Church Road Bridge #161 over Hollands Branch	15-2104-13	Bridge repair/deck replacement	STBG	160	40
Bridge Inspection Program	15-9411-14	Bridge inspections	STBG	1,700	0
Subtotal				2,780	270
Howard County - Howard County					
Bridge Repair and Deck Replacement	16-0436-13	Bridge repair/deck replacement	Other	0	8,205

Page 82 of 514 2023-2026



Table 6: FY 2023 Annual Element (Funds in \$1000s)

Project Name	Project ID	Project Type	Funding Source	Federal Funds	Matching Funds
Bridge Repair and Deck Replacement	16-0436-13	Bridge repair/deck replacement	STBG	7,216	0
Snowden River Parkway: Broken Land Parkway to Oakland Mills Road	16-1410-41	Roadway widening	Other	0	0
US 29/Broken Land Parkway Interchange and North South Connector Road	16-1901-42	New or extended roadways	Other	0	13,475
Replacement of Bridge No. HO-040 on Union Chapel Road over Cattail Creek	16-2201-13	Bridge repair/deck replacement	STBG	320	80
Subtotal				7,536	21,760
Maryland Port Administration - Baltimore City					
Howard Street Tunnel	32-2101-83	Facility expansion	INFRA	40,000	120,392
Subtotal				40,000	120,392
Maryland Port Administration - Regional Dundalk Marine Terminal Resiliency and Flood Mitigation Improvements	30-2101-82	Facility rehabilitation	BUILD	3,480 3,480	10,810
Maryland Port Administration - Regional Dundalk Marine Terminal Resiliency and Flood Mitigation	30-2101-82	Facility rehabilitation	BUILD	3,480 3,480	10,810 10,810
Maryland Port Administration - Regional Dundalk Marine Terminal Resiliency and Flood Mitigation Improvements Subtotal	30-2101-82 22-2201-19	Facility rehabilitation Other	BUILD	ŕ	ŕ
Maryland Port Administration - Regional Dundalk Marine Terminal Resiliency and Flood Mitigation Improvements Subtotal Maryland Transportation Authority - Baltimore City I-895/Baltimore Harbor Tunnel Toll Plaza and Interchange				3,480	10,810
Maryland Port Administration - Regional Dundalk Marine Terminal Resiliency and Flood Mitigation Improvements Subtotal Maryland Transportation Authority - Baltimore City I-895/Baltimore Harbor Tunnel Toll Plaza and Interchange Improvements				3,480	1,000
Maryland Port Administration - Regional Dundalk Marine Terminal Resiliency and Flood Mitigation Improvements Subtotal Maryland Transportation Authority - Baltimore City I-895/Baltimore Harbor Tunnel Toll Plaza and Interchange Improvements Subtotal				3,480	1,000
Maryland Port Administration - Regional Dundalk Marine Terminal Resiliency and Flood Mitigation Improvements Subtotal Maryland Transportation Authority - Baltimore City I-895/Baltimore Harbor Tunnel Toll Plaza and Interchange Improvements Subtotal Maryland Transportation Authority - Harford County	22-2201-19	Other	Other	3,480 0 0	1,000 1,000

Page 83 of 514 2023-2026



Table 6: FY 2023 Annual Element (Funds in \$1000s)

Project Name	Project ID	Project Type	Funding Source	Federal Funds	Matching Funds
MTA - Commuter Rail - Regional					
MARC Rolling Stock Overhauls and Replacement	70-1501-53	Fleet improvement	5337	3,459	864
MARC Improvements	70-1502-54	Preservation and improvements	5307C	2,748	687
			5337	17,170	4,292
MARC Facilities	70-1503-55	Rehabilitation of facilities	5307C	1,780	445
			5337	42,137	10,534
Subtotal				67,294	16,822
MTA - Transit - Regional					
Small Urban Transit Systems - Operating Assistance	40-0104-61	Operating assistance	5307O	326	326
Kirk Bus Facility Replacement - Phase 1 & 2	40-1203-65	Rehabilitation of facilities	5339F	1,769	442
Bus and Rail Preventive Maintenance	40-1204-64	Preservation and improvements	5307C	15,840	3,960
			5337	23,263	5,815
Urban Transit Systems - Capital Assistance	40-1602-05	Fleet improvement	5307C	1,060	265
			5339F	333	83
Urban Transit Systems - Operating Assistance	40-1603-61	Operating assistance	5307O	2,114	2,114
Agencywide System Preservation and Improvement	40-1801-64	Preservation and improvements	5307C	8,621	2,155
Bus and Paratransit Vehicle Overhaul and Replacement	40-1802-05	Fleet improvement	5307C	5,327	1,331
			5339F	5,511	1,377
			CMAQ	23,247	5,811

Page | I of 514 2023-2026



Table 6: FY 2023 Annual Element (Funds in \$1000s)

Project Name	Project ID	Project Type	Funding Source	Federal Funds	Matching Funds
Bus System Preservation and Improvement	40-1803-64	Preservation and improvements	5339F	2,835	708
Metro and Light Rail Rolling Stock Overhauls and Replacement	40-1804-63	Fleet improvement	5307C	84,890	21,222
			CMAQ	20,002	5,000
Metro and Light Rail System Preservation and Improvement	40-1805-64	Preservation and improvements	5307C	18,695	4,673
Zero Emission Infrastructure and Rolling Stock	40-2302-63	Rehabilitation of facilities	5307C	1,582	395
Rural Transit Systems - Operating Assistance	40-9204-61	Operating assistance	53110	238	238
Rural Transit Systems - Capital Assistance	40-9501-05	Fleet improvement	5339F	1,011	252
Small Urban Transit Systems - Capital Assistance	40-9502-05	Fleet improvement	5307C	160	40
			5339F	756	189
Ridesharing - Baltimore Region	40-9901-01	Ridesharing	CMAQ	668	0
Subtotal				218,248	56,396
Office of the Secretary - Regional					
State Safety Oversight	90-1401-39	Other	5329	400	200
Baltimore-Washington Superconducting Maglev (SCMAGLEV) Project	90-1901-99	Miscellaneous	FRA	731	183
Subtotal				1,131	383
SHA - Anne Arundel County					
MD 175: Sellner Road/Race Road to McCarron Court	61-1701-41	Roadway widening	Other	0	582
			STBG	13,158	399
MD 173: Bridge Replacement over Rock Creek	61-2101-13	Bridge repair/deck replacement	NHPPC	53	0

Page 85 of 514 2023-2026



Table 6: FY 2023 Annual Element (Funds in \$1000s)

Project Name	Project ID	Project Type	Funding Source	Federal Funds	Matching Funds
MD 2: US 50 to Arnold Road	61-2301-41	Roadway widening	NHPPC	462	23
			Other	0	110
MD 3: Waugh Chapel Road/Riedel Road to MD32/I-97	61-2302-41	Roadway widening	NHPPC	370	19
			Other	0	93
MD 170: Norcross Lane to Wieker Road	61-2303-41	Roadway widening	NHPPC	707	16
MD 214: MD 468 to Camp Letts Road	61-2304-41	Roadway widening	Other	0	480
Subtotal				14,750	1,722
SHA - Baltimore County					
I-695: US 40 to MD 144	63-1601-41	Roadway widening	NHPPC	0	8,943
I-83: Bridge Replacement over Padonia Road	63-1701-13	Bridge repair/deck replacement	NHPPC	141	0
US 1: Bridge Replacement over CSX	63-1704-13	Bridge repair/deck replacement	NHPPC	686	11
US 40: Bridge Replacements over Little & Big Gunpowder Falls	63-1706-13	Bridge repair/deck replacement	NHPPC	154	0
I-695: I-70 to MD 43	63-1802-41	Roadway widening	NHFP	10,486	13
			NHPPC	95,037	115
MD 151/MD 151B: Bridge Replacements	63-2001-13	Bridge repair/deck replacement	STBG	7,002	6
I-695: Bridge Replacement on Putty Hill Avenue	63-2002-13	Bridge repair/deck replacement	NHPPC	4,506	284
I-695: Reconstruction of Interchange at I-70	63-2201-12	Road reconstruction	NHPPC	857	91
I-95/I-695 Interchange Bridge Deck Replacement	63-2202-13	Bridge repair/deck replacement	NHPPC	5,951	277
Subtotal				124,820	9,740

Page 86 of 514 2023-2026



Table 6: FY 2023 Annual Element (Funds in \$1000s)

Project Name	Project ID	Project Type	Funding Source	Federal Funds	Matching Funds
SHA - Carroll County					
MD 91: Bridge Replacements over North Branch of Patapsco River and MD Midland Railroad	64-2201-13	Bridge repair/deck replacement	Other	0	24
KIVEL AND IVIIGIANG KANIOAG			STBG	4,515	200
Subtotal				4,515	224
SHA - Harford County					
MD 24: South of Stirrup Run Culvert to Deer Creek Bridge, Section G	65-1601-12	Road reconstruction	STBG	429	0
US 1: Bridge Replacements at Tollgate Road and Winters Run	65-2101-13	Bridge repair/deck replacement	NHPPC	1,653	242
Subtotal				2,082	242
SHA - Howard County MD 32: Linden Church Road to I-70, Capacity & Safety	66-1703-41	Roadway widening	NHPPC	1,572	828
Improvements Subtotal				1,572	828
SHA - Regional					
Morgan State University Transportation Research Program	60-0702-99	Miscellaneous	Other	45	0
Areawide Bridge Replacement And Rehabilitation	60-9310-13	Bridge repair/deck replacement	NHPPC	35,840	8,960
			STBG	24,960	6,240
Areawide Resurfacing And Rehabilitation	60-9501-11	Road resurfacing/rehabilitation	HSIP	4,480	1,120
			NHPPC	50,080	12,520
			STBG	35,520	8,880

Page 87 of 514 2023-2026



Table 6: FY 2023 Annual Element (Funds in \$1000s)

Project Name	Project ID	Project Type	Funding Source	Federal Funds	Matching Funds
Areawide Congestion Management	60-9504-04	Traffic engineering	CMAQ	1,440	360
			NHPPC	3,960	990
			STBG	18,040	4,510
Areawide Environmental Projects	60-9506-38	Environmental other	HSIP	640	160
			NHPPC	2,080	520
			STBG	20,520	5,130
Areawide Safety And Spot Improvements	60-9508-19	Other	CMAQ	2,520	630
			HSIP	18,960	4,740
			NHPPC	13,600	3,400
			STBG	18,400	4,600
Areawide Urban Reconstruction	60-9511-19	Other	NHPPC	56	14
			STBG	2,960	740
Areawide Transportation Alternatives Projects	60-9903-29	Other	TAC	6,520	1,630
Subtotal				260,621	65,144

Page 88 of 514 2023-2026



Table 3. Summary of FY 2023-2026 TIP Funding by Sponsoring Agency and Fiscal Year (Funding in Thousands)

Sponsoring Agency	FY 2023 Federal Funds	FY 2023 Matching Funds	FY 2024 Federal Funds	FY 2024 Matching Funds	FY 2025 Federal Funds	FY 2025 Matching Funds	FY 2026 Federal Funds	FY 2026 Matching Funds	FY 2023- 2026 Federal Funds Total	FY 2032- 2026 Matching Funds Total	Total
Anne Arundel County	\$10,728	\$19,761	\$7,175	\$15,176	\$0	\$0	\$0	\$0	\$17,903	\$34,937	\$52,840
Baltimore City	\$69,895	\$47,570	\$47,565	\$12,392	\$71,960	\$17,615	\$23,420	\$5,330	\$212,840	\$82,907	\$295,747
Baltimore County	\$9,200	\$2,300	\$31,500	\$7,100	\$3,840	\$960	\$3,200	\$0	\$47,740	\$10,360	\$58,100
Carroll County	\$946	\$237	\$2,846	\$540	\$3,494	\$874	\$1,088	\$96	\$8,374	\$1,747	\$10,121
Harford County	\$2,780	\$270	\$7,240	\$1,860	\$7,860	\$1,515	\$5,080	\$1,320	\$22,960	\$4,965	\$27,925
Howard County	\$7,536	\$21,760	\$2,369	\$14,197	\$1,600	\$2,400	\$0	\$0	\$11,505	\$39,357	\$50,862
Maryland Port Administration	\$43,480	\$131,202	\$55,240	\$78,592	\$41,050	\$96,551	\$910	\$2,420	\$140,680	\$308,765	\$449,445
Maryland Transportation Authority	\$0	\$225,233	\$0	\$183,527	\$0	\$158,589	\$0	\$146,541	\$0	\$713,890	\$713,890
MTA - Commuter Rail	\$67,296	\$16,824	\$28,267	\$7,066	\$26,256	\$6,564	\$28,541	\$7,136	\$150,360	\$37,591	\$187,950
MTA - Transit	\$218,254	\$56,405	\$156,032	\$41,316	\$155,001	\$40,591	\$157,847	\$41,759	\$687,133	\$180,071	\$867,204
Office of the Secretary	\$1,131	\$383	\$400	\$200	\$400	\$200	\$400	\$200	\$2,331	\$983	\$3,314
SHA - Anne Arundel County	\$14,750	\$1,722	\$15,680	\$1,179	\$13,896	\$421	\$0	\$0	\$44,326	\$3,322	\$47,648
SHA - Baltimore County	\$124,820	\$9,740	\$124,886	\$10,844	\$78,389	\$3,883	\$37,750	\$1,878	\$365,845	\$26,345	\$392,190
SHA - Carroll County	\$4,515	\$224	\$5,985	\$324	\$0	\$16	\$0	\$0	\$10,500	\$564	\$11,064
SHA - Harford County	\$2,082	\$242	\$4,345	\$217	\$5,398	\$270	\$2,415	\$121	\$14,240	\$850	\$15,090
SHA - Howard County	\$1,572	\$828	\$0	\$121	\$0	\$0	\$0	\$0	\$1,572	\$949	\$2,521
SHA - Queen Anne's County	\$0	\$0	\$0	\$0	\$0	\$0	\$0	\$0	\$0	\$0	\$0
SHA - Regional	\$260,621	\$65,144	\$228,281	\$57,059	\$182,276	\$45,569	\$180,756	\$43,689	\$851,934	\$211,461	\$1,063,395
Total	\$839,606	\$599,845	\$717,922	\$431,598	\$591,420	\$377,018	\$441,407	\$250,489	\$2,601,395	\$1,661,710	\$4,249,305

Exhibit 1. Comparison of the Total Amount Programmed in the 2020, 2021, 2022 and 2023

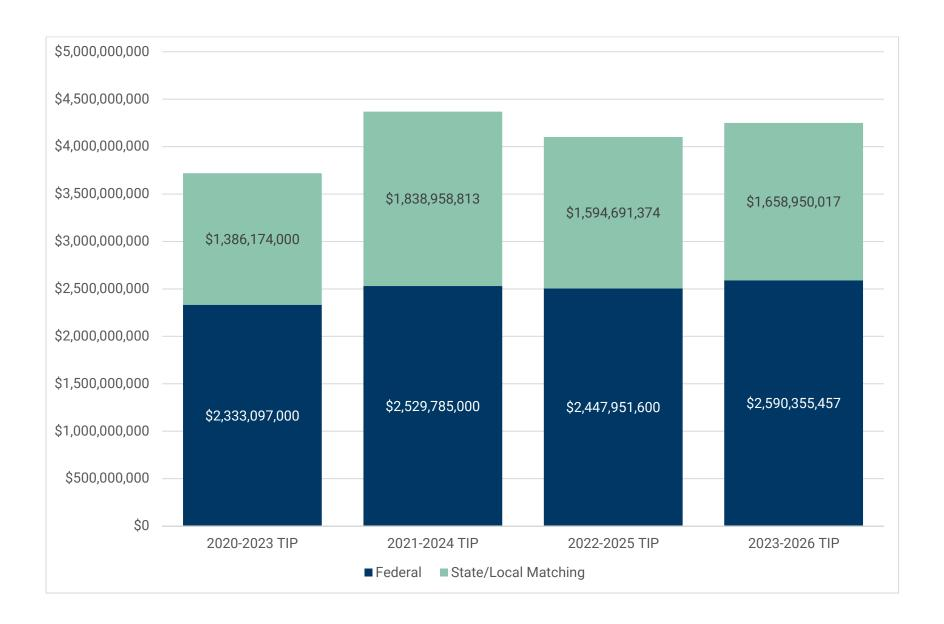




Exhibit 2. FY 2023-2026 TIP Funding by Fiscal Year

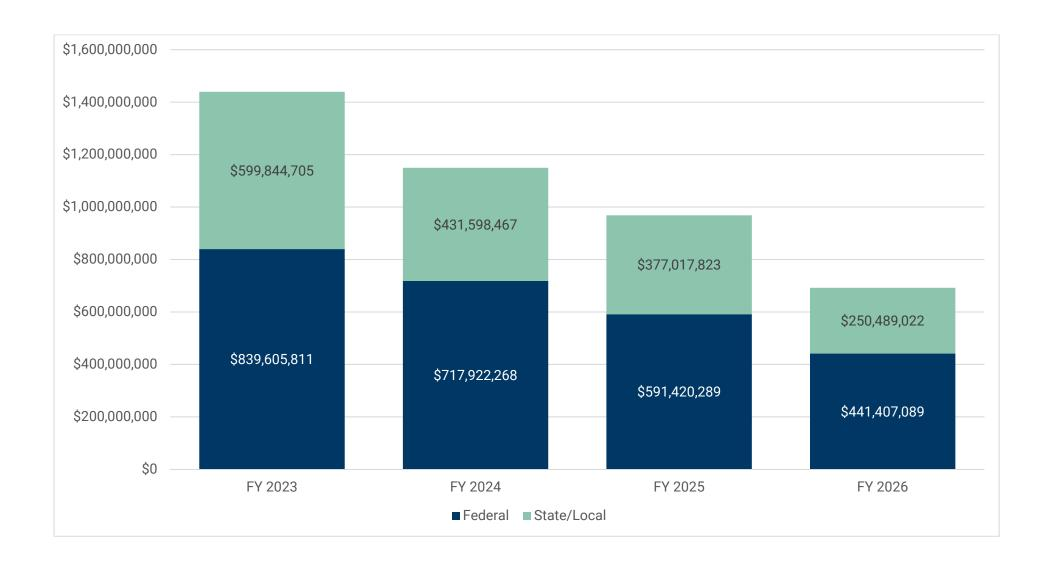


Exhibit 3. FY 2023-2026 TIP Funding by Sponsoring Agency

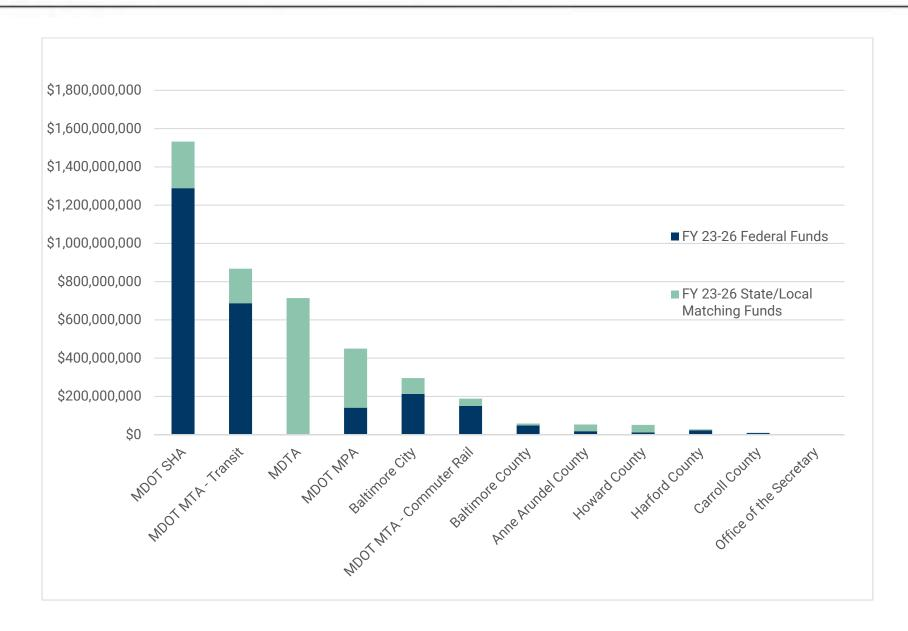




Exhibit 4. FY 2023-2026 TIP Projects by Project Category

Project Category	Number of Projects
Highway Preservation	79
Highway Capacity	14
Transit Preservation	14
Emission Reduction Strategy	10
Miscellaneous	3
Environmental/Safety	4
Commuter Rail Preservation	3
Ports	3
Enhancement Program	1
Transit Capacity	0
Commuter Rail Capacity	0
Total	131

Exhibit 5. Share of FY 2023-2026 TIP Funding by Project Category

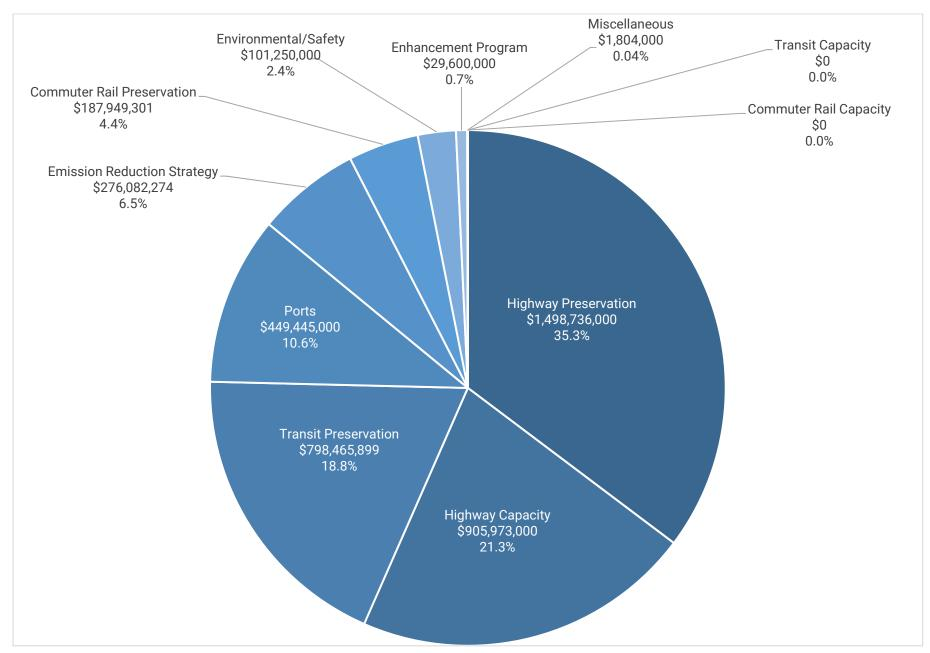


Exhibit 6. Share of FY 2023 TIP Funding by Project Phase

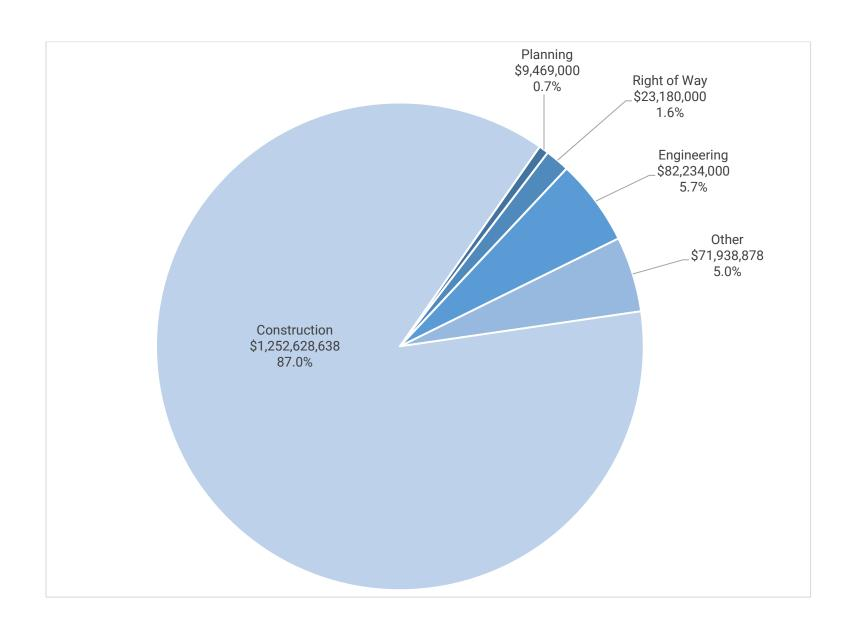
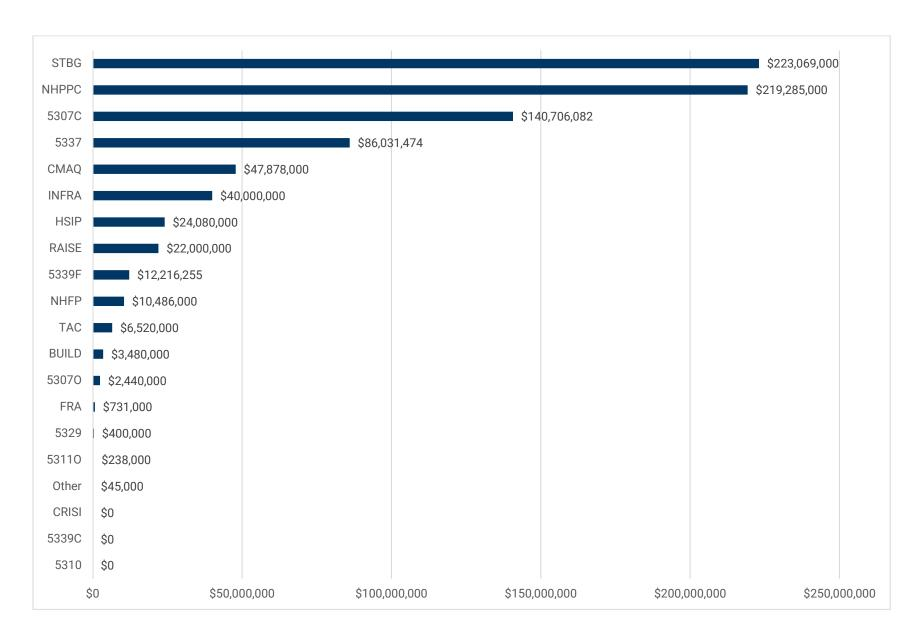




Exhibit 7. FY 2023 Federal Fund Requests by Fund Source



VI. TIP PROJECT INFORMATION

A. Project and Environmental Justice Maps by Jurisdiction

The following maps show the locations of specific TIP projects in relation to Environmental Justice (EJ) TAZs. Each map shows where the population that is non-white or Hispanic is higher than the regional average of 44.2% and where the low income population (below 200% of the poverty level) is higher than the regional average of 21.4% from the 2016-2020 American Community Survey 5-Year Estimates. Section II.B includes further discussion on EJ and the identification of EJ TAZs.

The long-range transportation plan, *Maximize2045*, includes an extensive environmental justice analysis. BMC staff utilized several measures to compare the effects on EJ and non-EJ TAZs of projects in the preferred alternative of *Maximize2045*, including nonexempt projects in the TIP. These measures include accessibility to jobs and shopping, travel times for commuting and for other purposes, and

proximity to key destinations such as supermarkets and hospitals.¹⁰

The project listings accompanying each map represent the TIP projects that can be shown through mapping techniques. There are numerous projects that cannot be mapped such as bus purchases and operating assistance. For more detailed project information, please refer to the annual element in section V.F or the full project listing following these maps in section VI.B. A project index is included at the end of the document.

¹⁰ Further details on this EJ analysis can be found starting on page 8 of Appendix C in *Maximize2045*:

 $[\]frac{https://baltometro.org/sites/default/files/bmc_documents/general/transport_ation/long-range/2045/max2045_s12_appxC_evalating-potential-effects.pdf$

Anne Arundel County Projects in Relation to Low Income & Minority Concentrations

11-1103-13

11-1208-13

11-1402-13

11-1403-13

11-1601-19

11-1602-13

11-1801-42

11-2101-66

11-2105-13

11-2106-13

11-2107-13

90-1901-99

61-1701-41

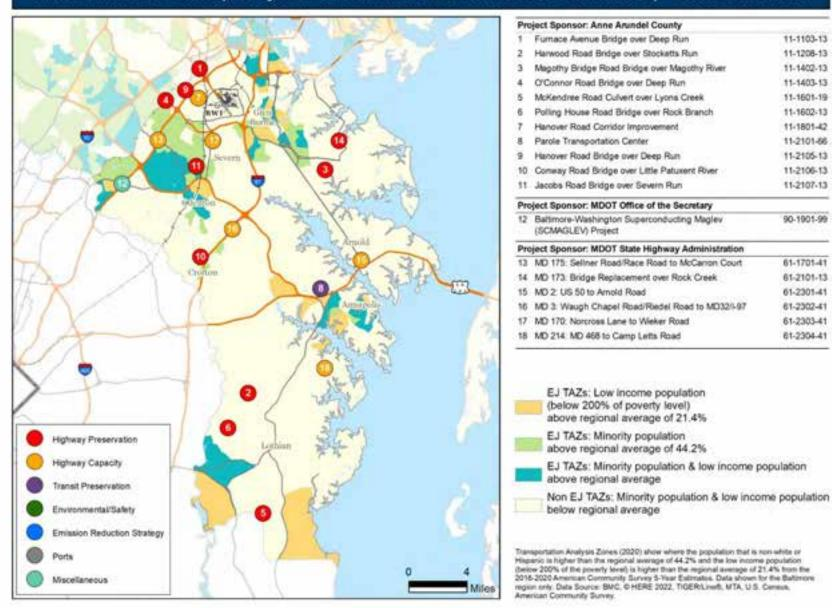
61-2101-13

61-2301-41

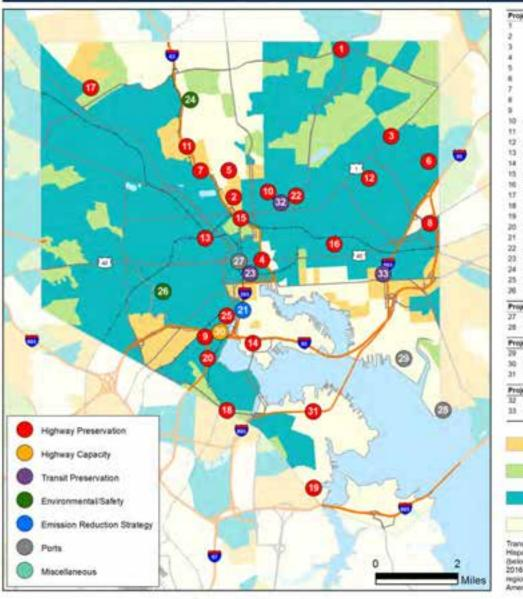
61-2302-41

61-2303-41

61-2304-41



Baltimore City Projects in Relation to Low Income & Minority Concentrations



Pro	ject Sponsor: Battimore City	
1	Perting Paholey Ramp over Herring Run	12-1215-1
2	Season Street Bridge over CSX Rainced	12-1216-1
3	Belair Road Complete Siteets	12-1464-1
4	Orleans Steel Bridge over 1-83 and City Streets	12-1601-1
5	Remington Avenue Bridge over Stony Ruts	12:1602-1
ĸ	Radictice Avenue and Sinctor Late over Moores Rus	12:1603-1
7	1-83 Concrete Deck MX and Resurface	12-1004-1
	Moravia Road Ramp Bridge over Pubsiki Highway	12:1805-1
3	Monne Street Ramp over CSX and Russell Street over CSX	12/1801-1
10	25th Sitreet Rehabilitation from Greenmourt Avenue to KKN Avenue	12-2001-1
11	41st Street over I-63, MTA Light Rail Tracks, and Jones Falls	12-2002-1
12	Brohms Lane over Herring Run	12-2005-1
13	Fremore Avenue Rehabilitation from Lafayette Avenue to Presistinan Street.	12-2007-1
14	Hanover Street Over CISX	12-2008-1
15	Howard Street over I-ES, CSX, Androk, and Jones Falls	12-2009-1
16	Madison Stevet Rehabilitation from North Miton Avenue to Edison Highway	12-2010-1
17	Park Heights Avenue from West Rogers Avenue to Strathmore Avenue	12-2011-1
16	Patagraco Avenue from Magnolia Avenue to Patagraco River Bridge	12-2012-1
19	Persongton Avenue Richabitistion flors Birch Street to East Onthance Road	12-2013-1
20	Waterview Avenue over Ramp to 295.	12-2015-1
21	Greenway Middle Branch Phase 2	12-2100-0
22	Harford Road Bridge Over CSX	12-2106-1
23	RAISE Transf Proofy Project	12:2201-6
24	Northern Postovay at Falls Road Traffic Safety and Bille Facility Improvements	12/2001/3
25	Russell Street Pavement Rehabilitation from Russell Street Viaduct to City Line	12-2302-1
26	Frederick Avenue ADA Upgrades (Brunswick to S. Pubiks)	12-2305-2
Pro	ject Sponsor: Maryland Fort Administration	
27	Howard Sheet Turnel	32-2101-8
28	Dundali Marine Terminal Resiliency and Flood Mitgation Improvements	30-2101-8
Pro	pet Sponsor: Maryland Transportation Authority	7250000
79	Part of Baltimore Rail Capacity Modernization Project	30-2301-6
30	195 Fort McHenry Tunnet Port Covington Access.	22-1901-4
31	1-895/Baltmore Harbox Turnel Toll Plaza and Interchange Improvements	22-2201-1
Pro	ject Sponsor: Maryland Transit Administration	
32	Kirk Sixe Facility Replacement - Phase 1 & 2	40-1203-0
23	Eastern Bus Facility	40-2301-6
	EJ TAZs: Low income population (below 200% of poverty	level)
	above regional average of 21.4%	
	E l Th To Advantage consideration	

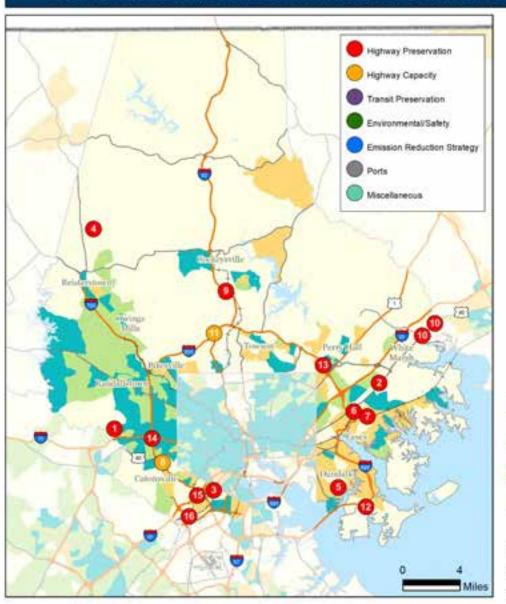
EJ TAZs: Minority population above regional average of 44.2%

EJ TAZs: Minority population & low income population above regional average

Non EJ TAZs: Minority population & low income population below regional average

Transportation Analysis Zones (2020) show where the population that is non-white or Hispanic is higher than the regional sverage of 44.2% and the low income population (below 200% of the poverty level) is higher than the regional average of 21.4% from the 2016-2020 American Community Survey 5-Year Estimates. Data shown for the Baltimore region only. Data Source: BMC, 0 HERE 2022, TIGER/Levelt, MTA, U.S. Census, American Community Survey.

Baltimore County Projects in Relation to Low Income & Minority Concentrations



Pri	oject Sponsor: Baltimore County	
1	Dogwood Road Bridge No. B-0072 Over Dogwood Run	13-0001-13
2	Mohrs Lane Bridge No. B-0143 over CSX Railroad	13-0803-13
3	Hammonds Ferry Road Bridge No. 8-0100 over CSX Railroad	13-1012-13
4	Piney Grove Road Bridge No. B-0140 over CSX railroad	13-1107-13
5	Peninsula Expressway Bridge No. B-0119 over CSX Railroad	13-1108-13
6	Golden Ring Road Bridge No. 8-0110 over Stemmers Run	13-1208-13
7	Rossville Boulevard Bridge No. B-0132 over Amtrak & Orems Road	13-1701-13

Pik	eject Sponsor; MDOT State Highway Administration	
9	H895: US 40 to MD 144	63-1601-41
10	1-83: Bridge Replacement over Padonia Road	63-1701-13
11	US 40: Bridge Replacements over Little & Big Gunpowder Falls	63-1706-13
12	1-695: 1-70 to MD 43	63-1802-41
13	MD 151MD 1518: Bridge Replacements	63-2001-13
14	1495: Bridge Replacement on Pulty Hill Avenue	63-2002-13
15	1-695: Reconstruction of Interchange at 1-70	63-2201-12
16	1-95/1-695 Interchange Bridge Deck Replacement	63-2202-13
17	US 1: Bridge Replacement over CSX	63-1704-13

EJ TAZs: Low income population (below 200% of poverty level) above regional average of 21.4%

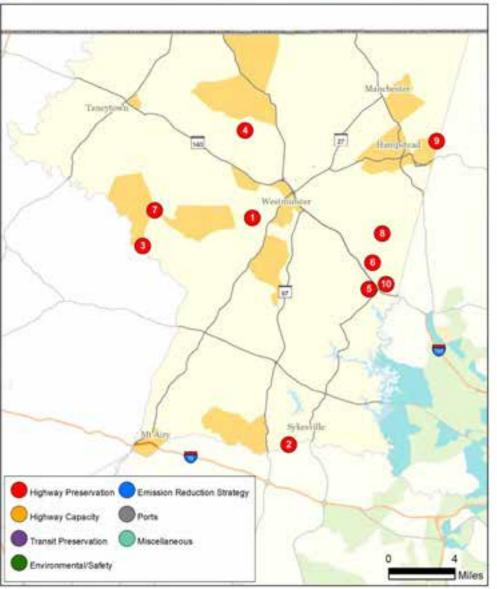
EJ TAZs: Minority population above regional average of 44.2%

EJ TAZs: Minority population & low income population above regional average

Non EJ TAZs: Minority population & low income population below regional average

Transportation Analysis Zones (2020) show where the population that is non-white or Hispanic is higher than the regional average of 44.2% and the low income population (selow 200% of the poverty level) is higher than the regional average of 21.4% from the 2016-2020 American Community Survey 5-Year Estimates. Data shown for the Battimore region only. Data Source: SMC. G HERE: 2022, TIGERULine8, MTA, U.S. Census, American Community Survey.

Carroll County Projects in Relation to Low Income & Minority Concentrations



Pro	eject Sponsor: Carroll County	
1	Stone Chapel Road Bridge over Little Pipe Creek	14-1103-13
2	Gaither Road Bridge over South Brench Patapaco River	14-1602-13
3	McKinstrys Mill Road Bridge over Sam's Creek	14-1603-13
4	Hughes Shop Road Bridge over Bear Branch	14-1802-13
5	Old Kays Mill Road Culvert over Beaver Run	14-2101-13
6	Brown Road Culvert over Roaring Run	14-2102-13
7	McKinstrye Mit Road over Little Pipe Creek	14-2103-13
8	Patapsco Road Bridge over East Branch Patapsco River	14-2201-13
9	Upper Beckleysville Road Bridge over Murphy Run	14-2202-13
Pro	eject Sponsor: MDOT State Highway Administration	
10	MD 91. Bridge Replacements over North Branch of Patenaco River and MD Midland Railroad	64-2201-13

EJ TAZs: Low income population (below 200% of poverty level) above regional average of 21.4% EJ TAZs: Minority population

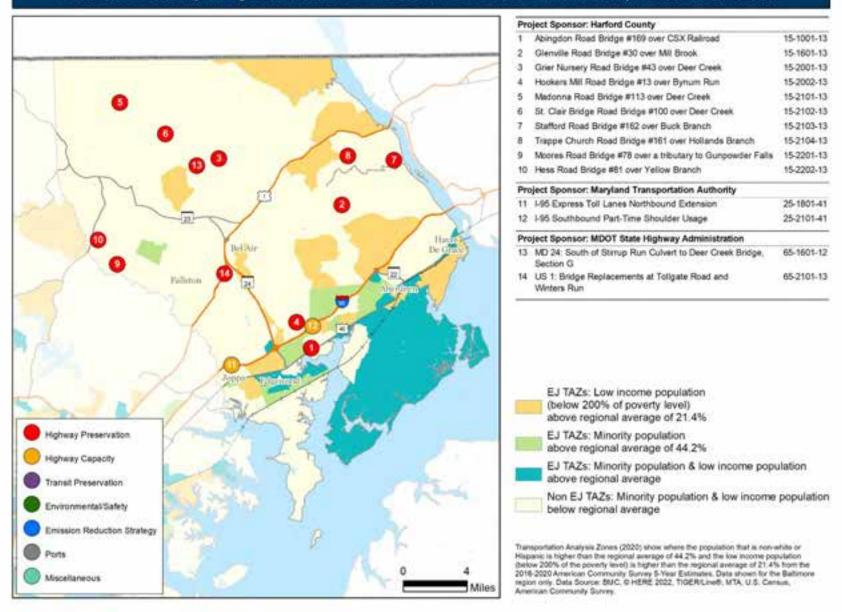
EJ TAZs: Minority population above regional average of 44.2%

EJ TAZs: Minority population & low income population above regional average

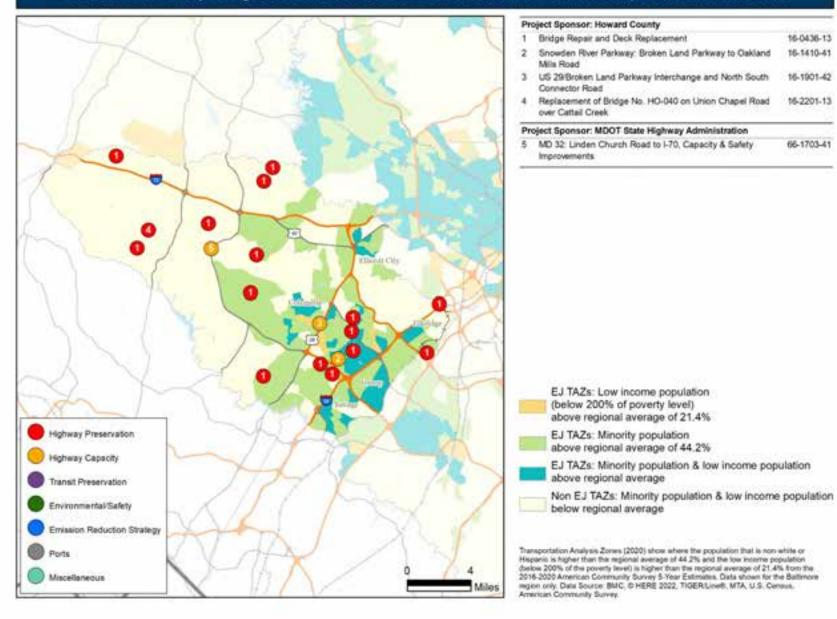
Non EJ TAZs: Minority population & low income population below regional average

Transportation Analysis Zomes (2020) show where the population that is non-white or Hispanic is higher than the regional average of 44.2% and the tow income population (below 200% of the poverty level) is higher than the regional average of 21.4% Non-the 2016-2020 American Community Survey 5-Year Estimates. Data shown for the Baltimore region only. Data Source: BMC, O HERE 2022, TIGER/Limst, MTA, U.S. Gensus, American Community Survey.

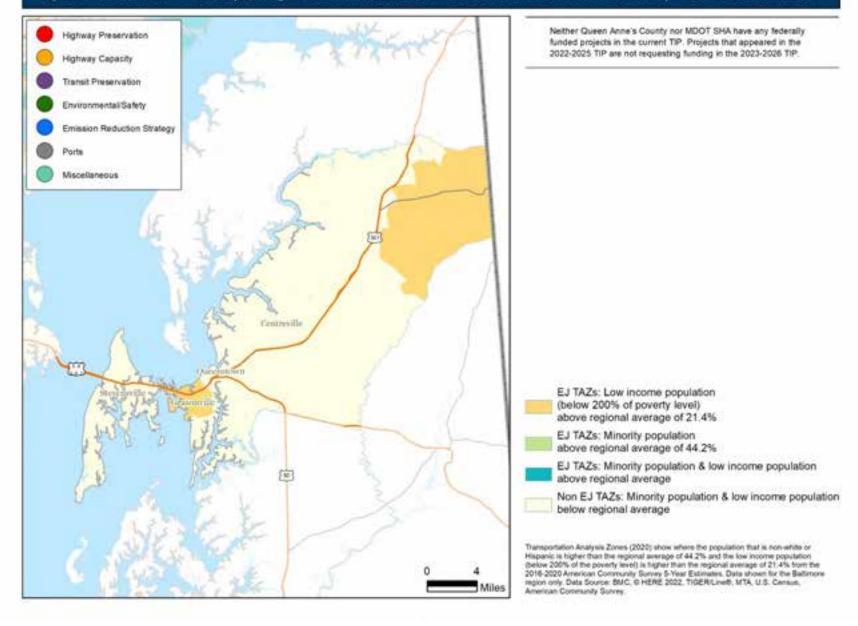
Harford County Projects in Relation to Low Income & Minority Concentrations



Howard County Projects in Relation to Low Income & Minority Concentrations



Queen Anne's County Projects in Relation to Low Income & Minority Concentrations



B. Detailed Project Listing

Anne Arundel County	106
Baltimore City	129
Baltimore County	19 ⁻
Carroll County	207
Harford County	227
Howard County	249
Maryland Transportation Authority	257
Maryland Port Administration	265
Maryland Transit Administration – Transit	271
Maryland Transit Administration – Commuter Rail	308
Office of the Secretary	317
State Highway Administration	



Hanover Road Corridor Improvement

TIP ID 11-1801-42 Year of Operation TBD

Agency Anne Arundel County Project Type New or extended roadways

Project Category Highway Capacity Functional Class Other Principal Arterial

Conformity Status Exempt Physical Data 0.7 miles

CIP or CTP ID(s) H566700 (CIP) & AA372-11 (CTP) **Est. Total Cost** \$25,700,000

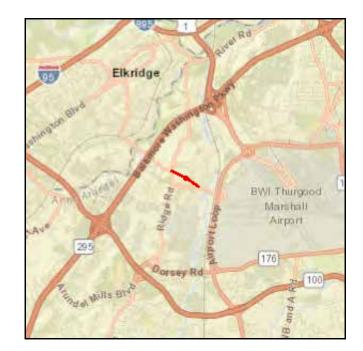
Description:

This project is to provide design and right-of-way acquisition of a section of Hanover Road on a new alignment between Ridge Road and New Ridge Road in Hanover. Project limits increased to accommodate vertical alignment adjustments which accounts for the cost increase from \$12.2 million to \$25.7 million.

Engineering funds were programmed in FY 2017. The estimated total cost includes estimated funding to complete design and right-of-way acquisition of this project. No schedule or funding for construction has been determined.

Justification:

This project is a breakout project from the MD 295 Project Planning Study that has a signed Finding of No Significant Impacts (FONSI).



Connection to Long-Range Transportation Planning Goals:

4. Increase Mobility

7.E Promote Prosperity and Economic Opportunity -- Improve access to existing communities and regional generators of economic activity.

Page 106 of 514 2023-2026



Highway Capacity

Hanover Road Corridor Improvement

(Funding in Thousands)

Other

Phase	FY 2023 Federal Funds	FY 2023 Matching Funds	FY 2024 Federal Funds	FY 2024 Matching Funds	FY 2025 Federal Funds	FY 2025 Matching Funds	FY 2026 Federal Funds	FY 2026 Matching Funds	Total Four-Year Funding Request
CON	\$0	\$0	\$0	\$0	\$0	\$0	\$0	\$0	\$0
ОТН	\$0	\$0	\$0	\$0	\$0	\$0	\$0	\$0	\$0
ENG	\$0	\$0	\$0	\$0	\$0	\$0	\$0	\$0	\$0
PL	\$0	\$0	\$0	\$0	\$0	\$0	\$0	\$0	\$0
ROW	\$0	\$11,600	\$0	\$0	\$0	\$0	\$0	\$0	\$11,600
Subtotal	\$0	\$11,600	\$0	\$0	\$0	\$0	\$0	\$0	\$11,600
			1						
Total	\$0	\$11,600	\$0	\$0	\$0	\$0	\$0	\$0	\$11,600

Page 107 of 514 2023-2026

Highway Preservation

Furnace Avenue Bridge over Deep Run

TIP ID 11-1103-13 **Year of Operation** 2026

Agency Anne Arundel County Project Type Bridge repair/deck replacement

Project Category Highway Preservation Functional Class Minor Collector

Conformity Status Exempt Physical Data 2 to 2 lanes

CIP or CTP ID(s) H535200 (CIP) **Est. Total Cost** \$5,280,000

Description:

This project will reconstruct the existing bridge to correct existing deficiencies, a substandard approach road and bridge deck geometry. Five foot shoulders are planned on both sides of the road. No sidewalks will be included as part of this project.

FY 2023 engineering funds will complete preliminary design through NEPA and FY 2024 engineering funds will complete final design.

Justification:

The bridge is functionally obsolete and load restricted. The bridge is rated in fair condition.

Fabridge Eldridge Eldridge Annual State of the State o

Connection to Long-Range Transportation Planning Goals:

1.C Improve System Safety -- Eliminate hazardous or substandard conditions.

2.A Improve and Maintain the Existing Infrastructure -- Improve the condition of roadway systems (pavement, bridges, tunnels).

Page 108 of 514 2023-2026

Highway Preservation

Furnace Avenue Bridge over Deep Run

(Funding in Thousands)

Surface Transportation Block Grant Program

Phase	FY 2023 Federal Funds	FY 2023 Matching Funds	FY 2024 Federal Funds	FY 2024 Matching Funds	FY 2025 Federal Funds	FY 2025 Matching Funds	FY 2026 Federal Funds	FY 2026 Matching Funds	Total Four-Year Funding Request
CON	\$0	\$0	\$0	\$0	\$0	\$0	\$0	\$0	\$0
ОТН	\$0	\$0	\$0	\$0	\$0	\$0	\$0	\$0	\$0
ENG	\$505	\$126	\$480	\$120	\$0	\$0	\$0	\$0	\$1,231
PL	\$0	\$0	\$0	\$0	\$0	\$0	\$0	\$0	\$0
ROW	\$0	\$0	\$0	\$191	\$0	\$0	\$0	\$0	\$191
Subtotal	\$505	\$126	\$480	\$311	\$0	\$0	\$0	\$0	\$1,422
			1						
Total	\$505	\$126	\$480	\$311	\$0	\$0	\$0	\$0	\$1,422

Page 109 of 514 2023-2026

Highway Preservation

Harwood Road Bridge over Stocketts Run

TIP ID 11-1208-13 **Year of Operation** 2023

Agency Anne Arundel County Project Type Bridge repair/deck replacement

Project Category Highway Preservation Functional Class Minor Collector

Conformity Status Exempt Physical Data 2 to 2 lanes

CIP or CTP ID(s) H535100 **Est. Total Cost** \$4,275,000

Description:

This project will replace the existing bridge over Stocketts Run. Three foot shoulders are planned on both sides of the road.

Engineering funds were included in the FY 2014-2017 TIP. FY 2023 funds are to complete construction.

Justification:

This project will correct existing bridge deficiencies, geometry, and substandard approach. The bridge is functionally obsolete, load restricted, and is rated in poor condition.

Land Market

Connection to Long-Range Transportation Planning Goals:

1.C Improve System Safety -- Eliminate hazardous or substandard conditions.

2.A Improve and Maintain the Existing Infrastructure -- Improve the condition of roadway systems (pavement, bridges, tunnels).

Page 110 of 514 2023-2026



Highway Preservation

Harwood Road Bridge over Stocketts Run

(Funding in Thousands)

Surface Transportation Block Grant Program

Phase	FY 2023 Federal Funds	FY 2023 Matching Funds	FY 2024 Federal Funds	FY 2024 Matching Funds	FY 2025 Federal Funds	FY 2025 Matching Funds	FY 2026 Federal Funds	FY 2026 Matching Funds	Total Four-Year Funding Request
CON	\$2,000	\$883	\$0	\$0	\$0	\$0	\$0	\$0	\$2,883
ОТН	\$0	\$0	\$0	\$0	\$0	\$0	\$0	\$0	\$0
ENG	\$200	\$50	\$0	\$0	\$0	\$0	\$0	\$0	\$250
PL	\$0	\$0	\$0	\$0	\$0	\$0	\$0	\$0	\$0
ROW	\$0	\$0	\$0	\$0	\$0	\$0	\$0	\$0	\$0
Subtotal	\$2,200	\$933	\$0	\$0	\$0	\$0	\$0	\$0	\$3,133
Total	\$2,200	\$933	\$0	\$0	\$0	\$0	\$0	\$0	\$3,133

Page 111 of 514 2023-2026



Magothy Bridge Road Bridge over Magothy River

TIP ID 11-1402-13 **Year of Operation** 2024

Agency Anne Arundel County Project Type Bridge repair/deck replacement

Project Category Highway Preservation Functional Class Minor Arterial

Conformity Status Exempt Physical Data 2 to 2 lanes

CIP or CTP ID(s) H534900 (CIP) **Est. Total Cost** \$6,107,000

Description:

This project will replace the bridge deck and add shoulders to the bridge over the Magothy River. Five foot sidewalks and seven foot shoulders are planned on both sides of the road. The estimated total cost has increased from \$5.117 million to \$6.107 million due to construction cost escalation and permitting requirements.

Engineering funds were first included in a previous TIP. FY 2023 funds are to complete the construction phase.

Justification:

This bridge is functionally obsolete and load restricted. It is currently rated in fair condition.

Connection to Long-Range Transportation Planning Goals:

- 1.C Improve System Safety -- Eliminate hazardous or substandard conditions.
- 2.A Improve and Maintain the Existing Infrastructure -- Improve the condition of roadway systems (pavement, bridges, tunnels).

Page 112 of 514 2023-2026

Highway Preservation

Magothy Bridge Road Bridge over Magothy River

(Funding in Thousands)

Surface Transportation Block Grant Program

Phase	FY 2023 Federal Funds	FY 2023 Matching Funds	FY 2024 Federal Funds	FY 2024 Matching Funds	FY 2025 Federal Funds	FY 2025 Matching Funds	FY 2026 Federal Funds	FY 2026 Matching Funds	Total Four-Year Funding Request
CON	\$3,370	\$1,773	\$0	\$0	\$0	\$0	\$0	\$0	\$5,143
OTH	\$0	\$0	\$0	\$0	\$0	\$0	\$0	\$0	\$0
ENG	\$100	\$25	\$0	\$0	\$0	\$0	\$0	\$0	\$125
PL	\$0	\$0	\$0	\$0	\$0	\$0	\$0	\$0	\$0
ROW	\$0	\$0	\$0	\$0	\$0	\$0	\$0	\$0	\$0
Subtotal	\$3,470	\$1,798	\$0	\$0	\$0	\$0	\$0	\$0	\$5,268
			1						
Total	\$3,470	\$1,798	\$0	\$0	\$0	\$0	\$0	\$0	\$5,268

Page 113 of 514 2023-2026



Highway Preservation

O'Connor Road Bridge over Deep Run

TIP ID 11-1403-13 **Year of Operation** 2026

Agency Anne Arundel County Project Type Bridge repair/deck replacement

Project Category Highway Preservation Functional Class Local

Conformity Status Exempt Physical Data 2 to 2 lanes

CIP or CTP ID(s) H561000 (CIP) **Est. Total Cost** \$8,143,000

Description:

This project will replace the bridge over Deep Run at O'Connor Road. Three foot shoulders are planned on both sides of the road. The estimated total cost has increased from \$6.666 to \$8.143 million due to increases in preliminary engineering costs and refined construction cost estimates.

Engineering funds were first included in the FY 2014-2017 TIP. FY 2023 engineering funds are to complete the final design after NEPA approval.

Justification:

The existing bridge is structurally deficient and is rated in poor condition.

Connection to Long-Range Transportation Planning Goals:

1.C Improve System Safety -- Eliminate hazardous or substandard conditions.

2.A Improve and Maintain the Existing Infrastructure -- Improve the condition of roadway systems (pavement, bridges, tunnels).

Page 114 of 514 2023-2026

Highway Preservation

O'Connor Road Bridge over Deep Run

(Funding in Thousands)

Surface Transportation Block Grant Program

Phase	FY 2023 Federal Funds	FY 2023 Matching Funds	FY 2024 Federal Funds	FY 2024 Matching Funds	FY 2025 Federal Funds	FY 2025 Matching Funds	FY 2026 Federal Funds	FY 2026 Matching Funds	Total Four-Year Funding Request
CON	\$0	\$0	\$5,087	\$1,589	\$0	\$0	\$0	\$0	\$6,676
OTH	\$0	\$0	\$0	\$0	\$0	\$0	\$0	\$0	\$0
ENG	\$800	\$200	\$0	\$0	\$0	\$0	\$0	\$0	\$1,000
PL	\$0	\$0	\$0	\$0	\$0	\$0	\$0	\$0	\$0
ROW	\$0	\$260	\$0	\$0	\$0	\$0	\$0	\$0	\$260
Subtotal	\$800	\$460	\$5,087	\$1,589	\$0	\$0	\$0	\$0	\$7,936
			1						
Total	\$800	\$460	\$5,087	\$1,589	\$0	\$0	\$0	\$0	\$7,936

Page 115 of 514 2023-2026



McKendree Road Culvert over Lyons Creek

TIP ID 11-1601-19 **Year of Operation** 2024

Agency Anne Arundel County Project Type Other

Project Category Highway Preservation Functional Class Minor Collector

Conformity Status Exempt Physical Data 2 to 2 lanes

CIP or CTP ID(s) H566800 **Est. Total Cost** \$2,722,000

Description:

This project is to remove and replace the culvert on McKendree Road over Lyons Creek to correct the structurally deficient condition of the existing multicell culvert. Three foot shoulders are planned on both sides of the road.

Engineering funds were first included in FY 2017. FY 2023 funds are to complete final design. Costs increased from \$1.829 M to \$2.722 M due to revised construction estimates and preliminary engineering.

Justification:

The existing culvert is structurally deficient and is rated in poor condition.

Connection to Long-Range Transportation Planning Goals:

1.C Improve System Safety -- Eliminate hazardous or substandard conditions.

2.A Improve and Maintain the Existing Infrastructure -- Improve the condition of roadway systems (pavement, bridges, tunnels).

Page 116 of 514 2023-2026

Highway Preservation

McKendree Road Culvert over Lyons Creek

(Funding in Thousands)

Surface Transportation Block Grant Program

Phase	FY 2023 Federal Funds	FY 2023 Matching Funds	FY 2024 Federal Funds	FY 2024 Matching Funds	FY 2025 Federal Funds	FY 2025 Matching Funds	FY 2026 Federal Funds	FY 2026 Matching Funds	Total Four-Year Funding Request
CON	\$0	\$0	\$812	\$741	\$0	\$0	\$0	\$0	\$1,553
ОТН	\$0	\$0	\$0	\$0	\$0	\$0	\$0	\$0	\$0
ENG	\$200	\$50	\$0	\$0	\$0	\$0	\$0	\$0	\$250
PL	\$0	\$0	\$0	\$0	\$0	\$0	\$0	\$0	\$0
ROW	\$0	\$22	\$0	\$0	\$0	\$0	\$0	\$0	\$22
Subtotal	\$200	\$72	\$812	\$741	\$0	\$0	\$0	\$0	\$1,825
Total	\$200	\$72	\$812	\$741	\$0	\$0	\$0	\$0	\$1,825

Page 117 of 514 2023-2026

Highway Preservation

Polling House Road Bridge over Rock Branch

TIP ID 11-1602-13 **Year of Operation** 2026

Agency Anne Arundel County Project Type Bridge repair/deck replacement

Project Category Highway Preservation Functional Class Minor Collector

Conformity Status Exempt Physical Data 2 to 2 lanes

CIP or CTP ID(s) H561100 (CIP) **Est. Total Cost** \$2,875,000

Description:

This project will replace the existing bridge along Polling House Road over Rock Branch to correct the deteriorated structure and obsolete deck geometry. Three foot shoulders are planned on both sides of the road. The estimated total cost has increased from \$2.56 million to \$2.875 million as a result of preliminary engineering increases.

Engineering funds through NEPA approval were included in FY 2023.

Justification:

This project will correct the deteriorated structure and obsolete deck geometry of the existing bridge. The bridge is rated in fair condition.

The state of the s

Connection to Long-Range Transportation Planning Goals:

1.C Improve System Safety -- Eliminate hazardous or substandard conditions.

2.A Improve and Maintain the Existing Infrastructure -- Improve the condition of roadway systems (pavement, bridges, tunnels).

Page 118 of 514 2023-2026

Highway Preservation

Polling House Road Bridge over Rock Branch

(Funding in Thousands)

Surface Transportation Block Grant Program

Phase	FY 2023 Federal Funds	FY 2023 Matching Funds	FY 2024 Federal Funds	FY 2024 Matching Funds	FY 2025 Federal Funds	FY 2025 Matching Funds	FY 2026 Federal Funds	FY 2026 Matching Funds	Total Four-Year Funding Request
CON	\$0	\$0	\$0	\$0	\$0	\$0	\$0	\$0	\$0
OTH	\$0	\$0	\$0	\$0	\$0	\$0	\$0	\$0	\$0
ENG	\$760	\$190	\$300	\$75	\$0	\$0	\$0	\$0	\$1,325
PL	\$0	\$0	\$0	\$0	\$0	\$0	\$0	\$0	\$0
ROW	\$0	\$0	\$0	\$50	\$0	\$0	\$0	\$0	\$50
Subtotal	\$760	\$190	\$300	\$125	\$0	\$0	\$0	\$0	\$1,375
			1						
Total	\$760	\$190	\$300	\$125	\$0	\$0	\$0	\$0	\$1,375

Page 119 of 514 2023-2026

Highway Preservation

Hanover Road Bridge over Deep Run

TIP ID 11-2105-13 **Year of Operation** 2026

Agency Anne Arundel County Project Type Bridge repair/deck replacement

Project Category Highway Preservation Functional Class Minor Arterial

Conformity Status Exempt Physical Data 2 to 2 lanes

CIP or CTP ID(s) H580800 (CIP) **Est. Total Cost** \$6,945,000

Description:

This project will replace the existing bridge along Hanover Road over Deep Run due to its deteriorating condition. The width and inclusion of shoulders and sidewalks will be evaluated during engineering. Cost is projected to decrease from \$8.628 M to \$6.945 M due to refined construction estimate.

Justification:

This project will correct the deteriorated structure of the existing bridge. The bridge is rated in fair condition.

Connection to Long-Range Transportation Planning Goals:

1.C Improve System Safety -- Eliminate hazardous or substandard conditions.

2.A Improve and Maintain the Existing Infrastructure -- Improve the condition of roadway systems (pavement, bridges, tunnels).



Page 120 of 514



Highway Preservation

Hanover Road Bridge over Deep Run

(Funding in Thousands)

Surface Transportation Block Grant Program

Phase	FY 2023 Federal Funds	FY 2023 Matching Funds	FY 2024 Federal Funds	FY 2024 Matching Funds	FY 2025 Federal Funds	FY 2025 Matching Funds	FY 2026 Federal Funds	FY 2026 Matching Funds	Total Four-Year Funding Request
CON	\$0	\$0	\$0	\$0	\$0	\$0	\$0	\$0	\$0
ОТН	\$0	\$0	\$0	\$0	\$0	\$0	\$0	\$0	\$0
ENG	\$565	\$142	\$496	\$124	\$0	\$0	\$0	\$0	\$1,327
PL	\$0	\$0	\$0	\$0	\$0	\$0	\$0	\$0	\$0
ROW	\$0	\$0	\$0	\$41	\$0	\$0	\$0	\$0	\$41
Subtotal	\$565	\$142	\$496	\$165	\$0	\$0	\$0	\$0	\$1,368
			1						
Total	\$565	\$142	\$496	\$165	\$0	\$0	\$0	\$0	\$1,368

Page 121 of 514 2023-2026



Conway Road Bridge over Little Patuxent River

TIP ID 11-2106-13 **Year of Operation** 2027

Agency Anne Arundel County Project Type Bridge repair/deck replacement

Project Category Highway Preservation Functional Class Major Collector

Conformity Status Exempt Physical Data 2 to 2 lanes

CIP or CTP ID(s) H580900 (CIP) **Est. Total Cost** \$23,005,000

Description:

This project will replace the existing bridge along Conway Road over the Little Patuxent River due to its deteriorating condition. The width and inclusion of shoulders and sidewalks will be evaluated during engineering.

Justification:

This project will correct the deteriorated structure of the existing bridge. The existing bridge is rated in fair condition.

Tany Cam Late Campaigner of the Campaigner of t

Connection to Long-Range Transportation Planning Goals:

1.C Improve System Safety -- Eliminate hazardous or substandard conditions.

2.A Improve and Maintain the Existing Infrastructure -- Improve the condition of roadway systems (pavement, bridges, tunnels).

Page 122 of 514 2023-2026

Highway Preservation

Conway Road Bridge over Little Patuxent River

(Funding in Thousands)

Surface Transportation Block Grant Program

Phase	FY 2023 Federal Funds	FY 2023 Matching Funds	FY 2024 Federal Funds	FY 2024 Matching Funds	FY 2025 Federal Funds	FY 2025 Matching Funds	FY 2026 Federal Funds	FY 2026 Matching Funds	Total Four-Year Funding Request
CON	\$0	\$0	\$0	\$0	\$0	\$0	\$0	\$0	\$0
ОТН	\$0	\$0	\$0	\$0	\$0	\$0	\$0	\$0	\$0
ENG	\$1,500	\$375	\$0	\$0	\$0	\$0	\$0	\$0	\$1,875
PL	\$0	\$0	\$0	\$0	\$0	\$0	\$0	\$0	\$0
ROW	\$0	\$0	\$0	\$0	\$0	\$0	\$0	\$0	\$0
Subtotal	\$1,500	\$375	\$0	\$0	\$0	\$0	\$0	\$0	\$1,875
Total	\$1,500	\$375	\$0	\$0	\$0	\$0	\$0	\$0	\$1,875

Page 123 of 514 2023-2026



Jacobs Road Bridge over Severn Run

TIP ID 11-2107-13 **Year of Operation** 2027

Agency Anne Arundel County Project Type Bridge repair/deck replacement

Project Category Highway Preservation Functional Class Local

Conformity Status Exempt Physical Data 2 to 2 lanes

CIP or CTP ID(s) H581000 (CIP) **Est. Total Cost** \$10,624,000

Description:

This project will replace the existing bridge along Jacobs Road over Severn Run due to its deteriorating condition. The width and inclusion of shoulders and sidewalks will be evaluated during engineering.

Justification:

This project will correct the deteriorated structure of the existing bridge. The existing bridge is rated in fair condition.

THE Arms (and Marine) and the Control of the Contro

Connection to Long-Range Transportation Planning Goals:

1.C Improve System Safety -- Eliminate hazardous or substandard conditions.

2.A Improve and Maintain the Existing Infrastructure -- Improve the condition of roadway systems (pavement, bridges, tunnels).

Page 124 of 514 2023-2026



Highway Preservation

Jacobs Road Bridge over Severn Run

(Funding in Thousands)

Surface Transportation Block Grant Program

Phase	FY 2023 Federal Funds	FY 2023 Matching Funds	FY 2024 Federal Funds	FY 2024 Matching Funds	FY 2025 Federal Funds	FY 2025 Matching Funds	FY 2026 Federal Funds	FY 2026 Matching Funds	Total Four-Year Funding Request
CON	\$0	\$0	\$0	\$0	\$0	\$0	\$0	\$0	\$0
OTH	\$0	\$0	\$0	\$0	\$0	\$0	\$0	\$0	\$0
ENG	\$728	\$182	\$0	\$0	\$0	\$0	\$0	\$0	\$910
PL	\$0	\$0	\$0	\$0	\$0	\$0	\$0	\$0	\$0
ROW	\$0	\$0	\$0	\$41	\$0	\$0	\$0	\$0	\$41
Subtotal	\$728	\$182	\$0	\$41	\$0	\$0	\$0	\$0	\$951
			1						
Total	\$728	\$182	\$0	\$41	\$0	\$0	\$0	\$0	\$951

Page 125 of 514 2023-2026

Transit Preservation

Parole Transportation Center

TIP ID 11-2101-66 **Year of Operation** 2025

Agency Anne Arundel County Project Type New bus facilities

Project Category Transit Preservation Functional Class NA

Conformity Status Exempt Physical Data NA

CIP or CTP ID(s) H581200 (CIP) **Est. Total Cost** \$15,574,000

Description:

This project will provide a multi-modal transportation center in Parole at the Westfield Annapolis Mall. The facility will serve existing local and regional bus service, but will also be designed as an intermodal hub with possible future connectivity to modes such as bikeshare, carshare, and ridehailing services.

Cost increase from \$14.175 million to \$15.574 million is a result of increased prevailing wage rates and construction escalation.

Justification:

This facility is necessary to handle transfers between local and regional bus service and to allow more docking area to serve both. It will also provide additional amenities for waiting passengers. The project is recommended in the Anne Arundel County General Development Plan with specific recommendations from the recently completed UPWP feasibility study.

Connection to Long-Range Transportation Planning Goals:

- 2.E Improve and Maintain the Existing Infrastructure -- Improve the condition of transit infrastructure and stations/stops.
- 3.G Improve Accessibility -- Improve system connectivity and continuity among modes and across boundaries.
- 5.A Conserve and Enhance the Environment -- Provide alternatives to single-occupant passenger

Page 126 of 514 2023-2026



Transit Preservation

Parole Transportation Center

(Funding in Thousands)

Other

Phase	FY 2023 Federal Funds	FY 2023 Matching Funds	FY 2024 Federal Funds	FY 2024 Matching Funds	FY 2025 Federal Funds	FY 2025 Matching Funds	FY 2026 Federal Funds	FY 2026 Matching Funds	Total Four-Year Funding Request
CON	\$0	\$411	\$0	\$11,604	\$0	\$0	\$0	\$0	\$12,015
OTH	\$0	\$100	\$0	\$0	\$0	\$0	\$0	\$0	\$100
ENG	\$0	\$872	\$0	\$0	\$0	\$0	\$0	\$0	\$872
PL	\$0	\$0	\$0	\$0	\$0	\$0	\$0	\$0	\$0
ROW	\$0	\$2,500	\$0	\$0	\$0	\$0	\$0	\$0	\$2,500
Subtotal	\$0	\$3,883	\$0	\$11,604	\$0	\$0	\$0	\$0	\$15,487

Page 127 of 514 2023-2026



Transit Preservation

Parole Transportation Center

(Funding in Thousands)

Surface Transportation Block Grant Program

Phase	FY 2023 Federal Funds	FY 2023 Matching Funds	FY 2024 Federal Funds	FY 2024 Matching Funds	FY 2025 Federal Funds	FY 2025 Matching Funds	FY 2026 Federal Funds	FY 2026 Matching Funds	Total Four-Year Funding Request
CON	\$0	\$0	\$0	\$0	\$0	\$0	\$0	\$0	\$0
ОТН	\$0	\$0	\$0	\$600	\$0	\$0	\$0	\$0	\$600
ENG	\$0	\$0	\$0	\$0	\$0	\$0	\$0	\$0	\$0
PL	\$0	\$0	\$0	\$0	\$0	\$0	\$0	\$0	\$0
ROW	\$0	\$0	\$0	\$0	\$0	\$0	\$0	\$0	\$0
Subtotal	\$0	\$0	\$0	\$600	\$0	\$0	\$0	\$0	\$600
			1						
Total	\$0	\$3,883	\$0	\$12,204	\$0	\$0	\$0	\$0	\$16,087

Page 128 of 514 2023-2026



Environmental/Safety
National Highway System

Northern Parkway at Falls Road Traffic Safety and Bike Facility Improvements

TIP ID 12-2301-39 **Year of Operation** 2027

Agency Baltimore City Project Type Bicycle/pedestrian facility

Project Category Environmental/Safety Functional Class Other Principal Arterial

Conformity Status Exempt Physical Data 4 lanes to 3; 1.3 miles

CIP or CTP ID(s) 508-156 **Est. Total Cost** \$5,000,000

Description:

This project seeks to construct the following:

1. A protected bicycle facility on Falls Road between Northern Parkway and Coldspring Lane

2. Provide geometric safety improvements at the intersection of Northern Parkway at Falls Road

Justification:

Falls Road is identified as a Main Bike Route in Baltimore City's 2015 Bike Master Plan. This project would provide a protected facility to improve the safety and accessibility for people biking on Falls Road while encouraging slower traffic.

Northern Parkway at Falls road experiences a high number of crashes and is a high volume roadway. Geometric traffic safety improvements at this intersection are projected to decrease the incidence of traffic crashes.

Connection to Long-Range Transportation Planning Goals:

- 1.B Improve System Safety -- Apply safety-related management and operations techniques.
- 1.E Improve System Safety -- Improve safety conditions for pedestrians and bicyclists.
- 2.F Improve and Maintain the Existing Infrastructure -- Improve the condition of pedestrian and bicycle facilities
- 3.E Improve Accessibility -- Provide or improve pedestrian and bicycle facilities that link to activity centers



Page 129 of 514

2023-2026



Environmental/Safety
National Highway System

Northern Parkway at Falls Road Traffic Safety and Bike Facility Improvements

(Funding in Thousands)

Surface Transportation Block Grant Program

Phase	FY 2023 Federal Funds	FY 2023 Matching Funds	FY 2024 Federal Funds	FY 2024 Matching Funds	FY 2025 Federal Funds	FY 2025 Matching Funds	FY 2026 Federal Funds	FY 2026 Matching Funds	Total Four-Year Funding Request
CON	\$0	\$0	\$0	\$0	\$0	\$0	\$2,720	\$680	\$3,400
ОТН	\$0	\$0	\$0	\$0	\$0	\$0	\$0	\$0	\$0
ENG	\$1,280	\$320	\$0	\$0	\$0	\$0	\$0	\$0	\$1,600
PL	\$0	\$0	\$0	\$0	\$0	\$0	\$0	\$0	\$0
ROW	\$0	\$0	\$0	\$0	\$0	\$0	\$0	\$0	\$0
Subtotal	\$1,280	\$320	\$0	\$0	\$0	\$0	\$2,720	\$680	\$5,000
L			ı						
Total	\$1,280	\$320	\$0	\$0	\$0	\$0	\$2,720	\$680	\$5,000

Page 130 of 514 2023-2026



Frederick Avenue ADA Upgrades (Brunswick to S. Pulaski)

TIP ID 12-2303-25 **Year of Operation** 2028

Agency Baltimore City Project Type Bicycle/pedestrian facilities

Project Category Environmental/Safety Functional Class Other Principal Arterial

Conformity Status Exempt Physical Data 4 lanes to 4 lanes; 0.66 miles

CIP or CTP ID(s) 508-157 **Est. Total Cost** \$12,000,000

Description:

Upgrade ADA pedestrian facilities including curb ramps, sidewalks, removal of obstructions to provide compliant ADA access from Brunswick Street to S. Pulaski Street to the transit transfer stops along Frederick Ave.

Justification:

Repairs are necessary to comply with the provisions of the Americans With Disabilities Act, specifically as it relates to access for disabled road users.

W North Ave Edmondson Ave Ave Edmondson Ave Ave Ave Ave

Connection to Long-Range Transportation Planning Goals:

- 1.C Improve System Safety -- Eliminate hazardous or substandard conditions.
- 1.E Improve System Safety -- Improve safety conditions for pedestrians and bicyclists.
- 3.B Improve Accessibility -- Improve ADA-related conditions for pedestrians / transit riders.

Page 131 of 514 2023-2026



Frederick Avenue ADA Upgrades (Brunswick to S. Pulaski)

(Funding in Thousands)

Surface Transportation Block Grant Program

Phase	FY 2023 Federal Funds	FY 2023 Matching Funds	FY 2024 Federal Funds	FY 2024 Matching Funds	FY 2025 Federal Funds	FY 2025 Matching Funds	FY 2026 Federal Funds	FY 2026 Matching Funds	Total Four-Year Funding Request
CON	\$0	\$0	\$0	\$0	\$0	\$0	\$0	\$0	\$0
OTH	\$0	\$0	\$0	\$0	\$0	\$0	\$0	\$0	\$0
ENG	\$0	\$0	\$640	\$160	\$0	\$0	\$0	\$0	\$800
PL	\$0	\$0	\$0	\$0	\$0	\$0	\$0	\$0	\$0
ROW	\$0	\$0	\$0	\$0	\$0	\$0	\$0	\$0	\$0
Subtotal	\$0	\$0	\$640	\$160	\$0	\$0	\$0	\$0	\$800
Total	\$0	\$0	\$640	\$160	\$0	\$0	\$0	\$0	\$800

Page 132 of 514 2023-2026



Citywide Traffic Signals, Intelligent Transportation System and Safety Improvements

TIP ID 12-1218-07 Year of Operation Ongoing

Agency Baltimore City Project Type ITS

Project Category Emission Reduction Strategy Functional Class NA

Conformity Status Exempt Physical Data NA

CIP or CTP ID(s) 512-077, 512-078, 512-080, 512-009 **Est. Total Cost** \$15,500,000

Description:

This project includes signal and traffic improvements citywide which may include but are not limited to: traffic signal system upgrades, ITS and system integration, traffic signal timing optimization, traffic surveillance camera expansion, traffic signal replacements and upgrades, communications equipment including fiber optic, copper and wireless, variable message signs, vehicular and pedestrian detector upgrades, intersection improvements, signs and marking. Projects included in this TIP ID are: 1) CCTV and signal rewiring citywide, 2) installation of fiber optic and copper communications citywide, 3) ITS deployment and upgrades citywide, 4) geometric improvements at multiple intersections, 5) traffic signal reconstruction, and 6) traffic signal timing optimization. Engineering and planning funds for the traffic signal timing optimization project were included in FY 2022.

Justification:

It is necessary to upgrade the aging infrastructure of traffic signals and ITS devices to reduce congestion and delays, distribute traffic volumes through the roadway network, and improve the safety of motorists and pedestrians.

URNING VEHICLES YIELD TO DESTRIANS ONLY NO TURN ON RED 7AM-7PM

Connection to Long-Range Transportation Planning Goals:

- 2.B Improve and Maintain the Existing Infrastructure -- Replace traffic signals and ITS elements.
- 4.D Increase Mobility -- Apply mobility-related management and operations techniques.
- 5.D Conserve and Enhance the Environment -- Reduce greenhouse gas emissions in accordance with state and local sustainability and climate change plans.

Page 133 of 514 2023-2026



Citywide Traffic Signals, Intelligent Transportation System and Safety Improvements

(Funding in Thousands)

Surface Transportation Block Grant Program

Phase	FY 2023 Federal Funds	FY 2023 Matching Funds	FY 2024 Federal Funds	FY 2024 Matching Funds	FY 2025 Federal Funds	FY 2025 Matching Funds	FY 2026 Federal Funds	FY 2026 Matching Funds	Total Four-Year Funding Request
CON	\$9,600	\$2,400	\$0	\$0	\$4,800	\$1,200	\$0	\$0	\$18,000
OTH	\$0	\$0	\$0	\$0	\$0	\$0	\$0	\$0	\$0
ENG	\$0	\$0	\$0	\$0	\$0	\$0	\$0	\$0	\$0
PL	\$0	\$0	\$0	\$0	\$0	\$0	\$0	\$0	\$0
ROW	\$0	\$0	\$0	\$0	\$0	\$0	\$0	\$0	\$0
Subtotal	\$9,600	\$2,400	\$0	\$0	\$4,800	\$1,200	\$0	\$0	\$18,000
			, 1						
Total	\$9,600	\$2,400	\$0	\$0	\$4,800	\$1,200	\$0	\$0	\$18,000

Page 134 of 514 2023-2026



Transportation Management Center Upgrade

TIP ID 12-1701-04 **Year of Operation** 2027

Agency Baltimore City Project Type Traffic engineering

Project Category Emission Reduction Strategy Functional Class NA

Conformity Status Exempt Physical Data NA

CIP or CTP ID(s) 512-005 **Est. Total Cost** \$12,500,000

Description:

This project will upgrade the central computer system or Advance Traffic Management System (ATMS) along with field controllers and integrate the system with controllers and ITS devices to effectively and safely manage traffic. The system may include but is not limited to software, computer hardware, servers, switches and communications equipment. The current ATMS, known as an "i2 System" is more than 15 years old and has been discontinued by the vendor. Replacement with a new system requires a complete upgrade of hardware and software, replacement of field controllers, and installation of communications equipment for field devices. The estimated total cost has increased from \$6.15 million to \$11.65 million due to the addition of 150 field locations to the project.

Justification:

The existing system requires upgrades and expansion for better functioning of the Traffic Management Center.

Connection to Long-Range Transportation Planning Goals:

4.D Increase Mobility -- Apply mobility-related management and operations techniques.

6.C Improve System Security -- Apply security-related management and operations techniques.

Page 135 of 514 2023-2026

Baltimore City

2023 - 2026 Transportation Improvement Program

Emission Reduction Strategy

Transportation Management Center Upgrade

(Funding in Thousands)

Surface Transportation Block Grant Program

Phase	FY 2023 Federal Funds	FY 2023 Matching Funds	FY 2024 Federal Funds	FY 2024 Matching Funds	FY 2025 Federal Funds	FY 2025 Matching Funds	FY 2026 Federal Funds	FY 2026 Matching Funds	Total Four-Year Funding Request
CON	\$4,000	\$1,000	\$0	\$0	\$0	\$0	\$5,600	\$1,400	\$12,000
OTH	\$0	\$0	\$0	\$0	\$0	\$0	\$0	\$0	\$0
ENG	\$0	\$0	\$0	\$500	\$0	\$0	\$0	\$0	\$500
PL	\$0	\$0	\$0	\$0	\$0	\$0	\$0	\$0	\$0
ROW	\$0	\$0	\$0	\$0	\$0	\$0	\$0	\$0	\$0
Subtotal	\$4,000	\$1,000	\$0	\$500	\$0	\$0	\$5,600	\$1,400	\$12,500
			1						
Total	\$4,000	\$1,000	\$0	\$500	\$0	\$0	\$5,600	\$1,400	\$12,500

Page 136 of 514 2023-2026





Greenway Middle Branch Phase 2

TIP ID 12-2102-03 **Year of Operation** 2025

Agency Baltimore City Project Type Bicycle/pedestrian facility

Project Category Emission Reduction Strategy Functional Class Other Principal Arterial

Conformity Status Exempt Physical Data 0.8 miles

CIP or CTP ID(s) 508-126 **Est. Total Cost** \$2,219,000

Description:

The Middle Branch Phase 2 project involves the construction of a 0.8 mile trail as part of the Baltimore Greenway Loop that connects Baltimore City's major parks. The trail will serve both pedestrians and cyclists. The type of facility varies between an off-street shared-use trail and an on-street cycle track. The facility will be two-way through the project limits.

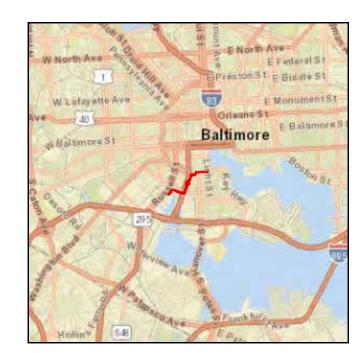
Engineering was funded with a FY 2019 discretionary grant through the Surface Transportation Block Grant program set-aside for Transportation Alternatives.

Justification:

This trail will provide a key connection on the Baltimore Greenway Loop between the Inner Harbor trail/cycle track and the Middle Branch Trail.

Connection to Long-Range Transportation Planning Goals:

- 3.A Improve Accessibility -- Increase transportation alternatives for all segments of the population.
- 3.E Improve Accessibility -- Provide or improve pedestrian and bicycle facilities that link to activity centers and public transit.
- 5.A Conserve and Enhance the Environment -- Provide alternatives to single-occupant passenger vehicles / apply emission reduction technologies.



2023 - 2026 Transportation Improvement Program

Emission Reduction Strategy

Greenway Middle Branch Phase 2

(Funding in Thousands)

Surface Transportation Block Grant Program

Phase	FY 2023 Federal Funds	FY 2023 Matching Funds	FY 2024 Federal Funds	FY 2024 Matching Funds	FY 2025 Federal Funds	FY 2025 Matching Funds	FY 2026 Federal Funds	FY 2026 Matching Funds	Total Four-Year Funding Request
CON	\$0	\$0	\$1,525	\$382	\$0	\$0	\$0	\$0	\$1,907
отн	\$0	\$0	\$0	\$0	\$0	\$0	\$0	\$0	\$0
ENG	\$0	\$0	\$0	\$0	\$0	\$0	\$0	\$0	\$0
PL	\$0	\$0	\$0	\$0	\$0	\$0	\$0	\$0	\$0
ROW	\$0	\$0	\$0	\$0	\$0	\$0	\$0	\$0	\$0
Subtotal	\$0	\$0	\$1,525	\$382	\$0	\$0	\$0	\$0	\$1,907
Total	\$0	\$0	\$1,525	\$382	\$0	\$0	\$0	\$0	\$1,907

Page 138 of 514 2023-2026

Emission Reduction Strategy

Communication Upgrades - Wireless

TIP ID 12-2304-07 **Year of Operation** 2028

Agency Baltimore City Project Type ITS

Project Category Emission Reduction Strategy Functional Class Varies

Conformity Status Exempt Physical Data NA

CIP or CTP ID(s) 512-017 **Est. Total Cost** \$12,500,000

Description:


Rehabilitate and upgrade aging and deteriorated signal & ITS (Intelligent Transportation System) communication network.

Justification:

The majority of the traffic signals in the city are not connected to the central server. This project seeks to provide wireless communications to the traffic signal network so that we can communicate with the individual signals, keep coordination, and make changes to signal operations remotely.

Connection to Long-Range Transportation Planning Goals:

2.B Improve and Maintain the Existing Infrastructure -- Replace traffic signals and ITS elements.



Page 139 of 514 2023-2026

2023 - 2026 Transportation Improvement Program

Emission Reduction Strategy

Communication Upgrades - Wireless

(Funding in Thousands)

Surface Transportation Block Grant Program

Phase	FY 2023 Federal Funds	FY 2023 Matching Funds	FY 2024 Federal Funds	FY 2024 Matching Funds	FY 2025 Federal Funds	FY 2025 Matching Funds	FY 2026 Federal Funds	FY 2026 Matching Funds	Total Four-Year Funding Request
CON	\$0	\$0	\$0	\$0	\$0	\$0	\$0	\$0	\$0
ОТН	\$0	\$0	\$0	\$0	\$0	\$0	\$0	\$0	\$0
ENG	\$0	\$0	\$1,000	\$250	\$0	\$0	\$0	\$0	\$1,250
PL	\$0	\$0	\$0	\$0	\$0	\$0	\$0	\$0	\$0
ROW	\$0	\$0	\$0	\$0	\$0	\$0	\$0	\$0	\$0
Subtotal	\$0	\$0	\$1,000	\$250	\$0	\$0	\$0	\$0	\$1,250
			1						
Total	\$0	\$0	\$1,000	\$250	\$0	\$0	\$0	\$0	\$1,250

Page 140 of 514 2023-2026



Highway Preservation

National Highway System

Perring Parkway Ramp over Herring Run

TIP ID 12-1215-13 **Year of Operation** 2025

Agency Baltimore City Project Type Bridge repair/deck replacement

Project Category Highway Preservation Functional Class Other Principal Arterial

Conformity Status Exempt Physical Data 4 to 4 lanes

CIP or CTP ID(s) 506-760 **Est. Total Cost** \$11,070,000

Description:

This project includes replacement of the Perring Parkway ramp over Herring Run.

Engineering for this project was originally authorized in FY 2016.

Justification:

This deteriorated bridge requires replacement to maintain the safety and function of the roadway network. The existing bridge is in poor condition with a sufficiency rating of 35.0.

Parkville Spillmore Spillmore

Connection to Long-Range Transportation Planning Goals:

1.C Improve System Safety -- Eliminate hazardous or substandard conditions.

2.A Improve and Maintain the Existing Infrastructure -- Improve the condition of roadway systems (pavement, bridges, tunnels).

Page 141 of 514 2023-2026

2023 - 2026 Transportation Improvement Program

Highway Preservation

National Highway System

Perring Parkway Ramp over Herring Run

(Funding in Thousands)

Surface Transportation Block Grant Program

Phase	FY 2023 Federal Funds	FY 2023 Matching Funds	FY 2024 Federal Funds	FY 2024 Matching Funds	FY 2025 Federal Funds	FY 2025 Matching Funds	FY 2026 Federal Funds	FY 2026 Matching Funds	Total Four-Year Funding Request
CON	\$8,000	\$2,000	\$0	\$0	\$0	\$0	\$0	\$0	\$10,000
ОТН	\$0	\$0	\$0	\$0	\$0	\$0	\$0	\$0	\$0
ENG	\$0	\$0	\$0	\$0	\$0	\$0	\$0	\$0	\$0
PL	\$0	\$0	\$0	\$0	\$0	\$0	\$0	\$0	\$0
ROW	\$0	\$0	\$0	\$0	\$0	\$0	\$0	\$0	\$0
Subtotal	\$8,000	\$2,000	\$0	\$0	\$0	\$0	\$0	\$0	\$10,000
			1						
Total	\$8,000	\$2,000	\$0	\$0	\$0	\$0	\$0	\$0	\$10,000

Page 142 of 514 2023-2026



Highway Preservation

Sisson Street Bridge over CSX Railroad

TIP ID 12-1216-13 **Year of Operation** 2024

Agency Baltimore City Project Type Bridge repair/deck replacement

Project Category Highway Preservation Functional Class Minor Collector

Conformity Status Exempt Physical Data 2 to 2 Lanes

CIP or CTP ID(s) 506-766 **Est. Total Cost** \$8,250,000

Description:

The 133-foot long bridge was originally built in 1914 and was rehabilitated in 1950, but severe deterioration is now evident throughout and the structure must be replaced. The existing sidewalks will be replaced with standard SHA and ADA compliant sidewalks.

Engineering funds for this project were authorized in FY 2019.

Justification:

This deteriorated bridge requires replacement to maintain the safety and function of the roadway network. The existing bridge is in poor condition with a sufficiency rating of 41.4. As a result, the bridge was closed to traffic in February 2022.

Control of the first of the fir

Connection to Long-Range Transportation Planning Goals:

1.C Improve System Safety -- Eliminate hazardous or substandard conditions.

2.A Improve and Maintain the Existing Infrastructure -- Improve the condition of roadway systems (pavement, bridges, tunnels).

2.F Improve and Maintain the Existing Infrastructure -- Improve the condition of pedestrian and bicycle facilities.

Page 143 of 514 2023-2026

2023 - 2026 Transportation Improvement Program

Highway Preservation

Sisson Street Bridge over CSX Railroad

(Funding in Thousands)

Surface Transportation Block Grant Program

Phase	FY 2023 Federal Funds	FY 2023 Matching Funds	FY 2024 Federal Funds	FY 2024 Matching Funds	FY 2025 Federal Funds	FY 2025 Matching Funds	FY 2026 Federal Funds	FY 2026 Matching Funds	Total Four-Year Funding Request
CON	\$1,500	\$6,000	\$0	\$0	\$0	\$0	\$0	\$0	\$7,500
ОТН	\$0	\$0	\$0	\$0	\$0	\$0	\$0	\$0	\$0
ENG	\$0	\$0	\$0	\$0	\$0	\$0	\$0	\$0	\$0
PL	\$0	\$0	\$0	\$0	\$0	\$0	\$0	\$0	\$0
ROW	\$0	\$0	\$0	\$0	\$0	\$0	\$0	\$0	\$0
Subtotal	\$1,500	\$6,000	\$0	\$0	\$0	\$0	\$0	\$0	\$7,500
Total	\$1,500	\$6,000	\$0	\$0	\$0	\$0	\$0	\$0	\$7,500

Page 144 of 514 2023-2026



Highway Preservation

National Highway System

Belair Road Complete Streets

TIP ID 12-1404-11 **Year of Operation** 2026

Agency Baltimore City Project Type Road resurfacing/rehabilitation

Project Category Highway Preservation Functional Class Other Principal Arterial

Conformity Status Exempt Physical Data 4 to 4 lanes

CIP or CTP ID(s) 527-008 **Est. Total Cost** \$12,100,000

Description:

Design and construction for street, sidewalk, bike improvements and greening at key nodes on Belair Road, including Frankford Avenue, Erdman Avenue, and Fleetwood Avenue. This project is a major implementation item from the Urban Land Institute Belair Road report and BCDOT traffic study. FY 2022 engineering and FY 2023 construction funds are for Phase II, which includes the intersection of Belair Road and Erdman Avenue. Phase I, which includes the intersection of Belair Road and Frankford Avenue, was completed in February 2021. The year of operation of 2025 reflects the completion of Phase II. Phase III, which includes the intersection of Belair Road and Fleetwood Avenue is not currently funded.

Justification:

Belair Road is a high speed corridor with numerous pedestrian and vehicle collisions. Improvements will improve multi-modal access and safety on the corridor near major retail nodes.

Cohes Spring Lot Coho E cohi Spring Lot Coho E Salri Si E Salri Si E Salri Si E Marumwith Si Coho E Baltimore

Parkville

Connection to Long-Range Transportation Planning Goals:

- 1.E Improve System Safety -- Improve safety conditions for pedestrians and bicyclists.
- 2.F Improve and Maintain the Existing Infrastructure -- Improve the condition of pedestrian and bicycle facilities.
- 3.A Improve Accessibility -- Increase transportation alternatives for all segments of the population.
- 5.A Conserve and Enhance the Environment -- Provide alternatives to single-occupant passenger

Page 145 of 514 2023-2026



Highway Preservation

National Highway System

Belair Road Complete Streets

(Funding in Thousands)

National Highway Performance Program (National Highway System, Interstate Maintenance, Bridge (on-System))

Phase	FY 2023 Federal Funds	FY 2023 Matching Funds	FY 2024 Federal Funds	FY 2024 Matching Funds	FY 2025 Federal Funds	FY 2025 Matching Funds	FY 2026 Federal Funds	FY 2026 Matching Funds	Total Four-Year Funding Request
CON	\$0	\$0	\$6,080	\$1,520	\$0	\$0	\$0	\$0	\$7,600
ОТН	\$0	\$0	\$0	\$0	\$0	\$0	\$0	\$0	\$0
ENG	\$560	\$140	\$0	\$0	\$0	\$0	\$0	\$0	\$700
PL	\$0	\$0	\$0	\$0	\$0	\$0	\$0	\$0	\$0
ROW	\$0	\$0	\$0	\$0	\$0	\$0	\$0	\$0	\$0
Subtotal	\$560	\$140	\$6,080	\$1,520	\$0	\$0	\$0	\$0	\$8,300
Total	\$560	\$140	\$6,080	\$1,520	\$0	\$0	\$0	\$0	\$8,300

Page 146 of 514 2023-2026

Highway Preservation

Orleans Street Bridge over I-83 and City Streets

TIP ID 12-1601-13 **Year of Operation** 2028

Agency Baltimore City Project Type Bridge repair/deck replacement

Project Category Highway Preservation Functional Class Other Principal Arterial

Conformity Status Exempt **Physical Data** 6 to 6 lanes, 1728 feet

CIP or CTP ID(s) 506-006 **Est. Total Cost** \$8,000,000

Description:

This work will include but will not be limited to rehabilitating the deteriorated bridge with structural improvements, cleaning and painting of the steel elements, replacing and reconfiguring the storm drain system and other repairs in order to correct the deteriorated components of the bridge. The sidewalk along the south side of the bridge will remain in place.

Justification:

The project will correct the bridges deteriorated condition and will provide increased structural and traffic safety. The bridge is exhibiting continued deterioration and spalling (when concrete separates from steel reinforcement bars) as well as settlement of the riding surface. The existing bridge is in fair condition with a sufficiency rating of 63.5

The state of the s

Connection to Long-Range Transportation Planning Goals:

- 1.C Improve System Safety -- Eliminate hazardous or substandard conditions.
- 2.A Improve and Maintain the Existing Infrastructure -- Improve the condition of roadway systems (pavement, bridges, tunnels).

Page 147 of 514 2023-2026

2023 - 2026 Transportation Improvement Program

Highway Preservation

Orleans Street Bridge over I-83 and City Streets

(Funding in Thousands)

Surface Transportation Block Grant Program

Phase	FY 2023 Federal Funds	FY 2023 Matching Funds	FY 2024 Federal Funds	FY 2024 Matching Funds	FY 2025 Federal Funds	FY 2025 Matching Funds	FY 2026 Federal Funds	FY 2026 Matching Funds	Total Four-Year Funding Request
CON	\$0	\$0	\$0	\$0	\$0	\$0	\$5,000	\$500	\$5,500
ОТН	\$0	\$0	\$0	\$0	\$0	\$0	\$0	\$0	\$0
ENG	\$512	\$128	\$0	\$0	\$0	\$0	\$0	\$0	\$640
PL	\$0	\$0	\$0	\$0	\$0	\$0	\$0	\$0	\$0
ROW	\$0	\$0	\$0	\$0	\$0	\$0	\$0	\$0	\$0
Subtotal	\$512	\$128	\$0	\$0	\$0	\$0	\$5,000	\$500	\$6,140
Total	\$512	\$128	\$0	\$0	\$0	\$0	\$5,000	\$500	\$6,140

Page 148 of 514 2023-2026



Highway Preservation

Remington Avenue Bridge over Stony Run

TIP ID 12-1602-13 **Year of Operation** 2024

Agency Baltimore City Project Type Bridge repair/deck replacement

Project Category Highway Preservation Functional Class Minor Arterial

Conformity Status Exempt Physical Data 2 to 2 lanes

CIP or CTP ID(s) 506-761 **Est. Total Cost** \$9,900,000

Description:

This work will include but will not be limited to rehabilitating the deteriorating bridge so that it meets current standards. The existing sidewalks will be replaced with standard SHA and ADA compliant sidewalks.

Engineering for this project was authorized in FY 2016.

Justification:

The project will correct the bridges' deteriorated condition and will provide increased structural and traffic safety. The bridge is exhibiting continued deterioration and spalling (when concrete separates from steel reinforcement bars) as well as undermining of the substructure. The existing bridge is in poor condition with a sufficiency rating of 15.3.

Connection to Long-Range Transportation Planning Goals:

- 1.C Improve System Safety -- Eliminate hazardous or substandard conditions.
- 2.A Improve and Maintain the Existing Infrastructure -- Improve the condition of roadway systems (pavement, bridges, tunnels).
- 2.F Improve and Maintain the Existing Infrastructure -- Improve the condition of pedestrian and bicycle facilities.



Page 149 of 514

2023 - 2026 Transportation Improvement Program

Highway Preservation

Remington Avenue Bridge over Stony Run

(Funding in Thousands)

Surface Transportation Block Grant Program

Phase	FY 2023 Federal Funds	FY 2023 Matching Funds	FY 2024 Federal Funds	FY 2024 Matching Funds	FY 2025 Federal Funds	FY 2025 Matching Funds	FY 2026 Federal Funds	FY 2026 Matching Funds	Total Four-Year Funding Request
CON	\$7,200	\$1,800	\$0	\$0	\$0	\$0	\$0	\$0	\$9,000
отн	\$0	\$0	\$0	\$0	\$0	\$0	\$0	\$0	\$0
ENG	\$0	\$0	\$0	\$0	\$0	\$0	\$0	\$0	\$0
PL	\$0	\$0	\$0	\$0	\$0	\$0	\$0	\$0	\$0
ROW	\$0	\$0	\$0	\$0	\$0	\$0	\$0	\$0	\$0
Subtotal	\$7,200	\$1,800	\$0	\$0	\$0	\$0	\$0	\$0	\$9,000
Total	\$7,200	\$1,800	,] \$0	\$0	\$0	\$0	\$0	\$0	\$9,000

Page 150 of 514 2023-2026

Highway Preservation

Radecke Avenue and Sinclair Lane over Moores Run

TIP ID 12-1603-13 **Year of Operation** 2026

Agency Baltimore City Project Type Bridge repair/deck replacement

Project Category Highway Preservation Functional Class Minor Arterial

Conformity Status Exempt Physical Data 2 to 2 lanes

CIP or CTP ID(s) 506-762 **Est. Total Cost** \$10,500,000

Description:

This project includes replacement of the deteriorated bridge on Radecke Avenue with a new structure that will meet current standards. The existing sidewalks will be replaced with standard SHA and ADA compliant sidewalks. Engineering for this bridge was authorized in FY 2019. The project scope has expanded to include rehabilitation of the Sinclair Lane bridge over Moores Run. The existing beams and deck will be removed and replaced. Engineering funds for this bridge were authorized in FY 2021. The total cost increased by \$3.0 million as a result of additional work required on the Sinclair Lane bridge.

The two bridges are in close proximity to each other and will advertise for construction as one project in FY 2024. This will result in less disruption to the community and a greater cost savings to Baltimore City. **Justification:**

This project will correct the deteriorated condition of the bridges and will provide increased structural and traffic safety. The bridges are exhibiting continued deterioration and spalling (when concrete separates from steel reinforcement bars) as well as severe corrosion of the steel beams. The Radecke Avenue bridge is in fair condition with a sufficiency rating of 68.5. The Sinclair Lane Bridge is in poor condition with a sufficiency rating of 84.

Connection to Long-Range Transportation Planning Goals:

1.C Improve System Safety -- Eliminate hazardous or substandard conditions.

2.A Improve and Maintain the Existing Infrastructure -- Improve the condition of roadway systems (pavement, bridges, tunnels).

2.F Improve and Maintain the Existing Infrastructure -- Improve the condition of pedestrian and bicycle facilities.

Page 151 of 514 2023-2026

2023 - 2026 Transportation Improvement Program

Highway Preservation

Radecke Avenue and Sinclair Lane over Moores Run

(Funding in Thousands)

Surface Transportation Block Grant Program

Phase	FY 2023 Federal Funds	FY 2023 Matching Funds	FY 2024 Federal Funds	FY 2024 Matching Funds	FY 2025 Federal Funds	FY 2025 Matching Funds	FY 2026 Federal Funds	FY 2026 Matching Funds	Total Four-Year Funding Request
CON	\$0	\$0	\$0	\$0	\$0	\$0	\$7,200	\$1,800	\$9,000
ОТН	\$0	\$0	\$0	\$0	\$0	\$0	\$0	\$0	\$0
ENG	\$400	\$100	\$0	\$0	\$0	\$0	\$0	\$0	\$500
PL	\$0	\$0	\$0	\$0	\$0	\$0	\$0	\$0	\$0
ROW	\$0	\$0	\$0	\$0	\$0	\$0	\$0	\$0	\$0
Subtotal	\$400	\$100	\$0	\$0	\$0	\$0	\$7,200	\$1,800	\$9,500
Total	\$400	\$100	\$0	\$0	\$0	\$0	\$7,200	\$1,800	\$9,500

Page 152 of 514 2023-2026



2023 - 2026 Transportation Improvement Program

Highway Preservation

National Highway System

I-83 Concrete Deck Mill and Resurface

TIP ID 12-1604-13 **Year of Operation** 2026

Agency Baltimore City Project Type Bridge repair/deck replacement

Project Category Highway Preservation Functional Class Interstate

Conformity Status Exempt Physical Data 6 to 6 lanes

CIP or CTP ID(s) 509-005 **Est. Total Cost** \$16,250,000

Description:

This work will include but will not be limited to rehabilitating the deteriorating concrete decks of the bridges with new wearing surfaces that meet current standards. The limits of this project are between Exit 1 and Exit 10.

Engineering funds for this project were authorized in FY 2020.

Justification:

The project will correct the bridges' deteriorated condition and will provide increased structural and traffic safety. The bridges are exhibiting continued deterioration and spalling (when concrete separates from steel reinforcement bars) of the concrete decks, causing numerous potholes.

Connection to Long-Range Transportation Planning Goals:

1.C Improve System Safety -- Eliminate hazardous or substandard conditions.

2.A Improve and Maintain the Existing Infrastructure -- Improve the condition of roadway systems (pavement, bridges, tunnels).



Page 153 of 514 2023-2026

2023 - 2026 Transportation Improvement Program

Highway Preservation

National Highway System

I-83 Concrete Deck Mill and Resurface

(Funding in Thousands)

Surface Transportation Block Grant Program

Phase	FY 2023 Federal Funds	FY 2023 Matching Funds	FY 2024 Federal Funds	FY 2024 Matching Funds	FY 2025 Federal Funds	FY 2025 Matching Funds	FY 2026 Federal Funds	FY 2026 Matching Funds	Total Four-Year Funding Request
CON	\$0	\$0	\$10,720	\$2,680	\$0	\$0	\$0	\$0	\$13,400
ОТН	\$0	\$0	\$0	\$0	\$0	\$0	\$0	\$0	\$0
ENG	\$0	\$0	\$0	\$0	\$0	\$0	\$0	\$0	\$0
PL	\$0	\$0	\$0	\$0	\$0	\$0	\$0	\$0	\$0
ROW	\$0	\$0	\$0	\$0	\$0	\$0	\$0	\$0	\$0
Subtotal	\$0	\$0	\$10,720	\$2,680	\$0	\$0	\$0	\$0	\$13,400
Total	\$0	\$0	\$10,720	\$2,680	\$0	\$0	\$0	\$0	\$13,400

Page 154 of 514 2023-2026



Highway Preservation

National Highway System

Moravia Road Ramp Bridge over Pulaski Highway

TIP ID 12-1605-13 **Year of Operation** 2029

Agency Baltimore City Project Type Bridge repair/deck replacement

Project Category Highway Preservation Functional Class Other Principal Arterial

Conformity Status Exempt Physical Data 4 to 4 lanes

CIP or CTP ID(s) 508-184 **Est. Total Cost** \$11,200,000

Description:

This work will include but will not be limited to rehabilitating the existing deteriorated bridge with new bridge components that meet current standards. The total cost increased \$5.5 million as a result of additional work needed due to continued deterioration as well as industry cost increases.

Justification:

The project will correct the bridges deteriorated condition and will provide increased structural and traffic safety. The bridge exhibits continued deterioration and spalling (when concrete separates from steel reinforcement bars) as well as settlement of the riding surface. The existing bridge is in poor condition with a sufficiency rating of 65.8.

Appears of the content of the conten

Connection to Long-Range Transportation Planning Goals:

1.C Improve System Safety -- Eliminate hazardous or substandard conditions.

2.A Improve and Maintain the Existing Infrastructure -- Improve the condition of roadway systems (pavement, bridges, tunnels).

Page 155 of 514 2023-2026

2023 - 2026 Transportation Improvement Program

)BRTB

Highway Preservation

National Highway System

Moravia Road Ramp Bridge over Pulaski Highway

(Funding in Thousands)

Surface Transportation Block Grant Program

Phase	FY 2023 Federal Funds	FY 2023 Matching Funds	FY 2024 Federal Funds	FY 2024 Matching Funds	FY 2025 Federal Funds	FY 2025 Matching Funds	FY 2026 Federal Funds	FY 2026 Matching Funds	Total Four-Year Funding Request
CON	\$0	\$0	\$0	\$0	\$0	\$0	\$0	\$0	\$0
OTH	\$0	\$0	\$0	\$0	\$0	\$0	\$0	\$0	\$0
ENG	\$960	\$240	\$0	\$0	\$0	\$0	\$0	\$0	\$1,200
PL	\$0	\$0	\$0	\$0	\$0	\$0	\$0	\$0	\$0
ROW	\$0	\$0	\$0	\$0	\$0	\$0	\$0	\$0	\$0
Subtotal	\$960	\$240	\$0	\$0	\$0	\$0	\$0	\$0	\$1,200
	¢oco.	£240		¢o.	¢o.	f O	¢o.	¢0.	¢4.200
Total	\$960	\$240	\$0	\$0	\$0	\$0	\$0	\$0	\$1,200

Page 156 of 514 2023-2026



Highway Preservation

National Highway System

Monroe Street Ramp over CSX and Russell Street over CSX

TIP ID 12-1801-13 **Year of Operation** 2031

Agency Baltimore City Project Type Bridge repair/deck replacement

Project Category Highway Preservation Functional Class Other Principal Arterial

Conformity Status Exempt Physical Data 2 to 2 lanes, .53 miles

CIP or CTP ID(s) 507-003 **Est. Total Cost** \$31,400,000

Description:

This project will replace the bridges carrying the Monroe Street ramp and Russell Street over CSX (sufficiency ratings of 47.8 and 41.2). This replacement includes full depth concrete pavement replacement as well as water, conduit, and BGE. The Monroe Street ramp bridge carries traffic from the southbound I-95 off ramp onto southbound MD 295. The Russell Street bridge carries traffic northbound and southbound into and out of Baltimore City to MD 295.

Engineering funds for this project were authorized in FY 2012 under TIP ID #12-1030-13 (citywide bridge).

Justification:

The existing bridges are rated in poor condition and warrant replacement. The Monroe Street ramp bridge is geometrically inefficient and has resulted in numerous vehicle accidents. The Russell Street bridge carries over 46,000 vehicles per day and the structure is showing signs of deterioration. Both bridges carry vehicle traffic over CSX freight lines that connect the southeast United States with the northeast U.S. and the Maryland Ports of Baltimore.

Without the second seco

Connection to Long-Range Transportation Planning Goals:

1.C Improve System Safety -- Eliminate hazardous or substandard conditions.

2.A Improve and Maintain the Existing Infrastructure -- Improve the condition of roadway systems (pavement, bridges, tunnels).

Page 157 of 514 2023-2026



Highway Preservation

National Highway System

Monroe Street Ramp over CSX and Russell Street over CSX

(Funding in Thousands)

Surface Transportation Block Grant Program

Phase	FY 2023 Federal Funds	FY 2023 Matching Funds	FY 2024 Federal Funds	FY 2024 Matching Funds	FY 2025 Federal Funds	FY 2025 Matching Funds	FY 2026 Federal Funds	FY 2026 Matching Funds	Total Four-Year Funding Request
CON	\$0	\$0	\$0	\$0	\$23,520	\$5,880	\$0	\$0	\$29,400
ОТН	\$0	\$0	\$0	\$0	\$0	\$0	\$0	\$0	\$0
ENG	\$0	\$0	\$0	\$0	\$0	\$0	\$0	\$0	\$0
PL	\$0	\$0	\$0	\$0	\$0	\$0	\$0	\$0	\$0
ROW	\$0	\$0	\$0	\$0	\$0	\$0	\$0	\$0	\$0
Subtotal	\$0	\$0	\$0	\$0	\$23,520	\$5,880	\$0	\$0	\$29,400
Total	\$0	\$0	\$0	\$0	\$23,520	\$5,880	\$0	\$0	\$29,400

Page 158 of 514 2023-2026

))BRTB

25th Street Rehabilitation from Greenmount Avenue to Kirk Avenue

TIP ID 12-2001-11 **Year of Operation** 2027

Agency Baltimore City Project Type Road resurfacing/rehabilitation

Project Category Highway Preservation Functional Class Minor Arterial

Conformity Status Exempt Physical Data 4 to 4 lanes, 2,050 ft

CIP or CTP ID(s) 508-044 **Est. Total Cost** \$11,900,000

Description:

Roadway rehabilitation work includes concrete roadway slab replacement, concrete type I and type II repair, full depth base repair, milling, paving, ADA compliant sidewalks, pedestrian ramps, crosswalks, drainage improvements, traffic signal replacement, signage, pavement markings, curb and gutter replacement, landscaping, trees, new street lights, and street light fixture upgrades. In addition to roadway rehabilitation, a mixed use trail to accommodate bicycles and pedestrians will be included in the project. Project cost increased \$2.0 million as a result of refined engineers estimates.

Engineering funds for preliminary design were appropriated in FY 2021.

Justification:

Roadways need to be repaired and maintained at this time to halt the type of physical deterioration that jeopardizes the safety of all users and increases maintenance activities. The work will improve road conditions along 25th Street and provide improved accommodations for pedestrians and cyclists.

Ended 1 Section 1 Section 2 Section

Connection to Long-Range Transportation Planning Goals:

- 1.E Improve System Safety -- Improve safety conditions for pedestrians and bicyclists.
- 2.A Improve and Maintain the Existing Infrastructure -- Improve the condition of roadway systems (pavement, bridges, tunnels).
- 3.A Improve Accessibility -- Increase transportation alternatives for all segments of the population.

Page 159 of 514 2023-2026



25th Street Rehabilitation from Greenmount Avenue to Kirk Avenue

(Funding in Thousands)

Surface Transportation Block Grant Program

Phase	FY 2023 Federal Funds	FY 2023 Matching Funds	FY 2024 Federal Funds	FY 2024 Matching Funds	FY 2025 Federal Funds	FY 2025 Matching Funds	FY 2026 Federal Funds	FY 2026 Matching Funds	Total Four-Year Funding Request
CON	\$0	\$0	\$8,000	\$2,000	\$0	\$0	\$0	\$0	\$10,000
ОТН	\$0	\$0	\$0	\$0	\$0	\$0	\$0	\$0	\$0
ENG	\$0	\$0	\$0	\$0	\$0	\$0	\$0	\$0	\$0
PL	\$0	\$0	\$0	\$0	\$0	\$0	\$0	\$0	\$0
ROW	\$0	\$0	\$0	\$0	\$0	\$0	\$0	\$0	\$0
Subtotal	\$0	\$0	\$8,000	\$2,000	\$0	\$0	\$0	\$0	\$10,000
			1						
Total	\$0	\$0	\$8,000	\$2,000	\$0	\$0	\$0	\$0	\$10,000

Page 160 of 514 2023-2026





41st Street over I-83, MTA Light Rail Tracks, and Jones Falls

TIP ID 12-2002-13 **Year of Operation** 2030

Agency Baltimore City Project Type Bridge repair/deck replacement

Project Category Highway Preservation Functional Class Minor Arterial

Conformity Status Exempt Physical Data 4 to 4 lanes, 1,238 ft

CIP or CTP ID(s) 506-010 **Est. Total Cost** \$19,550,000

Description:

The 1,238-foot long bridge was originally built in 1930 and was rehabilitated in 1986, but severe deterioration is now evident throughout and the structure must be evaluated to determine whether the bridge should be rehabilitated or replaced. The estimated total cost of \$19.55 million assumes a bridge rehabilitation, which is substantially less expensive than a replacement. The existing sidewalks will be replaced with standard SHA and ADA compliant sidewalks. The existing lighting system will also be upgraded.

Justification:

The deteriorated bridge requires a rehabilitation or replacement to maintain the safety and function of the roadway network. The existing bridge is in fair condition with a sufficiency rating of 48.7.

The Control of Control

Connection to Long-Range Transportation Planning Goals:

- 1.C Improve System Safety -- Eliminate hazardous or substandard conditions.
- 2.A Improve and Maintain the Existing Infrastructure -- Improve the condition of roadway systems (pavement, bridges, tunnels).
- 2.F Improve and Maintain the Existing Infrastructure -- Improve the condition of pedestrian and bicycle facilities.

Page 161 of 514 2023-2026

2023 - 2026 Transportation Improvement Program

Highway Preservation

41st Street over I-83, MTA Light Rail Tracks, and Jones Falls

(Funding in Thousands)

Surface Transportation Block Grant Program

Phase	FY 2023 Federal Funds	FY 2023 Matching Funds	FY 2024 Federal Funds	FY 2024 Matching Funds	FY 2025 Federal Funds	FY 2025 Matching Funds	FY 2026 Federal Funds	FY 2026 Matching Funds	Total Four-Year Funding Request
CON	\$0	\$0	\$0	\$0	\$14,840	\$3,710	\$0	\$0	\$18,550
ОТН	\$0	\$0	\$0	\$0	\$0	\$0	\$0	\$0	\$0
ENG	\$0	\$0	\$800	\$200	\$0	\$0	\$0	\$0	\$1,000
PL	\$0	\$0	\$0	\$0	\$0	\$0	\$0	\$0	\$0
ROW	\$0	\$0	\$0	\$0	\$0	\$0	\$0	\$0	\$0
Subtotal	\$0	\$0	\$800	\$200	\$14,840	\$3,710	\$0	\$0	\$19,550
			1						
Total	\$0	\$0	\$800	\$200	\$14,840	\$3,710	\$0	\$0	\$19,550

Page 162 of 514 2023-2026

Highway Preservation

Citywide Asset Management

TIP ID 12-2003-19 Year of Operation Ongoing

Agency Baltimore City Project Type Other

Project Category Highway Preservation Functional Class NA

Conformity Status Exempt Physical Data NA

CIP or CTP ID(s) 527-056 **Est. Total Cost** \$2,200,000

Description:

This project is for activities related to the development and implementation of a performance based management program for Baltimore City federal-aid roadways. Local funds will be used for roads that are not federal-aid eligible. These activities will include, but are not limited to data collection, condition assessment, condition index rating for prioritization rankings, road treatments, licensing software and equipment required for risk-based asset management.

Justification:

The key drivers for the implementation of an asset management system are: (1) an aging infrastructure, (2) the need for service improvement at a reduced cost due to declining budgets and (3) an increased demand from the travelling public and communities.

Carroll County Baltimore County Howard County Anne Arundel County

Connection to Long-Range Transportation Planning Goals:

9. Promote Informed Decision Making

Page 163 of 514 2023-2026

2023 - 2026 Transportation Improvement Program

Highway Preservation

Citywide Asset Management

(Funding in Thousands)

Surface Transportation Block Grant Program

Phase	FY 2023 Federal Funds	FY 2023 Matching Funds	FY 2024 Federal Funds	FY 2024 Matching Funds	FY 2025 Federal Funds	FY 2025 Matching Funds	FY 2026 Federal Funds	FY 2026 Matching Funds	Total Four-Year Funding Request
CON	\$0	\$0	\$0	\$0	\$0	\$0	\$0	\$0	\$0
ОТН	\$0	\$0	\$0	\$0	\$0	\$0	\$0	\$0	\$0
ENG	\$0	\$0	\$0	\$0	\$0	\$0	\$0	\$0	\$0
PL	\$384	\$816	\$0	\$0	\$0	\$0	\$320	\$680	\$2,200
ROW	\$0	\$0	\$0	\$0	\$0	\$0	\$0	\$0	\$0
Subtotal	\$384	\$816	\$0	\$0	\$0	\$0	\$320	\$680	\$2,200
Total	\$384	\$816	\$0	\$0	\$0	\$0	\$320	\$680	\$2,200

Page 164 of 514 2023-2026

Highway Preservation

Brehms Lane over Herring Run

TIP ID 12-2005-13 **Year of Operation** 2028

Agency Baltimore City Project Type Bridge repair/deck replacement

Project Category Highway Preservation Functional Class Minor Collector

Conformity Status Exempt **Physical Data** 2 to 2 lanes, 92 ft

CIP or CTP ID(s) 506-011 **Est. Total Cost** \$6,500,000

Description:

The 92-foot long bridge was originally built in 1963, but severe deterioration is now evident throughout and the structure must be replaced. The existing sidewalks will be replaced with standard SHA and ADA compliant sidewalks.

Project was last shown in the 2020-2023 TIP. Total cost has increased as a result of additional work required due to continued deterioration and increased material costs.

Justification:

The deteriorated bridge requires replacement to maintain the safety and function of the roadway network. The existing bridge is in poor condition with a sufficiency rating of 46.3.

Minutes (a) E 2015 & Common St. Minutes (a) E 2015 & Common St.

Connection to Long-Range Transportation Planning Goals:

- 1.C Improve System Safety -- Eliminate hazardous or substandard conditions.
- 2.A Improve and Maintain the Existing Infrastructure -- Improve the condition of roadway systems (pavement, bridges, tunnels).
- 2.F Improve and Maintain the Existing Infrastructure -- Improve the condition of pedestrian and bicycle facilities.

Page 165 of 514 2023-2026

2023 - 2026 Transportation Improvement Program

Highway Preservation

Brehms Lane over Herring Run

(Funding in Thousands)

Surface Transportation Block Grant Program

Phase	FY 2023 Federal Funds	FY 2023 Matching Funds	FY 2024 Federal Funds	FY 2024 Matching Funds	FY 2025 Federal Funds	FY 2025 Matching Funds	FY 2026 Federal Funds	FY 2026 Matching Funds	Total Four-Year Funding Request
CON	\$0	\$0	\$0	\$0	\$0	\$0	\$0	\$0	\$0
OTH	\$0	\$0	\$0	\$0	\$0	\$0	\$0	\$0	\$0
ENG	\$480	\$120	\$0	\$0	\$0	\$0	\$0	\$0	\$600
PL	\$0	\$0	\$0	\$0	\$0	\$0	\$0	\$0	\$0
ROW	\$0	\$0	\$0	\$0	\$0	\$0	\$0	\$0	\$0
Subtotal	\$480	\$120	\$0	\$0	\$0	\$0	\$0	\$0	\$600
			1						
Total	\$480	\$120	\$0	\$0	\$0	\$0	\$0	\$0	\$600

Page 166 of 514 2023-2026





Fremont Avenue Rehabilitation from Lafayette Avenue to Presstman Street

TIP ID 12-2007-11 **Year of Operation** 2025

Agency Baltimore City Project Type Road resurfacing/rehabilitation

Project Category Highway Preservation Functional Class Major Collector

Conformity Status Exempt Physical Data 2 to 2 lanes, 2500 ft

CIP or CTP ID(s) 508-051 **Est. Total Cost** \$9,000,000

Description:

Roadway rehabilitation work includes concrete roadway slab replacement, concrete type I and type II repair, full depth base repair, milling, paving, ADA compliant sidewalks, pedestrian ramps, crosswalks, drainage improvements, traffic signal replacement, signage, pavement markings, curb and gutter replacement, landscaping, trees, new street lights, and street light fixture upgrades. The project will also include pedestrian safety improvements. Engineering funds for preliminary design were appropriated in FY 2021. FY 2022 engineering funds are to complete final design. The estimated total cost has been revised from \$7.07 million to \$7.27 to reflect the actual costs of preliminary design and proposed final design costs.

Justification:

Roadways need to be repaired and maintained at this time to halt the type of physical deterioration that jeopardizes motorist safety and increases maintenance activities. The work will improve road conditions along major routes leading to and from Baltimore and its neighborhoods without increasing roadway capacity and will provide an opportunity to improve walkways and crossings where needed along these routes.

W North Ave E Fe Estressors 51 E Baltimore K Ave

Connection to Long-Range Transportation Planning Goals:

- 1.C Improve System Safety -- Eliminate hazardous or substandard conditions.
- 1.E Improve System Safety -- Improve safety conditions for pedestrians and bicyclists.
- 2.A Improve and Maintain the Existing Infrastructure -- Improve the condition of roadway systems (pavement, bridges, tunnels).

Page 167 of 514 2023-2026



Fremont Avenue Rehabilitation from Lafayette Avenue to Presstman Street

(Funding in Thousands)

Surface Transportation Block Grant Program

Phase	FY 2023 Federal Funds	FY 2023 Matching Funds	FY 2024 Federal Funds	FY 2024 Matching Funds	FY 2025 Federal Funds	FY 2025 Matching Funds	FY 2026 Federal Funds	FY 2026 Matching Funds	Total Four-Year Funding Request
CON	\$0	\$0	\$5,600	\$1,400	\$0	\$0	\$0	\$0	\$7,000
отн	\$0	\$0	\$0	\$0	\$0	\$0	\$0	\$0	\$0
ENG	\$0	\$0	\$0	\$0	\$0	\$0	\$0	\$0	\$0
PL	\$0	\$0	\$0	\$0	\$0	\$0	\$0	\$0	\$0
ROW	\$0	\$0	\$0	\$0	\$0	\$0	\$0	\$0	\$0
Subtotal	\$0	\$0	\$5,600	\$1,400	\$0	\$0	\$0	\$0	\$7,000
Total	\$0	\$0	\$5,600	\$1,400	\$0	\$0	\$0	\$0	\$7,000

Page 168 of 514 2023-2026



Highway Preservation

National Highway System

Hanover Street Over CSX

TIP ID 12-2008-13 **Year of Operation** 2027

Agency Baltimore City Project Type Bridge repair/deck replacement

Project Category Highway Preservation Functional Class Other Principal Arterial

Conformity Status Exempt Physical Data 5 to 5 lanes, 375 ft

CIP or CTP ID(s) 506-519 **Est. Total Cost** \$25,150,000

Description:

The 367-foot long bridge was originally built in 1900 and was rehabilitated in 1975, but severe deterioration is now evident throughout and the structure must be replaced. The existing sidewalks will be replaced with standard SHA and ADA compliant sidewalks.

The total cost has increased \$5.0 million as a result of additional work required due to continued deterioration and increased material costs.

Justification:

The deteriorated bridge requires replacement to maintain the safety and function of the roadway network. The existing bridge is in fair condition with a sufficiency rating of 51.7.

Consider of Consid

Connection to Long-Range Transportation Planning Goals:

1.C Improve System Safety -- Eliminate hazardous or substandard conditions.

2.A Improve and Maintain the Existing Infrastructure -- Improve the condition of roadway systems (pavement, bridges, tunnels).

2.F Improve and Maintain the Existing Infrastructure -- Improve the condition of pedestrian and bicycle facilities.

Page 169 of 514 2023-2026

2023 - 2026 Transportation Improvement Program

Highway Preservation

National Highway System

Hanover Street Over CSX

(Funding in Thousands)

Surface Transportation Block Grant Program

Phase	FY 2023 Federal Funds	FY 2023 Matching Funds	FY 2024 Federal Funds	FY 2024 Matching Funds	FY 2025 Federal Funds	FY 2025 Matching Funds	FY 2026 Federal Funds	FY 2026 Matching Funds	Total Four-Year Funding Request
CON	\$0	\$0	\$0	\$0	\$0	\$0	\$0	\$0	\$0
ОТН	\$0	\$0	\$0	\$0	\$0	\$0	\$0	\$0	\$0
ENG	\$735	\$185	\$0	\$0	\$0	\$0	\$0	\$0	\$920
PL	\$0	\$0	\$0	\$0	\$0	\$0	\$0	\$0	\$0
ROW	\$0	\$0	\$0	\$0	\$0	\$0	\$0	\$0	\$0
Subtotal	\$735	\$185	\$0	\$0	\$0	\$0	\$0	\$0	\$920
Total	\$735	\$185	\$0	\$0	\$0	\$0	\$0	\$0	\$920

Page 170 of 514 2023-2026

Highway Preservation

Howard Street over I-83, CSX, Amtrak, and Jones Falls

TIP ID 12-2009-13 **Year of Operation** 2030

Agency Baltimore City Project Type Bridge repair/deck replacement

Project Category Highway Preservation Functional Class Other Principal Arterial

Conformity Status Exempt Physical Data 5 to 5 lanes, 979 ft

CIP or CTP ID(s) 506-009 **Est. Total Cost** \$49,450,000

Description:

The 979-foot long bridge was originally built in 1938 and was rehabilitated in 1981, but severe deterioration is now evident throughout and the structure must be studied for either rehabilitation or replacement. The estimated total cost of \$49.45 million assumes a bridge replacement, which is substantially more expensive than a rehabilitation. The existing sidewalks will be replaced with standard SHA and ADA compliant sidewalks. The existing lighting system will also be upgraded.

Justification:

The deteriorated bridge requires rehabilitation or replacement to maintain the safety and function of the roadway network. The existing bridge is in poor condition with a sufficiency rating of 44.6.

Connection to Long-Range Transportation Planning Goals:

- 1.C Improve System Safety -- Eliminate hazardous or substandard conditions.
- 2.A Improve and Maintain the Existing Infrastructure -- Improve the condition of roadway systems (pavement, bridges, tunnels).
- 2.F Improve and Maintain the Existing Infrastructure -- Improve the condition of pedestrian and bicycle facilities.



Page 171 of 514

2023 - 2026 Transportation Improvement Program

Highway Preservation

Howard Street over I-83, CSX, Amtrak, and Jones Falls

(Funding in Thousands)

Surface Transportation Block Grant Program

Phase	FY 2023 Federal Funds	FY 2023 Matching Funds	FY 2024 Federal Funds	FY 2024 Matching Funds	FY 2025 Federal Funds	FY 2025 Matching Funds	FY 2026 Federal Funds	FY 2026 Matching Funds	Total Four-Year Funding Request
CON	\$0	\$0	\$0	\$0	\$0	\$0	\$0	\$0	\$0
ОТН	\$0	\$0	\$0	\$0	\$0	\$0	\$0	\$0	\$0
ENG	\$800	\$200	\$0	\$0	\$0	\$0	\$0	\$0	\$1,000
PL	\$0	\$0	\$0	\$0	\$0	\$0	\$0	\$0	\$0
ROW	\$0	\$0	\$0	\$0	\$0	\$0	\$0	\$0	\$0
Subtotal	\$800	\$200	\$0	\$0	\$0	\$0	\$0	\$0	\$1,000
Total	\$800	\$200	\$0	\$0	\$0	\$0	\$0	\$0	\$1,000

Page 172 of 514 2023-2026



Highway Preservation

National Highway System

Madison Street Rehabilitation from North Milton Avenue to Edison Highway

TIP ID 12-2010-11 **Year of Operation** 2025

Agency Baltimore City Project Type Road resurfacing/rehabilitation

Project Category Highway Preservation Functional Class Other Principal Arterial

Conformity Status Exempt **Physical Data** 2 to 2 lanes, 2700 ft

CIP or CTP ID(s) 508-053 **Est. Total Cost** \$9,904,000

Description:

Roadway rehabilitation work includes concrete roadway slab replacement, concrete type I and type II repair, full depth base repair, milling, paving, ADA compliant sidewalks, pedestrian ramps, crosswalks, drainage improvements, traffic signal replacement, signage, pavement markings, curb and gutter replacement, landscaping, trees, new street lights, and street light fixture upgrades. Pedestrian improvements include bump outs for shorter crossings and improved crosswalks/intersections. Engineering funds for preliminary design were appropriated in FY 2021. FY 2022 engineering funds are to complete final design. The estimated total cost has been revised from \$7.624 million to \$9.904 million based on the actual costs of preliminary design, the proposed costs of final design, and an updated construction cost estimate.

Justification:

Roadways need to be repaired and maintained at this time to halt the type of physical deterioration that jeopardizes the safety of all users and increases maintenance activities. The work will improve road conditions along Madison Street and provide improved pedestrian accommodations through shorter crossings.

Connection to Long-Range Transportation Planning Goals:

- 1.C Improve System Safety -- Eliminate hazardous or substandard conditions.
- 1.E Improve System Safety -- Improve safety conditions for pedestrians and bicyclists.
- 2.A Improve and Maintain the Existing Infrastructure -- Improve the condition of roadway systems (pavement, bridges, tunnels).



Page 173 of 514 2023-2026



Highway Preservation

National Highway System

Madison Street Rehabilitation from North Milton Avenue to Edison Highway

(Funding in Thousands)

National Highway Performance Program (National Highway System, Interstate Maintenance, Bridge (on-System))

Phase	FY 2023 Federal Funds	FY 2023 Matching Funds	FY 2024 Federal Funds	FY 2024 Matching Funds	FY 2025 Federal Funds	FY 2025 Matching Funds	FY 2026 Federal Funds	FY 2026 Matching Funds	Total Four-Year Funding Request
CON	\$0	\$0	\$6,800	\$1,700	\$0	\$0	\$0	\$0	\$8,500
ОТН	\$0	\$0	\$0	\$0	\$0	\$0	\$0	\$0	\$0
ENG	\$0	\$0	\$0	\$0	\$0	\$0	\$0	\$0	\$0
PL	\$0	\$0	\$0	\$0	\$0	\$0	\$0	\$0	\$0
ROW	\$0	\$0	\$0	\$0	\$0	\$0	\$0	\$0	\$0
Subtotal	\$0	\$0	\$6,800	\$1,700	\$0	\$0	\$0	\$0	\$8,500
Total	\$0	\$0	\$6,800	\$1,700	\$0	\$0	\$0	\$0	\$8,500

Page 174 of 514 2023-2026

Highway Preservation



2023 - 2026 Transportation Improvement Program

Park Heights Avenue from West Rogers Avenue to Strathmore Avenue

TIP ID 12-2011-11 **Year of Operation** 2027

Agency Baltimore City Project Type Road resurfacing/rehabilitation

Project Category Highway Preservation Functional Class Minor Arterial

Conformity Status Exempt Physical Data 4 to 4 lanes, 4100 ft

CIP or CTP ID(s) 508-046 **Est. Total Cost** \$15,050,000

Description:

Roadway rehabilitation work includes concrete roadway slab replacement, concrete type I and type II repair, full depth base repair, milling, paving, ADA compliant sidewalks, pedestrian ramps, crosswalks, drainage improvements, traffic signal replacement, signage, pavement markings, curb and gutter replacement, landscaping, trees, new street lights, and street light fixture upgrades.

Engineering funds for preliminary design were appropriated in FY 2021. FY 2023 engineering funds are to complete final design.

Justification:

Roadways need to be repaired and maintained at this time to halt the type of physical deterioration that jeopardizes motorist safety and increases maintenance activities. The work will improve road conditions along major routes leading to and from Baltimore and its neighborhoods without increasing roadway capacity. Pedestrian safety improvements will be included in the project.

Pikesville Pikesville 134 134 25

Connection to Long-Range Transportation Planning Goals:

- 1.C Improve System Safety -- Eliminate hazardous or substandard conditions.
- 1.E Improve System Safety -- Improve safety conditions for pedestrians and bicyclists.
- 2.A Improve and Maintain the Existing Infrastructure -- Improve the condition of roadway systems (pavement, bridges, tunnels).

Page 175 of 514 2023-2026



Park Heights Avenue from West Rogers Avenue to Strathmore Avenue

(Funding in Thousands)

Surface Transportation Block Grant Program

Phase	FY 2023 Federal Funds	FY 2023 Matching Funds	FY 2024 Federal Funds	FY 2024 Matching Funds	FY 2025 Federal Funds	FY 2025 Matching Funds	FY 2026 Federal Funds	FY 2026 Matching Funds	Total Four-Year Funding Request
CON	\$0	\$0	\$0	\$0	\$10,920	\$2,730	\$0	\$0	\$13,650
OTH	\$0	\$0	\$0	\$0	\$0	\$0	\$0	\$0	\$0
ENG	\$640	\$160	\$0	\$0	\$0	\$0	\$0	\$0	\$800
PL	\$0	\$0	\$0	\$0	\$0	\$0	\$0	\$0	\$0
ROW	\$0	\$0	\$0	\$0	\$0	\$0	\$0	\$0	\$0
Subtotal	\$640	\$160	\$0	\$0	\$10,920	\$2,730	\$0	\$0	\$14,450
			1						
Total	\$640	\$160	\$0	\$0	\$10,920	\$2,730	\$0	\$0	\$14,450

Page 176 of 514 2023-2026



Highway Preservation

National Highway System

Patapsco Avenue from Magnolia Avenue to Patapsco River Bridge

TIP ID 12-2012-11 **Year of Operation** 2026

Agency Baltimore City Project Type Road resurfacing/rehabilitation

Project Category Highway Preservation Functional Class Other Principal Arterial

Conformity Status Not Exempt **Physical Data** 6 to 4 lanes, 5075 ft

CIP or CTP ID(s) 508-072 **Est. Total Cost** \$15,300,000

Description:

Roadway rehabilitation work includes concrete roadway slab replacement, concrete type I and type II repair, full depth base repair, milling, paving, ADA compliant sidewalks, pedestrian ramps, crosswalks, drainage improvements, traffic signal replacement, signage, pavement markings, curb and gutter replacement, landscaping, trees, new street lights, and street light fixture upgrades. Existing travel lanes on the south side of the road will be converted to a shared use trail.

Engineering funds for preliminary design were appropriated in FY 2021. FY 2023 engineering funds are to complete final design.

Justification:

Roadways need to be repaired and maintained at this time to halt the type of physical deterioration that jeopardizes motorist safety and increases maintenance activities. The work will improve road conditions along major routes leading to and from Baltimore and its neighborhoods without increasing roadway capacity and will provide an opportunity to improve walkways and bicycle access where needed along these routes.

Connection to Long-Range Transportation Planning Goals:

- 2.A Improve and Maintain the Existing Infrastructure -- Improve the condition of roadway systems (pavement, bridges, tunnels).
- 3.A Improve Accessibility -- Increase transportation alternatives for all segments of the population.
- 3.E Improve Accessibility -- Provide or improve pedestrian and bicycle facilities that link to activity centers and public transit.

Page 177 of 514 2023-2026



Highway Preservation

National Highway System

Patapsco Avenue from Magnolia Avenue to Patapsco River Bridge

(Funding in Thousands)

National Highway Performance Program (National Highway System, Interstate Maintenance, Bridge (on-System))

Phase	FY 2023 Federal Funds	FY 2023 Matching Funds	FY 2024 Federal Funds	FY 2024 Matching Funds	FY 2025 Federal Funds	FY 2025 Matching Funds	FY 2026 Federal Funds	FY 2026 Matching Funds	Total Four-Year Funding Request
CON	\$0	\$0	\$0	\$0	\$11,320	\$2,830	\$0	\$0	\$14,150
OTH	\$0	\$0	\$0	\$0	\$0	\$0	\$0	\$0	\$0
ENG	\$640	\$160	\$0	\$0	\$0	\$0	\$0	\$0	\$800
PL	\$0	\$0	\$0	\$0	\$0	\$0	\$0	\$0	\$0
ROW	\$0	\$0	\$0	\$0	\$0	\$0	\$0	\$0	\$0
Subtotal	\$640	\$160	\$0	\$0	\$11,320	\$2,830	\$0	\$0	\$14,950
Total	\$640	\$160	\$0	\$0	\$11,320	\$2,830	\$0	\$0	\$14,950

Page 178 of 514 2023-2026



Highway Preservation

National Highway System

Pennington Avenue Rehabilitation from Birch Street to East Ordnance Road

TIP ID 12-2013-11 **Year of Operation** 2026

Agency Baltimore City Project Type Road resurfacing/rehabilitation

Project Category Highway Preservation Functional Class Other Principal Arterial

Conformity Status Exempt Physical Data 4 to 4 lanes, 3500 ft

CIP or CTP ID(s) 508-056 **Est. Total Cost** \$8,500,000

Description:

Roadway rehabilitation work includes concrete roadway slab replacement, concrete type I and type II repair, full depth base repair, milling, paving, ADA compliant sidewalks, pedestrian ramps, crosswalks, drainage improvements, traffic signal replacement, signage, pavement markings, curb and gutter replacement, landscaping, trees, new street lights, and street light fixture upgrades. ADA compliant sidewalks will be added where there are no existing sidewalks. Engineering funds for preliminary design were appropriated in FY 2021. The total estimated cost has decreased by \$1.4 million due to revised construction costs.

Justification:

This project will bring key streets and intersections into a state of good repair while improving access, safety, and aesthetics

Rest Control of Contro

Connection to Long-Range Transportation Planning Goals:

- 1.C Improve System Safety -- Eliminate hazardous or substandard conditions.
- 2.A Improve and Maintain the Existing Infrastructure -- Improve the condition of roadway systems (pavement, bridges, tunnels).
- 3.B Improve Accessibility -- Improve ADA-related conditions for pedestrians / transit riders.

Page 179 of 514 2023-2026



Highway Preservation

National Highway System

Pennington Avenue Rehabilitation from Birch Street to East Ordnance Road

(Funding in Thousands)

National Highway Performance Program (National Highway System, Interstate Maintenance, Bridge (on-System))

Phase	FY 2023 Federal Funds	FY 2023 Matching Funds	FY 2024 Federal Funds	FY 2024 Matching Funds	FY 2025 Federal Funds	FY 2025 Matching Funds	FY 2026 Federal Funds	FY 2026 Matching Funds	Total Four-Year Funding Request
CON	\$0	\$0	\$6,400	\$1,600	\$0	\$0	\$0	\$0	\$8,000
ОТН	\$0	\$0	\$0	\$0	\$0	\$0	\$0	\$0	\$0
ENG	\$0	\$0	\$0	\$0	\$0	\$0	\$0	\$0	\$0
PL	\$0	\$0	\$0	\$0	\$0	\$0	\$0	\$0	\$0
ROW	\$0	\$0	\$0	\$0	\$0	\$0	\$0	\$0	\$0
Subtotal	\$0	\$0	\$6,400	\$1,600	\$0	\$0	\$0	\$0	\$8,000
-			1						
Total	\$0	\$0	\$6,400	\$1,600	\$0	\$0	\$0	\$0	\$8,000

Page 180 of 514 2023-2026

Highway Preservation

Waterview Avenue over Ramp to 295

TIP ID 12-2015-13 **Year of Operation** 2027

Agency Baltimore City Project Type Bridge repair/deck replacement

Project Category Highway Preservation Functional Class Minor Arterial

Conformity Status Exempt Physical Data 4 to 4 lanes, 75 ft

CIP or CTP ID(s) 506-007 **Est. Total Cost** \$6,000,000

Description:

The 75-foot long bridge was originally built in 1950, but severe deterioration is now evident throughout and the structure must be evaluated to determine whether the bridge should be rehabilitated or replaced. The estimated total cost of \$6 million assumes a bridge replacement, which is substantially more expensive than a rehabilitation. The existing sidewalks will be replaced with standard SHA and ADA compliant sidewalks.

Justification:

The deteriorated bridge requires rehabilitation or replacement to maintain the safety and function of the roadway network. The existing bridge is in poor condition with a sufficiency rating of 53.2.

Baltimore White the state of t

Connection to Long-Range Transportation Planning Goals:

1.C Improve System Safety -- Eliminate hazardous or substandard conditions.

2.A Improve and Maintain the Existing Infrastructure -- Improve the condition of roadway systems (pavement, bridges, tunnels).

2.F Improve and Maintain the Existing Infrastructure -- Improve the condition of pedestrian and bicycle facilities.

Page 181 of 514 2023-2026

Baltimore City

2023 - 2026 Transportation Improvement Program

Highway Preservation

Waterview Avenue over Ramp to 295

(Funding in Thousands)

Surface Transportation Block Grant Program

Phase	FY 2023 Federal Funds	FY 2023 Matching Funds	FY 2024 Federal Funds	FY 2024 Matching Funds	FY 2025 Federal Funds	FY 2025 Matching Funds	FY 2026 Federal Funds	FY 2026 Matching Funds	Total Four-Year Funding Request
CON	\$0	\$0	\$0	\$0	\$2,500	\$250	\$2,500	\$250	\$5,500
ОТН	\$0	\$0	\$0	\$0	\$0	\$0	\$0	\$0	\$0
ENG	\$384	\$96	\$0	\$0	\$0	\$0	\$0	\$0	\$480
PL	\$0	\$0	\$0	\$0	\$0	\$0	\$0	\$0	\$0
ROW	\$0	\$0	\$0	\$0	\$0	\$0	\$0	\$0	\$0
Subtotal	\$384	\$96	\$0	\$0	\$2,500	\$250	\$2,500	\$250	\$5,980
Total	\$384	\$96	\$0	\$0	\$2,500	\$250	\$2,500	\$250	\$5,980

Page 182 of 514 2023-2026



Highway Preservation

National Highway System

Harford Road Bridge Over CSX

TIP ID 12-2106-13 **Year of Operation** 2024

Agency Baltimore City Project Type Bridge repair/deck replacement

Project Category Highway Preservation Functional Class Other Principal Arterial

Conformity Status Exempt Physical Data 4 to 4 Lanes, 100 feet

CIP or CTP ID(s) 506-017 **Est. Total Cost** \$12,500,000

Description:

The 100 foot bridge that carries Harford Road over the CSX tracks is deteriorated and requires replacement. The existing sidewalks will be replaced with standard SHA and ADA compliant sidewalks.

Engineering funds and matching funds for construction are being provided by CSX. Engineering funds were authorized in FY 2019.

Justification:

The deteriorated bridge requires replacement to maintain the safety and function of the roadway network. The existing bridge is in poor condition with a sufficiency rating of 49.6.

Connection to Long-Range Transportation Planning Goals:

- 1.C Improve System Safety -- Eliminate hazardous or substandard conditions.
- 2.A Improve and Maintain the Existing Infrastructure -- Improve the condition of roadway systems (pavement, bridges, tunnels).
- 2.F Improve and Maintain the Existing Infrastructure -- Improve the condition of pedestrian and bicycle facilities.



Page 183 of 514 2023-2026

Baltimore City

2023 - 2026 Transportation Improvement Program

Highway Preservation

National Highway System

Harford Road Bridge Over CSX

(Funding in Thousands)

Surface Transportation Block Grant Program

Phase	FY 2023 Federal Funds	FY 2023 Matching Funds	FY 2024 Federal Funds	FY 2024 Matching Funds	FY 2025 Federal Funds	FY 2025 Matching Funds	FY 2026 Federal Funds	FY 2026 Matching Funds	Total Four-Year Funding Request
CON	\$9,000	\$3,500	\$0	\$0	\$0	\$0	\$0	\$0	\$12,500
OTH	\$0	\$0	\$0	\$0	\$0	\$0	\$0	\$0	\$0
ENG	\$0	\$0	\$0	\$0	\$0	\$0	\$0	\$0	\$0
PL	\$0	\$0	\$0	\$0	\$0	\$0	\$0	\$0	\$0
ROW	\$0	\$0	\$0	\$0	\$0	\$0	\$0	\$0	\$0
Subtotal	\$9,000	\$3,500	\$0	\$0	\$0	\$0	\$0	\$0	\$12,500
			1						
Total	\$9,000	\$3,500	\$0	\$0	\$0	\$0	\$0	\$0	\$12,500

Page 184 of 514 2023-2026



Russell Street Pavement Rehabilitation from Russell Street Viaduct to City Line

TIP ID 12-2302-11 **Year of Operation** 2027

Agency Baltimore City Project Type Facility rehabilitation

Project Category Highway Preservation Functional Class Other Freeway & Expressways

Conformity Status Exempt **Physical Data** 6 lanes to 6 lanes, 2.1 miles

CIP or CTP ID(s) 508-056 **Est. Total Cost** \$5,400,000

Description:

Roadway rehabilitation work includes concrete roadway slab replacement, concrete type I and type II repair, full depth base repair, milling, paving, curb and gutter replacement, sidewalk repair, streetlight fixture upgrade, new signage, and pavement marking.

Justification:

Roadways need to be repaired and maintained at this time to halt the type of physical deterioration that jeopardizes motorist safety and increases maintenance activities. This work will improve road conditions along major routes leading to and from Baltimore, improving access and safety.

Connection to Long-Range Transportation Planning Goals:

1.C Improve System Safety -- Eliminate hazardous or substandard conditions.

2.A Improve and Maintain the Existing Infrastructure -- Improve the condition of roadway systems (pavement, bridges, tunnels).



Page 185 of 514 2023-2026



Russell Street Pavement Rehabilitation from Russell Street Viaduct to City Line

(Funding in Thousands)

National Highway Performance Program (National Highway System, Interstate Maintenance, Bridge (on-System))

Phase	FY 2023 Federal Funds	FY 2023 Matching Funds	FY 2024 Federal Funds	FY 2024 Matching Funds	FY 2025 Federal Funds	FY 2025 Matching Funds	FY 2026 Federal Funds	FY 2026 Matching Funds	Total Four-Year Funding Request
CON	\$0	\$0	\$0	\$0	\$4,000	\$1,000	\$0	\$0	\$5,000
OTH	\$0	\$0	\$0	\$0	\$0	\$0	\$0	\$0	\$0
ENG	\$320	\$80	\$0	\$0	\$0	\$0	\$0	\$0	\$400
PL	\$0	\$0	\$0	\$0	\$0	\$0	\$0	\$0	\$0
ROW	\$0	\$0	\$0	\$0	\$0	\$0	\$0	\$0	\$0
Subtotal	\$320	\$80	\$0	\$0	\$4,000	\$1,000	\$0	\$0	\$5,400
			1						
Total	\$320	\$80	\$0	\$0	\$4,000	\$1,000	\$0	\$0	\$5,400

Page 186 of 514 2023-2026



Transit Preservation

National Highway System

RAISE Transit Priority Project

TIP ID 12-2201-64 **Year of Operation** 2025

Agency Baltimore City Project Type Preservation and improvements

Project Category Transit Preservation Functional Class Varies

Conformity Status Exempt Physical Data 10.5 miles of roadways, existing number of lanes maintained

CIP or CTP ID(s) 508-137 **Est. Total Cost** \$51,250,000

Description:

The RAISE Transit Priority Project (Formerly: East-West Priority Corridor) proposes a comprehensive suite of investments that will facilitate more efficient transit trips, improve multi-modal connections, and address existing safety issues. This project applies strategies from the Transit Priority Toolkit to directly address existing challenges in the corridor, offering near-term investments to better connect people to jobs, education, amenities, and leisure activities while the region considers long-term options via the Regional Transit Plan. Planned strategies include dedicated bus lanes, peak only bus lanes, intersection queue jump for buses, transit signal priority, bus stop optimization, accessibility improvements, and bus bulbs. The corridor is currently served by multiple bus routes, including both the CityLink Blue and Orange. The state of Maryland is providing matching funds for this project.

Justification:

Improved bus service between East and West Baltimore will decrease emissions, encourage mode shift, and provide faster more reliable transit options.

Connection to Long-Range Transportation Planning Goals:

3.A Improve Accessibility -- Increase transportation alternatives for all segments of the population.

4. Increase Mobility

7.E Promote Prosperity and Economic Opportunity -- Improve access to existing communities and regional generators of economic activity.



Page 187 of 514 2023-2026

Baltimore City

2023 - 2026 Transportation Improvement Program

Transit Preservation

National Highway System

RAISE Transit Priority Project

(Funding in Thousands)

Rebuilding American Infrastructure with Sustainability and Equity

Phase	FY 2023 Federal Funds	FY 2023 Matching Funds	FY 2024 Federal Funds	FY 2024 Matching Funds	FY 2025 Federal Funds	FY 2025 Matching Funds	FY 2026 Federal Funds	FY 2026 Matching Funds	Total Four-Year Funding Request
CON	\$20,240	\$25,760	\$0	\$0	\$0	\$0	\$0	\$0	\$46,000
OTH	\$0	\$0	\$0	\$0	\$0	\$0	\$0	\$0	\$0
ENG	\$1,760	\$2,240	\$0	\$0	\$0	\$0	\$0	\$0	\$4,000
PL	\$0	\$0	\$0	\$0	\$0	\$0	\$0	\$0	\$0
ROW	\$0	\$0	\$0	\$0	\$0	\$0	\$0	\$0	\$0
Subtotal	\$22,000	\$28,000	\$0	\$0	\$0	\$0	\$0	\$0	\$50,000
	400.000		1	•		•			4=
Total	\$22,000	\$28,000	\$0	\$0	\$0	\$0	\$0	\$0	\$50,000

Page 188 of 514 2023-2026



Miscellaneous

Capital Project Delivery Services

TIP ID 12-1901-99 Year of Operation Ongoing

Agency Baltimore City Project Type Miscellaneous

Project Category Miscellaneous Functional Class NA

Conformity Status Exempt Physical Data NA

CIP or CTP ID(s) 508-378 **Est. Total Cost** \$800,000

Description:

The purpose of this project is to provide the technological and project management improvements needed to support the design and construction phases of CIP projects. The TIP funding will be used for project delivery services of capital federal-aid roadway projects. This program was initiated in FY 2019.

Justification:

The project will provide continued support for the Agency Project Controls and Construction Management Tool (Unifier) and will establish a project management office within the office of the director.

Carroll County Baltimore County Baltimore City Annee Arundel County

Connection to Long-Range Transportation Planning Goals:

9. Promote Informed Decision Making

Page 189 of 514 2023-2026



Miscellaneous

Capital Project Delivery Services

(Funding in Thousands)

Surface Transportation Block Grant Program

Phase	FY 2023 Federal Funds	FY 2023 Matching Funds	FY 2024 Federal Funds	FY 2024 Matching Funds	FY 2025 Federal Funds	FY 2025 Matching Funds	FY 2026 Federal Funds	FY 2026 Matching Funds	Total Four-Year Funding Request
CON	\$0	\$0	\$0	\$0	\$0	\$0	\$0	\$0	\$0
OTH	\$500	\$125	\$0	\$0	\$60	\$15	\$80	\$20	\$800
ENG	\$0	\$0	\$0	\$0	\$0	\$0	\$0	\$0	\$0
PL	\$0	\$0	\$0	\$0	\$0	\$0	\$0	\$0	\$0
ROW	\$0	\$0	\$0	\$0	\$0	\$0	\$0	\$0	\$0
Subtotal	\$500	\$125	\$0	\$0	\$60	\$15	\$80	\$20	\$800
			1						
Total	\$500	\$125	\$0	\$0	\$60	\$15	\$80	\$20	\$800

Page 190 of 514 2023-2026



Dogwood Road Bridge No. B-0072 Over Dogwood Run

TIP ID 13-0001-13 **Year of Operation** 2024

Agency Baltimore County Project Type Bridge repair/deck replacement

Project Category Highway Preservation Functional Class Minor Collector

Conformity Status Exempt Physical Data 2 to 2 Lanes

CIP or CTP ID(s) 207P230 **Est. Total Cost** \$3,225,000

Description:

This project is for the total replacement of the existing bridge. The new structure will carry two traffic lanes and one 3 foot shoulder and one 6 foot shoulder. The year of operation has been delayed from 2023 to 2024 due to delays in right of way acquisition.

Engineering funding was included in the FY 2013 TIP.

Justification:

Bridge No. B-0072 on Dogwood Road is a single span concrete arch structure in overall poor condition per National Bridge Inspection Standards (NBIS) criteria. The deck, superstructure, and substructure are all rated poor according to the NBIS Condition Ratings. The bridge is posted for a 15 ton weight limit and is currently on a yearly inspection cycle. The structure had deteriorated beyond reasonable rehabilitation and is at the end of its service life and in need of total replacement.

Charge and the state of the sta

Connection to Long-Range Transportation Planning Goals:

- 1.C Improve System Safety -- Eliminate hazardous or substandard conditions.
- 2.A Improve and Maintain the Existing Infrastructure -- Improve the condition of roadway systems (pavement, bridges, tunnels).

Page 191 of 514 2023-2026





Dogwood Road Bridge No. B-0072 Over Dogwood Run

(Funding in Thousands)

Surface Transportation Block Grant Program

FY 2023 Federal Funds	FY 2023 Matching Funds	FY 2024 Federal Funds	FY 2024 Matching Funds	FY 2025 Federal Funds	FY 2025 Matching Funds	FY 2026 Federal Funds	FY 2026 Matching Funds	Total Four-Year Funding Request
\$2,320	\$580	\$0	\$0	\$0	\$0	\$0	\$0	\$2,900
\$0	\$0	\$0	\$0	\$0	\$0	\$0	\$0	\$0
\$0	\$0	\$0	\$0	\$0	\$0	\$0	\$0	\$0
\$0	\$0	\$0	\$0	\$0	\$0	\$0	\$0	\$0
\$0	\$0	\$0	\$0	\$0	\$0	\$0	\$0	\$0
\$2,320	\$580	\$0	\$0	\$0	\$0	\$0	\$0	\$2,900
\$2,320	\$580	\$0	\$0	\$0	\$0	\$0	\$0	\$2,900
	Federal Funds \$2,320 \$0 \$0 \$0 \$0 \$0	Federal Funds Matching Funds \$2,320 \$580 \$0 \$0 \$0 \$0 \$0 \$0 \$0 \$0 \$0 \$0 \$0 \$0 \$0 \$0 \$2,320 \$580	Federal Funds Matching Funds Federal Funds \$2,320 \$580 \$0 \$0 \$0 \$0 \$0 \$0 \$0 \$0 \$0 \$0 \$0 \$0 \$0 \$0 \$0 \$0 \$0 \$0 \$0 \$2,320 \$580 \$0	Federal Funds Matching Funds Federal Funds Matching Funds \$2,320 \$580 \$0 \$0 \$0 \$0 \$0 \$0 \$0 \$0 \$0 \$0 \$0 \$0 \$0 \$0 \$0 \$0 \$0 \$0 \$0 \$0 \$0 \$0 \$0 \$0 \$0 \$0 \$2,320 \$580 \$0 \$0	Federal Funds Matching Funds Federal Funds Matching Funds Federal Funds \$2,320 \$580 \$0 \$0 \$0 \$0 \$0 \$0 \$0 \$0 \$0 \$0 \$0 \$0 \$0 \$0 \$0 \$0 \$0 \$0 \$0 \$0 \$0 \$0 \$0 \$0 \$0 \$0 \$0 \$0 \$2,320 \$580 \$0 \$0 \$0	Federal Funds Matching Funds Federal Funds Matching Funds Federal Funds Matching Funds \$2,320 \$580 \$0 \$0 \$0 \$0 \$0 \$0 \$0 \$0 \$0 \$0 \$0 \$0 \$0 \$0 \$0 \$0 \$0 \$0	Federal Funds Matching Funds Federal Funds Matching Funds Federal Funds Matching Funds Federal Funds \$2,320 \$580 \$0 \$0 \$0 \$0 \$0 \$0 \$0 \$0 \$0 \$0 \$0 \$0 \$0 \$0 \$0 \$0 \$0 \$0 \$0 \$0 \$0 \$0 \$0 \$0 \$0 \$0 \$0 \$0 \$0 \$0 \$0 \$0 \$0 \$0 \$0 \$0 \$0 \$0 \$0 \$0 \$0 \$0 \$0 \$0 \$0 \$0 \$0 \$2,320 \$580 \$0 \$0 \$0 \$0 \$0 \$0	Federal Funds Matching Funds Matching Funds Federal Funds Matching Funds Follows \$0 <t< td=""></t<>

Page 192 of 514 2023-2026

Highway Preservation

Mohrs Lane Bridge No. B-0143 over CSX Railroad

TIP ID 13-0803-13 **Year of Operation** 2026

Agency Baltimore County Project Type Bridge repair/deck replacement

Project Category Highway Preservation Functional Class Local

Conformity Status Not Exempt Physical Data 1 to 3 Lanes

CIP or CTP ID(s) 205P376 **Est. Total Cost** \$14,600,000

Description:

This project will construct a new bridge carrying Mohrs Lane over the CSX rail line. The proposed bridge will accommodate 3 lanes of traffic and two 8 foot shoulders. In addition, Mohrs Lane will be widened for approximately 900' on the west approach and 400' on the east approach. The previous bridge was a single lane timber structure owned and maintained by CSX. Due to its deteriorated condition, the previous bridge was closed to traffic in 2007 and removed in 2011.

Engineering funds were included in FY 2013. This project has been delayed due to coordination issues with CSX and right of way acquisition. The total project cost has increased by \$1.7 million as a result of updated engineers estimate and increased bid item costs.

Justification:

This replacement project will re-establish a vital link between MD 7 and US 40 and eventually become part of the overall Campbell Boulevard corridor. This corridor is needed for existing and planned development in this area of eastern Baltimore County.

Nottingham Nottingham Nottingham Nottingham Nottingham

Connection to Long-Range Transportation Planning Goals:

- 1.C Improve System Safety -- Eliminate hazardous or substandard conditions.
- 2.A Improve and Maintain the Existing Infrastructure -- Improve the condition of roadway systems (pavement, bridges, tunnels).
- 2.F Improve and Maintain the Existing Infrastructure -- Improve the condition of pedestrian and bicycle facilities.

Page 193 of 514 2023-2026





Mohrs Lane Bridge No. B-0143 over CSX Railroad

(Funding in Thousands)

Surface Transportation Block Grant Program

Baltimore County

Phase	FY 2023 Federal Funds	FY 2023 Matching Funds	FY 2024 Federal Funds	FY 2024 Matching Funds	FY 2025 Federal Funds	FY 2025 Matching Funds	FY 2026 Federal Funds	FY 2026 Matching Funds	Total Four-Year Funding Request
CON	\$0	\$0	\$11,200	\$2,800	\$0	\$0	\$0	\$0	\$14,000
ОТН	\$0	\$0	\$0	\$0	\$0	\$0	\$0	\$0	\$0
ENG	\$0	\$0	\$0	\$0	\$0	\$0	\$0	\$0	\$0
PL	\$0	\$0	\$0	\$0	\$0	\$0	\$0	\$0	\$0
ROW	\$0	\$0	\$0	\$0	\$0	\$0	\$0	\$0	\$0
Subtotal	\$0	\$0	\$11,200	\$2,800	\$0	\$0	\$0	\$0	\$14,000
Total	\$0	\$0	\$11,200	\$2,800	\$0	\$0	\$0	\$0	\$14,000

Page 194 of 514 2023-2026





Hammonds Ferry Road Bridge No. B-0100 over CSX Railroad

TIP ID 13-1012-13 **Year of Operation** 2024

Agency Baltimore County Project Type Bridge repair/deck replacement

Project Category Highway Preservation Functional Class Minor Arterial

Conformity Status Exempt Physical Data 2 to 2 Lanes

CIP or CTP ID(s) 207P280 **Est. Total Cost** \$6,300,000

Description:

This project includes replacing the deck and superstructure, and rehabilitation of the overall structure. The existing bridge has two 5-foot wide sidewalks and two 6-foot shoulders. The new structure will continue to have 5-foot sidewalks and 6-foot shoulders.

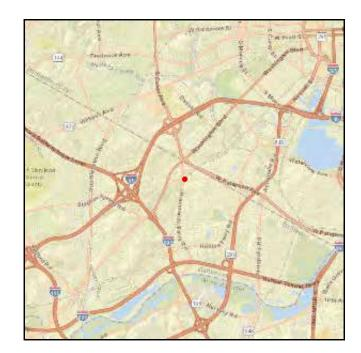
Engineering funds were included in FY 2013. Project cost increase of \$800,000 is a result of updated engineers estimates and increased bid item costs.

Justification:

Bridge No. B-0100 on Hammonds Ferry Road is a two span, steel girder bridge in poor condition per National Bridge Inspection Standard (NBIS) criteria. Remedial repairs have been undertaken to the superstructure as temporary actions. Replacing the superstructure and deck and rehabilitating the substructure will remove the poor rating from the bridge and provide an estimated 50+ years of service life.

Connection to Long-Range Transportation Planning Goals:

- 1.C Improve System Safety -- Eliminate hazardous or substandard conditions.
- 2.A Improve and Maintain the Existing Infrastructure -- Improve the condition of roadway systems (pavement, bridges, tunnels).
- 2.F Improve and Maintain the Existing Infrastructure -- Improve the condition of pedestrian and bicycle facilities.



Page 195 of 514



Baltimore County

2023 - 2026 Transportation Improvement Program

Hammonds Ferry Road Bridge No. B-0100 over CSX Railroad

(Funding in Thousands)

Surface Transportation Block Grant Program

Phase	FY 2023 Federal Funds	FY 2023 Matching Funds	FY 2024 Federal Funds	FY 2024 Matching Funds	FY 2025 Federal Funds	FY 2025 Matching Funds	FY 2026 Federal Funds	FY 2026 Matching Funds	Total Four-Year Funding Request
CON	\$4,640	\$1,160	\$0	\$0	\$0	\$0	\$0	\$0	\$5,800
ОТН	\$0	\$0	\$0	\$0	\$0	\$0	\$0	\$0	\$0
ENG	\$0	\$0	\$0	\$0	\$0	\$0	\$0	\$0	\$0
PL	\$0	\$0	\$0	\$0	\$0	\$0	\$0	\$0	\$0
ROW	\$0	\$0	\$0	\$0	\$0	\$0	\$0	\$0	\$0
Subtotal	\$4,640	\$1,160	\$0	\$0	\$0	\$0	\$0	\$0	\$5,800
Total	\$4,640	\$1,160	\$0	\$0	\$0	\$0	\$0	\$0	\$5,800

Page 196 of 514 2023-2026

Highway Preservation

Piney Grove Road Bridge No. B-0140 over CSX railroad

TIP ID 13-1107-13 **Year of Operation** 2029

Agency Baltimore County Project Type Bridge repair/deck replacement

Project Category Highway Preservation Functional Class Local

Conformity Status Not Exempt Physical Data 1 to 2 Lanes

CIP or CTP ID(s) 207P237 **Est. Total Cost** \$4,000,000

Description:

This project will replace the existing 44' long, 16' wide timber bridge carrying a single lane of traffic over CSX railroad tracks. There are no sidewalks on the approaches or existing bridge, but the need for sidewalks will be evaluated during preliminary design.

CSX currently owns and maintains the bridge. Prior to beginning engineering for this project, ownership will be transferred from CSX to Baltimore County.

Justification:

Bridge No. B-0140 on Piney Grove Road is a three span, timber beam bridge in overall poor condition per National Bridge Inspection Standards (NBIS) criteria. Both the deck and the substructure are rated poor. The bridge is posted for a weight restriction and is on a yearly inspection cycle.

All and the second of the seco

Connection to Long-Range Transportation Planning Goals:

1.C Improve System Safety -- Eliminate hazardous or substandard conditions.

2.A Improve and Maintain the Existing Infrastructure -- Improve the condition of roadway systems (pavement, bridges, tunnels).

Page 197 of 514 2023-2026



Piney Grove Road Bridge No. B-0140 over CSX railroad

(Funding in Thousands)

Surface Transportation Block Grant Program

Phase	FY 2023 Federal Funds	FY 2023 Matching Funds	FY 2024 Federal Funds	FY 2024 Matching Funds	FY 2025 Federal Funds	FY 2025 Matching Funds	FY 2026 Federal Funds	FY 2026 Matching Funds	Total Four-Year Funding Request
CON	\$0	\$0	\$0	\$0	\$0	\$0	\$0	\$0	\$0
OTH	\$0	\$0	\$0	\$0	\$0	\$0	\$0	\$0	\$0
ENG	\$800	\$200	\$0	\$0	\$0	\$0	\$0	\$0	\$1,000
PL	\$0	\$0	\$0	\$0	\$0	\$0	\$0	\$0	\$0
ROW	\$0	\$0	\$0	\$0	\$0	\$0	\$0	\$0	\$0
Subtotal	\$800	\$200	\$0	\$0	\$0	\$0	\$0	\$0	\$1,000
			1						
Total	\$800	\$200	\$0	\$0	\$0	\$0	\$0	\$0	\$1,000

Page 198 of 514 2023-2026



Peninsula Expressway Bridge No. B-0119 over CSX Railroad

TIP ID 13-1108-13 **Year of Operation** 2026

Agency Baltimore County Project Type Bridge repair/deck replacement

Project Category Highway Preservation Functional Class Minor Arterial

Conformity Status Exempt Physical Data 4 to 4 lanes

CIP or CTP ID(s) 207P278 **Est. Total Cost** \$19,000,000

Description:

This project includes rehabilitation or replacement of the dual bridge carrying Peninsula Expressway over CSX railroad tracks. Both structures have 3 foot wide shoulders on both sides. The width of shoulders and need for sidewalks will be evaluated during preliminary design.

Justification:

Bridge No. B-0119 on Peninsula Expressway is a dual (one eastbound, one westbound), three span steel beam bridge in poor condition per National Bridge Inspection Standards (NBIS) criteria. The deck, superstructure, and substructure are all rated poor according to the NBIS Condition Ratings. A pre-design study will be required to determine if the structures should be rehabilitated or totally replaced.

Frank Visit Sparces | Frank | Sparces | Frank | Frank

Connection to Long-Range Transportation Planning Goals:

- 1.C Improve System Safety -- Eliminate hazardous or substandard conditions.
- 2.A Improve and Maintain the Existing Infrastructure -- Improve the condition of roadway systems (pavement, bridges, tunnels).

Page 199 of 514 2023-2026



Peninsula Expressway Bridge No. B-0119 over CSX Railroad

(Funding in Thousands)

Surface Transportation Block Grant Program

Phase	FY 2023 Federal Funds	FY 2023 Matching Funds	FY 2024 Federal Funds	FY 2024 Matching Funds	FY 2025 Federal Funds	FY 2025 Matching Funds	FY 2026 Federal Funds	FY 2026 Matching Funds	Total Four-Year Funding Request
CON	\$0	\$0	\$14,400	\$3,600	\$0	\$0	\$0	\$0	\$18,000
ОТН	\$0	\$0	\$0	\$0	\$0	\$0	\$0	\$0	\$0
ENG	\$800	\$200	\$0	\$0	\$0	\$0	\$0	\$0	\$1,000
PL	\$0	\$0	\$0	\$0	\$0	\$0	\$0	\$0	\$0
ROW	\$0	\$0	\$0	\$0	\$0	\$0	\$0	\$0	\$0
Subtotal	\$800	\$200	\$14,400	\$3,600	\$0	\$0	\$0	\$0	\$19,000
Total	\$800	\$200	\$14,400	\$3,600	\$0	\$0	\$0	\$0	\$19,000

Page 200 of 514 2023-2026



Golden Ring Road Bridge No. B-0110 over Stemmers Run

TIP ID 13-1208-13 **Year of Operation** 2027

Agency Baltimore County Project Type Bridge repair/deck replacement

Project Category Highway Preservation Functional Class Minor Arterial

Conformity Status Exempt Physical Data 2 to 2 Lanes

CIP or CTP ID(s) 207P002 **Est. Total Cost** \$4,200,000

Description:

This project includes replacement of the bridge carrying Golden Ring Road over Stemmers Run. The proposed bridge will have minimum 2 foot shoulders. Shoulder widths and sidewalks will be evaluated during preliminary design. The anticipated cost of the project has been revised (3-2022) to reflect the currently anticipated scope of work (full replacement addressing local flooding issue).

Justification:

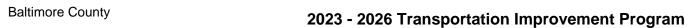
Bridge No. B-0110 on Golden Ring Road is a single span, concrete arch bridge in poor condition per National Bridge Inspection Standards (NBIS) criteria. The superstructure is rated poor per the NBIS condition ratings. The bridge has been closed to traffic due to the deteriorated condition.

Connection to Long-Range Transportation Planning Goals:

- 1.C Improve System Safety -- Eliminate hazardous or substandard conditions.
- 2.A Improve and Maintain the Existing Infrastructure -- Improve the condition of roadway systems (pavement, bridges, tunnels).



Page 201 of 514 2023-2026





Golden Ring Road Bridge No. B-0110 over Stemmers Run

(Funding in Thousands)

Surface Transportation Block Grant Program

Phase	FY 2023 Federal Funds	FY 2023 Matching Funds	FY 2024 Federal Funds	FY 2024 Matching Funds	FY 2025 Federal Funds	FY 2025 Matching Funds	FY 2026 Federal Funds	FY 2026 Matching Funds	Total Four-Year Funding Request
CON	\$0	\$0	\$2,800	\$700	\$0	\$0	\$0	\$0	\$3,500
ОТН	\$0	\$0	\$0	\$0	\$0	\$0	\$0	\$0	\$0
ENG	\$0	\$0	\$0	\$0	\$0	\$0	\$0	\$0	\$0
PL	\$0	\$0	\$0	\$0	\$0	\$0	\$0	\$0	\$0
ROW	\$0	\$0	\$0	\$0	\$0	\$0	\$0	\$0	\$0
Subtotal	\$0	\$0	\$2,800	\$700	\$0	\$0	\$0	\$0	\$3,500
			, ,						
Total	\$0	\$0	\$2,800	\$700	\$0	\$0	\$0	\$0	\$3,500

Page 202 of 514 2023-2026



Rossville Boulevard Bridge No. B-0132 over Amtrak & Orems Road

TIP ID 13-1701-13 **Year of Operation** 2027

Agency Baltimore County Project Type Bridge repair/deck replacement

Project Category Highway Preservation Functional Class Minor Arterial

Conformity Status Exempt Physical Data 4 to 4 lanes

CIP or CTP ID(s) 207P281 **Est. Total Cost** \$5,600,000

Description:

This project includes rehabilitation of the bridge carrying Rossville Boulevard over Amtrak Railroad & Orems Road. The proposed bridge will have 5 foot wide sidewalks along both sides of the deck. Shoulder widths will be evaluated during preliminary design.

Justification:

Bridge No. B-0132 on Rossville Boulevard is a four-span steel beam bridge in poor condition per National Bridge Inspection Standards (NBIS) criteria. The substructure is rated poor per NBIS condition ratings. A preliminary study will be necessary to determine if the existing bridge can be rehabilitated or if a total replacement is necessary.

Rotefule State D St

Connection to Long-Range Transportation Planning Goals:

- 1.C Improve System Safety -- Eliminate hazardous or substandard conditions.
- 2.A Improve and Maintain the Existing Infrastructure -- Improve the condition of roadway systems (pavement, bridges, tunnels).
- 2.F Improve and Maintain the Existing Infrastructure -- Improve the condition of pedestrian and bicycle facilities.

Page 203 of 514 2023-2026



Rossville Boulevard Bridge No. B-0132 over Amtrak & Orems Road

(Funding in Thousands)

Surface Transportation Block Grant Program

Phase	FY 2023 Federal Funds	FY 2023 Matching Funds	FY 2024 Federal Funds	FY 2024 Matching Funds	FY 2025 Federal Funds	FY 2025 Matching Funds	FY 2026 Federal Funds	FY 2026 Matching Funds	Total Four-Year Funding Request
CON	\$0	\$0	\$0	\$0	\$3,840	\$960	\$0	\$0	\$4,800
OTH	\$0	\$0	\$0	\$0	\$0	\$0	\$0	\$0	\$0
ENG	\$640	\$160	\$0	\$0	\$0	\$0	\$0	\$0	\$800
PL	\$0	\$0	\$0	\$0	\$0	\$0	\$0	\$0	\$0
ROW	\$0	\$0	\$0	\$0	\$0	\$0	\$0	\$0	\$0
Subtotal	\$640	\$160	\$0	\$0	\$3,840	\$960	\$0	\$0	\$5,600
			1						
Total	\$640	\$160	\$0	\$0	\$3,840	\$960	\$0	\$0	\$5,600

Page 204 of 514 2023-2026



Bridge Inspection Program

TIP ID 13-8901-14 Year of Operation Ongoing

Agency Baltimore County Project Type Bridge inspections

Project Category Highway Preservation Functional Class NA

Conformity Status Exempt Physical Data NA

CIP or CTP ID(s) Est. Total Cost \$6,300,000

Description:


This project includes countywide inspection of all bridges as federally mandated as well as review of countywide bridge inspection reports.

Justification:

This is a federally mandated federal-aid program requiring routine inspection of all bridges over 20 feet every two years. Interim, post-flood and special inspections, scour evaluations, and load rating investigations are also part of this project.

Connection to Long-Range Transportation Planning Goals:

- 1.C Improve System Safety -- Eliminate hazardous or substandard conditions.
- 2.A Improve and Maintain the Existing Infrastructure -- Improve the condition of roadway systems (pavement, bridges, tunnels).
- 9. Promote Informed Decision Making



Page 205 of 514 2023-2026

Baltimore County

2023 - 2026 Transportation Improvement Program

Highway Preservation

Bridge Inspection Program

(Funding in Thousands)

Surface Transportation Block Grant Program

Phase	FY 2023 Federal Funds	FY 2023 Matching Funds	FY 2024 Federal Funds	FY 2024 Matching Funds	FY 2025 Federal Funds	FY 2025 Matching Funds	FY 2026 Federal Funds	FY 2026 Matching Funds	Total Four-Year Funding Request
CON	\$0	\$0	\$0	\$0	\$0	\$0	\$0	\$0	\$0
отн	\$0	\$0	\$3,100	\$0	\$0	\$0	\$3,200	\$0	\$6,300
ENG	\$0	\$0	\$0	\$0	\$0	\$0	\$0	\$0	\$0
PL	\$0	\$0	\$0	\$0	\$0	\$0	\$0	\$0	\$0
ROW	\$0	\$0	\$0	\$0	\$0	\$0	\$0	\$0	\$0
Subtotal	\$0	\$0	\$3,100	\$0	\$0	\$0	\$3,200	\$0	\$6,300
Total	\$0	\$0	\$3,100	\$0	\$0	\$0	\$3,200	\$0	\$6,300

Page 206 of 514 2023-2026



Stone Chapel Road Bridge over Little Pipe Creek

TIP ID 14-1103-13 **Year of Operation** 2025

Agency Carroll County Project Type Bridge repair/deck replacement

Project Category Highway Preservation Functional Class Minor Collector

Conformity Status Exempt Physical Data 2 to 2 lanes

CIP or CTP ID(s) Est. Total Cost \$1,440,000

Description:

This project includes replacement of the existing bridge to provide efficient access for local truck traffic to MD 31. The bridge geometry and lane configuration will be determined during initial design. The total cost of this project increased from \$922,000 to \$1,440,000 in 2021 due to changing from a bridge rehabilitation to a bridge replacement project.

Engineering funds through the NEPA process were previously authorized. FY 2022 engineering funds are to complete final design.

Justification:

This project will enhance the safety of the county's infrastructure by addressing any functionally obsolete or structurally deficient items. The replacement of this structure will allow for the roadway to carry the current legal loads and the weight limit postings will be eliminated. The existing bridge is rated in fair condition.

Transform and Contract of the State of the S

Connection to Long-Range Transportation Planning Goals:

1.C Improve System Safety -- Eliminate hazardous or substandard conditions.

2.A Improve and Maintain the Existing Infrastructure -- Improve the condition of roadway systems (pavement, bridges, tunnels).

Page 207 of 514 2023-2026

Highway Preservation

Stone Chapel Road Bridge over Little Pipe Creek

(Funding in Thousands)

Surface Transportation Block Grant Program

Phase	FY 2023 Federal Funds	FY 2023 Matching Funds	FY 2024 Federal Funds	FY 2024 Matching Funds	FY 2025 Federal Funds	FY 2025 Matching Funds	FY 2026 Federal Funds	FY 2026 Matching Funds	Total Four-Year Funding Request
CON	\$0	\$0	\$0	\$0	\$712	\$178	\$0	\$0	\$890
ОТН	\$0	\$0	\$0	\$0	\$0	\$0	\$0	\$0	\$0
ENG	\$0	\$0	\$0	\$0	\$0	\$0	\$0	\$0	\$0
PL	\$0	\$0	\$0	\$0	\$0	\$0	\$0	\$0	\$0
ROW	\$0	\$0	\$0	\$0	\$0	\$0	\$0	\$0	\$0
Subtotal	\$0	\$0	\$0	\$0	\$712	\$178	\$0	\$0	\$890
Total	\$0	\$0	\$0	\$0	\$712	\$178	\$0	\$0	\$890

Page 208 of 514 2023-2026



Gaither Road Bridge over South Branch Patapsco River

TIP ID 14-1602-13 **Year of Operation** 2029

Agency Carroll County Project Type Bridge repair/deck replacement

Project Category Highway Preservation Functional Class Minor Collector

Conformity Status Exempt Physical Data 2 to 2 lanes

CIP or CTP ID(s) Est. Total Cost \$2,560,000

Description:

This project includes rehabilitation of the existing bridge with a new superstructure (type TBD) to provide efficient access for local traffic and emergency service vehicles. The bridge geometry and lane configuration will be determined during initial design.

Justification:

The replacement of the superstructure will provide a long-term solution to the issues associated with an Acrow panel structure type. The new structure will address any functionally obsolete or structurally deficient items. The existing bridge is rated in satisfactory condition.

SS Nyheaville (2)

Connection to Long-Range Transportation Planning Goals:

1.C Improve System Safety -- Eliminate hazardous or substandard conditions.

2.A Improve and Maintain the Existing Infrastructure -- Improve the condition of roadway systems (pavement, bridges, tunnels).

Page 209 of 514 2023-2026

Highway Preservation

Gaither Road Bridge over South Branch Patapsco River

(Funding in Thousands)

Surface Transportation Block Grant Program

Phase	FY 2023 Federal Funds	FY 2023 Matching Funds	FY 2024 Federal Funds	FY 2024 Matching Funds	FY 2025 Federal Funds	FY 2025 Matching Funds	FY 2026 Federal Funds	FY 2026 Matching Funds	Total Four-Year Funding Request
CON	\$0	\$0	\$0	\$0	\$0	\$0	\$0	\$0	\$0
ОТН	\$0	\$0	\$0	\$0	\$0	\$0	\$0	\$0	\$0
ENG	\$0	\$0	\$0	\$0	\$371	\$92	\$0	\$0	\$463
PL	\$0	\$0	\$0	\$0	\$0	\$0	\$0	\$0	\$0
ROW	\$0	\$0	\$0	\$0	\$0	\$0	\$0	\$0	\$0
Subtotal	\$0	\$0	\$0	\$0	\$371	\$92	\$0	\$0	\$463
Total	\$0	\$0	\$0	\$0	\$371	\$92	\$0	\$0	\$463

Page 210 of 514 2023-2026



McKinstrys Mill Road Bridge over Sam's Creek

TIP ID 14-1603-13 **Year of Operation** 2025

Agency Carroll County Project Type Bridge repair/deck replacement

Project Category Highway Preservation Functional Class Local

Conformity Status Exempt Physical Data 2 to 2 lanes

CIP or CTP ID(s) Est. Total Cost \$1,465,000

Description:

This project includes replacement of the existing bridge with a new structure (type TBD) to provide efficient access for local traffic and emergency service vehicles. The bridge geometry and lane configuration will be determined during initial design. The estimated total cost has been updated from \$1.147 million to \$1.465 million in 2021 to account for funds approved by FHWA and escalating the construction cost to the anticipated year of construction.

Engineering funds through the NEPA process were previously authorized. FY 2022 engineering funds will complete final design.

Justification:

This project will enhance the safety of the county's infrastructure by addressing any functionally obsolete or structurally deficient items. The replacement of this structure will allow current legal vehicles to cross the structure and weight limit postings will be eliminated. The existing bridge is rated in poor condition.

Union Bridge New Yorks 101

Connection to Long-Range Transportation Planning Goals:

1.C Improve System Safety -- Eliminate hazardous or substandard conditions.

2.A Improve and Maintain the Existing Infrastructure -- Improve the condition of roadway systems (pavement, bridges, tunnels).

Page 211 of 514 2023-2026

Highway Preservation

McKinstrys Mill Road Bridge over Sam's Creek

(Funding in Thousands)

Surface Transportation Block Grant Program

Phase	FY 2023 Federal Funds	FY 2023 Matching Funds	FY 2024 Federal Funds	FY 2024 Matching Funds	FY 2025 Federal Funds	FY 2025 Matching Funds	FY 2026 Federal Funds	FY 2026 Matching Funds	Total Four-Year Funding Request
CON	\$0	\$0	\$0	\$0	\$732	\$183	\$0	\$0	\$915
ОТН	\$0	\$0	\$0	\$0	\$0	\$0	\$0	\$0	\$0
ENG	\$0	\$0	\$0	\$0	\$0	\$0	\$0	\$0	\$0
PL	\$0	\$0	\$0	\$0	\$0	\$0	\$0	\$0	\$0
ROW	\$0	\$0	\$0	\$0	\$0	\$0	\$0	\$0	\$0
Subtotal	\$0	\$0	\$0	\$0	\$732	\$183	\$0	\$0	\$915
Total	\$0	\$0	\$0	\$0	\$732	\$183	\$0	\$0	\$915

Page 212 of 514 2023-2026

Highway Preservation

Hughes Shop Road Bridge over Bear Branch

TIP ID 14-1802-13 **Year of Operation** 2025

Agency Carroll County Project Type Bridge repair/deck replacement

Project Category Highway Preservation Functional Class Local

Conformity Status Exempt Physical Data 2 to 2 lanes

CIP or CTP ID(s) Est. Total Cost \$2,079,000

Description:

This project includes replacement of the existing bridge with a new structure (type TBD). The bridge geometry and lane configuration will be determined during initial design. The estimated total cost has been updated from \$1.697 million to \$2.079 million in 2021 to reflect funds designated by FHWA and to escalate the construction costs forward to the anticipated year of construction.

Engineering funds through the NEPA process were previously authorized. FY 2022 engineering funds will complete final design.

Justification:

The replacement of this structure will provide a new structure that eliminates the issues associated with the current structure type. The new structure will address any functionally obsolete or structurally deficient items. The existing bridge is rated in poor condition.

Samplicated Arguery Arguery

Connection to Long-Range Transportation Planning Goals:

1.C Improve System Safety -- Eliminate hazardous or substandard conditions.

2.A Improve and Maintain the Existing Infrastructure -- Improve the condition of roadway systems (pavement, bridges, tunnels).

Page 213 of 514 2023-2026



Highway Preservation

Hughes Shop Road Bridge over Bear Branch

(Funding in Thousands)

Surface Transportation Block Grant Program

Phase	FY 2023 Federal Funds	FY 2023 Matching Funds	FY 2024 Federal Funds	FY 2024 Matching Funds	FY 2025 Federal Funds	FY 2025 Matching Funds	FY 2026 Federal Funds	FY 2026 Matching Funds	Total Four-Year Funding Request
CON	\$0	\$0	\$0	\$0	\$1,223	\$305	\$0	\$0	\$1,528
ОТН	\$0	\$0	\$0	\$0	\$0	\$0	\$0	\$0	\$0
ENG	\$0	\$0	\$0	\$0	\$0	\$0	\$0	\$0	\$0
PL	\$0	\$0	\$0	\$0	\$0	\$0	\$0	\$0	\$0
ROW	\$0	\$0	\$0	\$0	\$0	\$0	\$0	\$0	\$0
Subtotal	\$0	\$0	\$0	\$0	\$1,223	\$305	\$0	\$0	\$1,528
Total	\$0	\$0	\$0	\$0	\$1,223	\$305	\$0	\$0	\$1,528

Page 214 of 514 2023-2026



Old Kays Mill Road Culvert over Beaver Run

TIP ID 14-2101-13 **Year of Operation** 2028

Agency Carroll County Project Type Bridge repair/deck replacement

Project Category Highway Preservation Functional Class Local

Conformity Status Exempt Physical Data 2 to 2 lanes

CIP or CTP ID(s) Est. Total Cost \$2,411,000

Description:

This project includes replacement of a 3-cell riveted steel structure plate pipe arch. The replacement structure type, geometry, and lane use configuration will be determined during initial design.

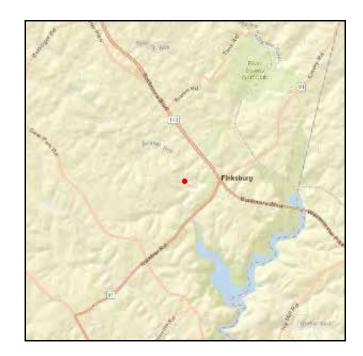
Justification:

The existing bridge is rated in poor condition. However, progression of defects continues. The original structure was constructed in 1974 and is nearing its life end. A replacement will address the condition issues and any functionally obsolete or structurally deficient items.

Connection to Long-Range Transportation Planning Goals:

1.C Improve System Safety -- Eliminate hazardous or substandard conditions.

2.A Improve and Maintain the Existing Infrastructure -- Improve the condition of roadway systems (pavement, bridges, tunnels).



Page 215 of 514 2023-2026

Highway Preservation

Old Kays Mill Road Culvert over Beaver Run

(Funding in Thousands)

Surface Transportation Block Grant Program

Phase	FY 2023 Federal Funds	FY 2023 Matching Funds	FY 2024 Federal Funds	FY 2024 Matching Funds	FY 2025 Federal Funds	FY 2025 Matching Funds	FY 2026 Federal Funds	FY 2026 Matching Funds	Total Four-Year Funding Request
CON	\$0	\$0	\$0	\$0	\$0	\$0	\$0	\$0	\$0
OTH	\$0	\$0	\$0	\$0	\$0	\$0	\$0	\$0	\$0
ENG	\$0	\$0	\$0	\$0	\$456	\$114	\$0	\$0	\$570
PL	\$0	\$0	\$0	\$0	\$0	\$0	\$0	\$0	\$0
ROW	\$0	\$0	\$0	\$0	\$0	\$0	\$0	\$0	\$0
Subtotal	\$0	\$0	\$0	\$0	\$456	\$114	\$0	\$0	\$570
			, ,						
Total	\$0	\$0	\$0	\$0	\$456	\$114	\$0	\$0	\$570

Page 216 of 514 2023-2026



Brown Road Culvert over Roaring Run

TIP ID 14-2102-13 **Year of Operation** 2026

Agency Carroll County Project Type Bridge repair/deck replacement

Project Category Highway Preservation Functional Class Local

Conformity Status Exempt Physical Data 2 to 2 lanes

CIP or CTP ID(s) Est. Total Cost \$2,282,000

Description:

This project includes replacement of a 3-cell corrugated steel pipe arch. The replacement structure type, geometry, and lane use configuration will be determined during initial design.

Justification:

The overall condition of the existing structure is poor. The inspection report recommends replacement. A replacement will address the condition issues and any functional obsolete or structurally deficient items.

Finksbury

Connection to Long-Range Transportation Planning Goals:

1.C Improve System Safety -- Eliminate hazardous or substandard conditions.

2.A Improve and Maintain the Existing Infrastructure -- Improve the condition of roadway systems (pavement, bridges, tunnels).

Page 217 of 514 2023-2026

Highway Preservation

Brown Road Culvert over Roaring Run

(Funding in Thousands)

Surface Transportation Block Grant Program

Phase	FY 2023 Federal Funds	FY 2023 Matching Funds	FY 2024 Federal Funds	FY 2024 Matching Funds	FY 2025 Federal Funds	FY 2025 Matching Funds	FY 2026 Federal Funds	FY 2026 Matching Funds	Total Four-Year Funding Request
CON	\$0	\$0	\$0	\$0	\$0	\$0	\$0	\$0	\$0
ОТН	\$0	\$0	\$0	\$0	\$0	\$0	\$0	\$0	\$0
ENG	\$0	\$0	\$424	\$106	\$0	\$0	\$0	\$0	\$530
PL	\$0	\$0	\$0	\$0	\$0	\$0	\$0	\$0	\$0
ROW	\$0	\$0	\$0	\$0	\$0	\$0	\$0	\$0	\$0
Subtotal	\$0	\$0	\$424	\$106	\$0	\$0	\$0	\$0	\$530
Total	\$0	\$0	\$424	\$106	\$0	\$0	\$0	\$0	\$530

Page 218 of 514 2023-2026



McKinstrys Mill Road over Little Pipe Creek

TIP ID 14-2103-13 **Year of Operation** 2027

Agency Carroll County Project Type Bridge repair/deck replacement

Project Category Highway Preservation Functional Class Local

Conformity Status Exempt Physical Data 2 to 2 lanes

CIP or CTP ID(s) Est. Total Cost \$2,207,000

Description:

This project includes replacement of a single span steel beam bridge. The replacement structure type, geometry, and lane use configuration will be determined during initial design. Costs have been updated in 2021 to reflect moving the engineering and construction further into the future.

Justification:

The overall condition of the existing structure is poor. A replacement will address the condition issues and any functional obsolete or structurally deficient items.



Highway Preservation

Connection to Long-Range Transportation Planning Goals:

1.C Improve System Safety -- Eliminate hazardous or substandard conditions.

2.A Improve and Maintain the Existing Infrastructure -- Improve the condition of roadway systems (pavement, bridges, tunnels).

Page 219 of 514 2023-2026



Highway Preservation

McKinstrys Mill Road over Little Pipe Creek

(Funding in Thousands)

Surface Transportation Block Grant Program

Phase	FY 2023 Federal Funds	FY 2023 Matching Funds	FY 2024 Federal Funds	FY 2024 Matching Funds	FY 2025 Federal Funds	FY 2025 Matching Funds	FY 2026 Federal Funds	FY 2026 Matching Funds	Total Four-Year Funding Request
CON	\$0	\$0	\$0	\$0	\$0	\$0	\$0	\$0	\$0
ОТН	\$0	\$0	\$0	\$0	\$0	\$0	\$0	\$0	\$0
ENG	\$0	\$0	\$0	\$0	\$0	\$0	\$383	\$95	\$478
PL	\$0	\$0	\$0	\$0	\$0	\$0	\$0	\$0	\$0
ROW	\$0	\$0	\$0	\$0	\$0	\$0	\$0	\$0	\$0
Subtotal	\$0	\$0	\$0	\$0	\$0	\$0	\$383	\$95	\$478
			1						
Total	\$0	\$0	\$0	\$0	\$0	\$0	\$383	\$95	\$478

Page 220 of 514 2023-2026



Patapsco Road Bridge over East Branch Patapsco River

TIP ID 14-2201-13 **Year of Operation** 2024

Agency Carroll County Project Type Bridge repair/deck replacement

Project Category Highway Preservation Functional Class Minor Collector

Conformity Status Exempt Physical Data 2 to 2 lanes

CIP or CTP ID(s) Est. Total Cost \$1,869,000

Description:

This project includes replacement of the existing 1-span bridge with a new structure, including abutments. The new structure will consist of two 11' travel lanes, which is slightly wider than the existing structure. The replacement structure type, geometry, and lane use configuration will be determined during initial design.

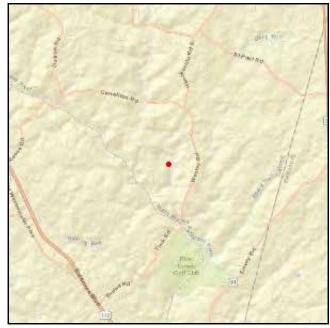
Justification:

The existing bridge is rated in poor condition. This work will address structural safety issues and deterioration of the existing structure. The new structure will address any functionally obsolete or structurally deficient items.

Connection to Long-Range Transportation Planning Goals:

1.C Improve System Safety -- Eliminate hazardous or substandard conditions.2.A Improve and Maintain the Existing Infrastructure -- Improve the condition of roadway systems

(pavement, bridges, tunnels).



Page 221 of 514 2023-2026

Highway Preservation

Patapsco Road Bridge over East Branch Patapsco River

(Funding in Thousands)

Surface Transportation Block Grant Program

Phase	FY 2023 Federal Funds	FY 2023 Matching Funds	FY 2024 Federal Funds	FY 2024 Matching Funds	FY 2025 Federal Funds	FY 2025 Matching Funds	FY 2026 Federal Funds	FY 2026 Matching Funds	Total Four-Year Funding Request
CON	\$0	\$0	\$1,013	\$253	\$0	\$0	\$0	\$0	\$1,266
OTH	\$0	\$0	\$0	\$0	\$0	\$0	\$0	\$0	\$0
ENG	\$482	\$121	\$0	\$0	\$0	\$0	\$0	\$0	\$603
PL	\$0	\$0	\$0	\$0	\$0	\$0	\$0	\$0	\$0
ROW	\$0	\$0	\$0	\$0	\$0	\$0	\$0	\$0	\$0
Subtotal	\$482	\$121	\$1,013	\$253	\$0	\$0	\$0	\$0	\$1,869
			- 1 .						
Total	\$482	\$121	\$1,013	\$253	\$0	\$0	\$0	\$0	\$1,869

Page 222 of 514 2023-2026

Highway Preservation

Upper Beckleysville Road Bridge over Murphy Run

TIP ID 14-2202-13 **Year of Operation** 2024

Agency Carroll County Project Type Bridge repair/deck replacement

Project Category Highway Preservation Functional Class Minor Collector

Conformity Status Exempt Physical Data 2 to 2 lanes

CIP or CTP ID(s) Est. Total Cost \$1,485,000

Description:

This project includes replacement of the existing 1-span bridge with a new structure, including abutments. The new structure will consist of two 11' travel lanes to match the existing approach roadway. The replacement structure type, geometry, and lane use configuration will be determined during initial design.

Justification:

The existing bridge is rated in poor condition. This work will address structural safety issues and deterioration of the existing structure. The new structure will address any functionally obsolete or structurally deficient items.

Hamperson (S)

Connection to Long-Range Transportation Planning Goals:

- 1.C Improve System Safety -- Eliminate hazardous or substandard conditions.
- 2.A Improve and Maintain the Existing Infrastructure -- Improve the condition of roadway systems (pavement, bridges, tunnels).

Page 223 of 514 2023-2026

Highway Preservation

Upper Beckleysville Road Bridge over Murphy Run

(Funding in Thousands)

Surface Transportation Block Grant Program

Phase	FY 2023 Federal Funds	FY 2023 Matching Funds	FY 2024 Federal Funds	FY 2024 Matching Funds	FY 2025 Federal Funds	FY 2025 Matching Funds	FY 2026 Federal Funds	FY 2026 Matching Funds	Total Four-Year Funding Request
CON	\$0	\$0	\$724	\$181	\$0	\$0	\$0	\$0	\$905
отн	\$0	\$0	\$0	\$0	\$0	\$0	\$0	\$0	\$0
ENG	\$464	\$116	\$0	\$0	\$0	\$0	\$0	\$0	\$580
PL	\$0	\$0	\$0	\$0	\$0	\$0	\$0	\$0	\$0
ROW	\$0	\$0	\$0	\$0	\$0	\$0	\$0	\$0	\$0
Subtotal	\$464	\$116	\$724	\$181	\$0	\$0	\$0	\$0	\$1,485
Total	\$464	\$116	\$724	\$181	\$0	\$0	\$0	\$0	\$1,485

Page 224 of 514 2023-2026



Bridge Inspection Program

TIP ID 14-9401-14 Year of Operation Ongoing

Agency Carroll County Project Type Bridge inspections

Project Category Highway Preservation Functional Class Varies

Conformity Status Exempt Physical Data NA

CIP or CTP ID(s) Est. Total Cost \$1,390,000

Description:

This project includes a field inspection of 135 county owned and maintained structures and completion and submittal of inspection reports to county and state agencies for each structure.

Justification:

This project ensures compliance with the National Bridge Inspection Program, preserves highway infrastructure, and maintains safety.

Connection to Long-Range Transportation Planning Goals:

- 1.C Improve System Safety -- Eliminate hazardous or substandard conditions.
- 2.A Improve and Maintain the Existing Infrastructure -- Improve the condition of roadway systems (pavement, bridges, tunnels).
- 9. Promote Informed Decision Making



Page 225 of 514 2023-2026



Highway Preservation

Bridge Inspection Program

(Funding in Thousands)

Surface Transportation Block Grant Program

Phase	FY 2023 Federal Funds	FY 2023 Matching Funds	FY 2024 Federal Funds	FY 2024 Matching Funds	FY 2025 Federal Funds	FY 2025 Matching Funds	FY 2026 Federal Funds	FY 2026 Matching Funds	Total Four-Year Funding Request
CON	\$0	\$0	\$0	\$0	\$0	\$0	\$0	\$0	\$0
ОТН	\$0	\$0	\$685	\$0	\$0	\$0	\$705	\$0	\$1,390
ENG	\$0	\$0	\$0	\$0	\$0	\$0	\$0	\$0	\$0
PL	\$0	\$0	\$0	\$0	\$0	\$0	\$0	\$0	\$0
ROW	\$0	\$0	\$0	\$0	\$0	\$0	\$0	\$0	\$0
Subtotal	\$0	\$0	\$685	\$0	\$0	\$0	\$705	\$0	\$1,390
			, ,						
Total	\$0	\$0	\$685	\$0	\$0	\$0	\$705	\$0	\$1,390

Page 226 of 514 2023-2026

Highway Preservation

Abingdon Road Bridge #169 over CSX Railroad

TIP ID 15-1001-13 **Year of Operation** 2025

Agency Harford County Project Type Bridge repair/deck replacement

Project Category Highway Preservation Functional Class Minor Arterial

Conformity Status Exempt Physical Data 2 to 2 lanes

CIP or CTP ID(s) H104501 **Est. Total Cost** \$8,750,000

Description:

This project includes replacement of the bridge that carries Abingdon Road over the CSX Railroad tracks. A five foot sidewalk is planned on one side of the road. Five foot shoulders are planned on both sides of the bridge. Increase should reflect \$8.75 million to be in-line with subsequent TIP FY table.

Engineering funds through NEPA approval were authorized in FY 2021. FY 2024 engineering funds are to complete final design.

Justification:

Replacement is necessary due to the bridge's multiple deficiencies that include substandard railings and curbs, a deteriorating deck and deteriorating beams. Per 2021 HOI, the bridge is considered to be in overall serious (3)/poor (4) condition, no additional restrictions have been added to the structure.

Abrigdon Edgewood State Company Comp

Connection to Long-Range Transportation Planning Goals:

- 1.C Improve System Safety -- Eliminate hazardous or substandard conditions.
- 2.A Improve and Maintain the Existing Infrastructure -- Improve the condition of roadway systems (pavement, bridges, tunnels).
- 2.F Improve and Maintain the Existing Infrastructure -- Improve the condition of pedestrian and bicycle facilities.

Page 227 of 514 2023-2026

Highway Preservation

Abingdon Road Bridge #169 over CSX Railroad

(Funding in Thousands)

Surface Transportation Block Grant Program

Phase	FY 2023 Federal Funds	FY 2023 Matching Funds	FY 2024 Federal Funds	FY 2024 Matching Funds	FY 2025 Federal Funds	FY 2025 Matching Funds	FY 2026 Federal Funds	FY 2026 Matching Funds	Total Four-Year Funding Request
CON	\$0	\$0	\$6,400	\$1,600	\$0	\$0	\$0	\$0	\$8,000
ОТН	\$0	\$0	\$120	\$30	\$0	\$0	\$0	\$0	\$150
ENG	\$0	\$0	\$80	\$20	\$0	\$0	\$0	\$0	\$100
PL	\$0	\$0	\$0	\$0	\$0	\$0	\$0	\$0	\$0
ROW	\$0	\$0	\$0	\$0	\$0	\$0	\$0	\$0	\$0
Subtotal	\$0	\$0	\$6,600	\$1,650	\$0	\$0	\$0	\$0	\$8,250
Total	\$0	\$0	\$6,600	\$1,650	\$0	\$0	\$0	\$0	\$8,250

Page 228 of 514 2023-2026

Highway Preservation

Glenville Road Bridge #30 over Mill Brook

TIP ID 15-1601-13 **Year of Operation** 2026

Agency Harford County Project Type Bridge repair/deck replacement

Project Category Highway Preservation Functional Class Local

Conformity Status Not Exempt Physical Data 1 to 2 lanes

CIP or CTP ID(s) H164501 **Est. Total Cost** \$2,160,000

Description:

This project includes replacement of the bridge that carries Glenville Road over Mill Brook. Three foot shoulders are planned on both sides of the road.

Engineering funds through NEPA were authorized in FY 2021. FY 2023 engineering funds are for the completion of final design.

Justification:

The existing bridge is a single lane, steel beam, concrete deck structure. The existing concrete deck, exterior beams, and wingwalls are severely deteriorated and there is evidence of scour under the western abutment. The overall bridge rating is poor.

(TIA) (TIA) (TIA) (TIA)

Connection to Long-Range Transportation Planning Goals:

1.C Improve System Safety -- Eliminate hazardous or substandard conditions.

2.A Improve and Maintain the Existing Infrastructure -- Improve the condition of roadway systems (pavement, bridges, tunnels).

Page 229 of 514 2023-2026



Highway Preservation

Glenville Road Bridge #30 over Mill Brook

(Funding in Thousands)

Surface Transportation Block Grant Program

Phase	FY 2023 Federal Funds	FY 2023 Matching Funds	FY 2024 Federal Funds	FY 2024 Matching Funds	FY 2025 Federal Funds	FY 2025 Matching Funds	FY 2026 Federal Funds	FY 2026 Matching Funds	Total Four-Year Funding Request
CON	\$0	\$0	\$0	\$0	\$980	\$245	\$0	\$0	\$1,225
OTH	\$0	\$0	\$0	\$0	\$60	\$15	\$0	\$0	\$75
ENG	\$280	\$70	\$0	\$0	\$0	\$0	\$0	\$0	\$350
PL	\$0	\$0	\$0	\$0	\$0	\$0	\$0	\$0	\$0
ROW	\$0	\$0	\$0	\$0	\$0	\$0	\$0	\$0	\$0
Subtotal	\$280	\$70	\$0	\$0	\$1,040	\$260	\$0	\$0	\$1,650
			1						
Total	\$280	\$70	\$0	\$0	\$1,040	\$260	\$0	\$0	\$1,650

Page 230 of 514 2023-2026



Grier Nursery Road Bridge #43 over Deer Creek

TIP ID 15-2001-13 **Year of Operation** 2026

Agency Harford County Project Type Bridge repair/deck replacement

Project Category Highway Preservation Functional Class Minor Collector

Conformity Status Exempt Physical Data 2 to 2 lanes

CIP or CTP ID(s) H204520 **Est. Total Cost** \$5,200,000

Description:

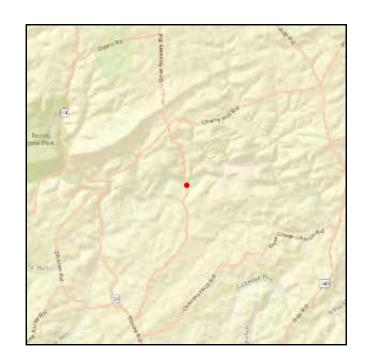
This project includes replacement of the entire superstructure for the Grier Nursery Road bridge over Deer Creek. The bridge will not include sidewalks but will include shoulders (width TBD during engineering).

Engineering funds through NEPA were authorized in fall 2020. FY 2023 engineering funds are for completion of final design.

The increase in cost is due to determining the project to be a full replacement and recent inflation on material costs.

Justification:

The deck is in poor condition. The project is consistent with the master planning goal of maintaining a safe and adequate transportation system to serve existing and future populations.



Connection to Long-Range Transportation Planning Goals:

1.C Improve System Safety -- Eliminate hazardous or substandard conditions.

2.A Improve and Maintain the Existing Infrastructure -- Improve the condition of roadway systems (pavement, bridges, tunnels).

Page 231 of 514 2023-2026

Highway Preservation

Grier Nursery Road Bridge #43 over Deer Creek

(Funding in Thousands)

Surface Transportation Block Grant Program

Phase	FY 2023 Federal Funds	FY 2023 Matching Funds	FY 2024 Federal Funds	FY 2024 Matching Funds	FY 2025 Federal Funds	FY 2025 Matching Funds	FY 2026 Federal Funds	FY 2026 Matching Funds	Total Four-Year Funding Request
CON	\$0	\$0	\$0	\$0	\$1,600	\$400	\$1,600	\$400	\$4,000
OTH	\$0	\$0	\$0	\$0	\$80	\$20	\$0	\$0	\$100
ENG	\$320	\$80	\$0	\$0	\$80	\$20	\$0	\$0	\$500
PL	\$0	\$0	\$0	\$0	\$0	\$0	\$0	\$0	\$0
ROW	\$0	\$0	\$0	\$0	\$0	\$0	\$0	\$0	\$0
Subtotal	\$320	\$80	\$0	\$0	\$1,760	\$440	\$1,600	\$400	\$4,600
			1						
Total	\$320	\$80	\$0	\$0	\$1,760	\$440	\$1,600	\$400	\$4,600

Page 232 of 514 2023-2026

Highway Preservation

Hookers Mill Road Bridge #13 over Bynum Run

TIP ID 15-2002-13 **Year of Operation** 2026

Agency Harford County Project Type Bridge repair/deck replacement

Project Category Highway Preservation Functional Class Minor Collector

Conformity Status Exempt Physical Data 2 to 2 lanes

CIP or CTP ID(s) H204521 **Est. Total Cost** \$3,250,000

Description:

This project includes replacement of the entire bridge that carries Hookers Mill Road over Bynum Run. The design is anticipated to include a 30-foot clear roadway consisting of two 11-foot travel lanes and two 4-foot shoulders. 5-foot sidewalks will be placed directly behind the curb on both sides of Hookers Mill Road. The bridge section will be evaluated during preliminary design to determine if a sidewalk will be placed on one or both sides of the bridge.

Engineering funds were authorized in FY 2021. FY 2023 engineering funds are for the completion of final design.

Justification:

The beams, deck and abutments are deteriorated and need to be replaced. This project is consistent with the master planning goal of maintaining a safe and adequate transportation system to serve existing and future populations. The Current bridge is rated poor.

Abhada (23)

Connection to Long-Range Transportation Planning Goals:

- 1.C Improve System Safety -- Eliminate hazardous or substandard conditions.
- 2.A Improve and Maintain the Existing Infrastructure -- Improve the condition of roadway systems (pavement, bridges, tunnels).
- 2.F Improve and Maintain the Existing Infrastructure -- Improve the condition of pedestrian and bicycle facilities.

Page 233 of 514 2023-2026



Highway Preservation

Hookers Mill Road Bridge #13 over Bynum Run

(Funding in Thousands)

Surface Transportation Block Grant Program

Phase	FY 2023 Federal Funds	FY 2023 Matching Funds	FY 2024 Federal Funds	FY 2024 Matching Funds	FY 2025 Federal Funds	FY 2025 Matching Funds	FY 2026 Federal Funds	FY 2026 Matching Funds	Total Four-Year Funding Request
CON	\$0	\$0	\$0	\$0	\$2,000	\$500	\$0	\$0	\$2,500
ОТН	\$0	\$0	\$0	\$0	\$120	\$30	\$0	\$0	\$150
ENG	\$0	\$0	\$0	\$0	\$0	\$0	\$0	\$0	\$0
PL	\$0	\$0	\$0	\$0	\$0	\$0	\$0	\$0	\$0
ROW	\$0	\$0	\$0	\$0	\$0	\$0	\$0	\$0	\$0
Subtotal	\$0	\$0	\$0	\$0	\$2,120	\$530	\$0	\$0	\$2,650
Total	\$0	\$0	\$0	\$0	\$2,120	\$530	\$0	\$0	\$2,650

Page 234 of 514 2023-2026

Highway Preservation

Madonna Road Bridge #113 over Deer Creek

TIP ID 15-2101-13 **Year of Operation** 2026

Agency Harford County Project Type Bridge repair/deck replacement

Project Category Highway Preservation Functional Class Local

Conformity Status Not Exempt Physical Data 1 to 2 lanes

CIP or CTP ID(s) H214505 **Est. Total Cost** \$3,250,000

Description:

This project includes replacement of the entire bridge that carries Madonna Road over Deer Creek. The bridge will not include sidewalks but will include shoulders on each side of the roadway (width TBD during engineering).

Engineering funds in FY 2022 are for preliminary engineering through the NEPA phase. FY 2023 engineering funds are for final design. Design has not started yet. Still waiting on the NTP.

Justification:

The beams, deck and abutments are deteriorated and need to be replaced. This project is consistent with the master planning goal of maintaining a safe and adequate transportation system to serve existing and future populations. The bridge is currently rated in fair condition.

Connection to Long-Range Transportation Planning Goals:

1.C Improve System Safety -- Eliminate hazardous or substandard conditions.

2.A Improve and Maintain the Existing Infrastructure -- Improve the condition of roadway systems (pavement, bridges, tunnels).

Page 235 of 514 2023-2026



Highway Preservation

Madonna Road Bridge #113 over Deer Creek

(Funding in Thousands)

Surface Transportation Block Grant Program

Phase	FY 2023 Federal Funds	FY 2023 Matching Funds	FY 2024 Federal Funds	FY 2024 Matching Funds	FY 2025 Federal Funds	FY 2025 Matching Funds	FY 2026 Federal Funds	FY 2026 Matching Funds	Total Four-Year Funding Request
CON	\$0	\$0	\$0	\$0	\$0	\$0	\$2,000	\$500	\$2,500
OTH	\$0	\$0	\$0	\$0	\$0	\$0	\$120	\$30	\$150
ENG	\$0	\$0	\$0	\$0	\$0	\$0	\$0	\$0	\$0
PL	\$0	\$0	\$0	\$0	\$0	\$0	\$0	\$0	\$0
ROW	\$0	\$0	\$0	\$0	\$0	\$0	\$0	\$0	\$0
Subtotal	\$0	\$0	\$0	\$0	\$0	\$0	\$2,120	\$530	\$2,650
			, ,						
Total	\$0	\$0	\$0	\$0	\$0	\$0	\$2,120	\$530	\$2,650

Page 236 of 514 2023-2026

Highway Preservation

St. Clair Bridge Road Bridge #100 over Deer Creek

TIP ID 15-2102-13 **Year of Operation** 2028

Agency Harford County Project Type Bridge repair/deck replacement

Project Category Highway Preservation Functional Class Minor Collector

Conformity Status Exempt Physical Data 2 to 2 lanes

CIP or CTP ID(s) HNE4509 **Est. Total Cost** \$2,725,000

Description:

This project includes replacement of the deck of the bridge carrying St. Clair Bridge Road over Deer Creek. The bridge will not include sidewalks but will include shoulders on each side of the roadway (width TBD during engineering). Previous cost only included preliminary design. This cost includes design and construction costs. The estimated total cost has been updated to reflect the full scope of work.

Justification:

The bridge deck is rated in fair condition and posted 63k SUV/80k CUV. It is being replaced now to extend the useful life of the bridge and to avoid a full replacement. This project is consistent with the master planning goal of maintaining a safe and adequate transportation system to serve existing and future populations.

And the state of t

Connection to Long-Range Transportation Planning Goals:

1.C Improve System Safety -- Eliminate hazardous or substandard conditions.

2.A Improve and Maintain the Existing Infrastructure -- Improve the condition of roadway systems (pavement, bridges, tunnels).

Page 237 of 514 2023-2026

Highway Preservation

St. Clair Bridge Road Bridge #100 over Deer Creek

(Funding in Thousands)

Surface Transportation Block Grant Program

Phase	FY 2023 Federal Funds	FY 2023 Matching Funds	FY 2024 Federal Funds	FY 2024 Matching Funds	FY 2025 Federal Funds	FY 2025 Matching Funds	FY 2026 Federal Funds	FY 2026 Matching Funds	Total Four-Year Funding Request
CON	\$0	\$0	\$0	\$0	\$0	\$0	\$0	\$0	\$0
OTH	\$0	\$0	\$0	\$0	\$0	\$0	\$0	\$0	\$0
ENG	\$0	\$0	\$0	\$0	\$320	\$80	\$320	\$80	\$800
PL	\$0	\$0	\$0	\$0	\$0	\$0	\$0	\$0	\$0
ROW	\$0	\$0	\$0	\$0	\$0	\$0	\$0	\$0	\$0
Subtotal	\$0	\$0	\$0	\$0	\$320	\$80	\$320	\$80	\$800
			, ,						
Total	\$0	\$0	\$0	\$0	\$320	\$80	\$320	\$80	\$800

Page 238 of 514 2023-2026

Highway Preservation

Stafford Road Bridge #162 over Buck Branch

TIP ID 15-2103-13 **Year of Operation** 2027

Agency Harford County Project Type Bridge repair/deck replacement

Project Category Highway Preservation Functional Class Local

Conformity Status Exempt Physical Data 2 to 2 lanes

CIP or CTP ID(s) Est. Total Cost \$1,825,000

Description:

This project includes replacement of the deck of the bridge carrying Stafford Road over Buck Branch. The scope of work includes replacement of the superstructure as the superstructure is rated in fair condition. The bridge will not include sidewalks but will include shoulders on each side of the roadway (width TBD during engineering). The previous cost only included preliminary design. This cost includes design and construction costs. The estimated total cost has been updated to reflect the full scope of work.

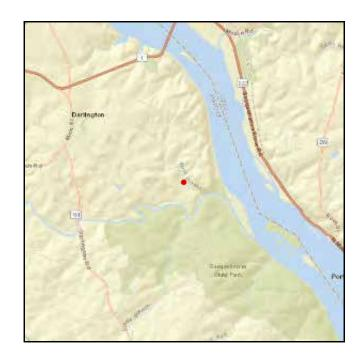
Justification:

The deck is in poor condition and the superstructure is in fair condition. The bridge is posted 63k SUV/80k CUV. This project is consistent with the master planning goal of maintaining a safe and adequate transportation system to serve existing and future populations

Connection to Long-Range Transportation Planning Goals:

1.C Improve System Safety -- Eliminate hazardous or substandard conditions.

2.A Improve and Maintain the Existing Infrastructure -- Improve the condition of roadway systems (pavement, bridges, tunnels).



Page 239 of 514 2023-2026

Highway Preservation

Stafford Road Bridge #162 over Buck Branch

(Funding in Thousands)

Surface Transportation Block Grant Program

Phase	FY 2023 Federal Funds	FY 2023 Matching Funds	FY 2024 Federal Funds	FY 2024 Matching Funds	FY 2025 Federal Funds	FY 2025 Matching Funds	FY 2026 Federal Funds	FY 2026 Matching Funds	Total Four-Year Funding Request
CON	\$0	\$0	\$0	\$0	\$0	\$0	\$0	\$0	\$0
OTH	\$0	\$0	\$0	\$0	\$0	\$0	\$0	\$0	\$0
ENG	\$320	\$80	\$320	\$80	\$0	\$0	\$0	\$0	\$800
PL	\$0	\$0	\$0	\$0	\$0	\$0	\$0	\$0	\$0
ROW	\$0	\$0	\$0	\$0	\$0	\$25	\$0	\$0	\$25
Subtotal	\$320	\$80	\$320	\$80	\$0	\$25	\$0	\$0	\$825
			1						
Total	\$320	\$80	\$320	\$80	\$0	\$25	\$0	\$0	\$825

Page 240 of 514 2023-2026

Highway Preservation

Trappe Church Road Bridge #161 over Hollands Branch

TIP ID 15-2104-13 **Year of Operation** 2027

Agency Harford County Project Type Bridge repair/deck replacement

Project Category Highway Preservation Functional Class Local

Conformity Status Exempt Physical Data 2 to 2 lanes

CIP or CTP ID(s) H224503 **Est. Total Cost** \$2,050,000

Description:

This project includes full replacement of the of the bridge carrying Trappe Church Road over Hollands Branch. The bridge will not include sidewalks but will include shoulders on each side of the roadway (width TBD during engineering). The previous estimated total cost of \$300,000 included engineering only. It has been updated to reflect the full scope of work for the project.

Justification:

The deck, superstructure, and substructure are all in poor condition. This project is consistent with the master planning goal of maintaining a safe and adequate transportation system to serve existing and future populations

Durinsylva Change for

Connection to Long-Range Transportation Planning Goals:

1.C Improve System Safety -- Eliminate hazardous or substandard conditions.

2.A Improve and Maintain the Existing Infrastructure -- Improve the condition of roadway systems (pavement, bridges, tunnels).

Page 241 of 514 2023-2026

Highway Preservation

Trappe Church Road Bridge #161 over Hollands Branch

(Funding in Thousands)

Surface Transportation Block Grant Program

Phase	FY 2023 Federal Funds	FY 2023 Matching Funds	FY 2024 Federal Funds	FY 2024 Matching Funds	FY 2025 Federal Funds	FY 2025 Matching Funds	FY 2026 Federal Funds	FY 2026 Matching Funds	Total Four-Year Funding Request
CON	\$0	\$0	\$0	\$0	\$0	\$0	\$960	\$240	\$1,200
ОТН	\$0	\$0	\$0	\$0	\$0	\$0	\$80	\$20	\$100
ENG	\$160	\$40	\$0	\$0	\$0	\$0	\$0	\$0	\$200
PL	\$0	\$0	\$0	\$0	\$0	\$0	\$0	\$0	\$0
ROW	\$0	\$0	\$0	\$50	\$0	\$0	\$0	\$0	\$50
Subtotal	\$160	\$40	\$0	\$50	\$0	\$0	\$1,040	\$260	\$1,550
Total	\$160	\$40	\$0	\$50	\$0	\$0	\$1,040	\$260	\$1,550

Page 242 of 514 2023-2026

Highway Preservation

Moores Road Bridge #78 over a tributary to Gunpowder Falls

TIP ID 15-2201-13 **Year of Operation** 2027

Agency Harford County Project Type Bridge repair/deck replacement

Project Category Highway Preservation Functional Class Local

Conformity Status Exempt Physical Data 2 to 2 lanes

CIP or CTP ID(s) HNE4507 Est. Total Cost \$2,500,000

Description:

This project includes replacement of the entire structure carrying Moores Road over a tributary to Gunpowder Falls. The inclusion of sidewalks and shoulders will be determined during engineering. The project also includes realignment of the approach roadways for improved safety. The increase in project cost is because engineering costs were updated to reflect total anticipated engineering costs.

Justification:

The existing bridge is situated on a sharp curve and is very narrow. The wingwalls, deck and beams are deteriorating. This project is consistent with the master planning goal of maintaining a safe and adequate transportation system to serve existing and future populations. The bridge is currently rated in fair condition and is posted 22k SUV/35k CUV

The second of th

Connection to Long-Range Transportation Planning Goals:

1.C Improve System Safety -- Eliminate hazardous or substandard conditions.

2.A Improve and Maintain the Existing Infrastructure -- Improve the condition of roadway systems (pavement, bridges, tunnels).

Page 243 of 514 2023-2026

Highway Preservation

Moores Road Bridge #78 over a tributary to Gunpowder Falls

(Funding in Thousands)

Surface Transportation Block Grant Program

Phase	FY 2023 Federal Funds	FY 2023 Matching Funds	FY 2024 Federal Funds	FY 2024 Matching Funds	FY 2025 Federal Funds	FY 2025 Matching Funds	FY 2026 Federal Funds	FY 2026 Matching Funds	Total Four-Year Funding Request
CON	\$0	\$0	\$0	\$0	\$0	\$0	\$0	\$0	\$0
ОТН	\$0	\$0	\$0	\$0	\$0	\$0	\$0	\$0	\$0
ENG	\$0	\$0	\$320	\$80	\$320	\$80	\$0	\$0	\$800
PL	\$0	\$0	\$0	\$0	\$0	\$0	\$0	\$0	\$0
ROW	\$0	\$0	\$0	\$0	\$0	\$0	\$0	\$50	\$50
Subtotal	\$0	\$0	\$320	\$80	\$320	\$80	\$0	\$50	\$850
			, ,						
Total	\$0	\$0	\$320	\$80	\$320	\$80	\$0	\$50	\$850

Page 244 of 514 2023-2026



Highway Preservation

Hess Road Bridge #81 over Yellow Branch

TIP ID 15-2202-13 **Year of Operation** 2029

Agency Harford County Project Type Bridge repair/deck replacement

Project Category Highway Preservation Functional Class Major Collector

Conformity Status Exempt Physical Data 2 to 2 lanes

CIP or CTP ID(s) Est. Total Cost \$500,000

Description:

This project includes replacement of bridge #81 carrying Hess Road over Yellow Branch. Shoulders will be included as part of the bridge replacement (width to be determined during preliminary engineering). Sidewalks will not be included on the bridge.

The estimated total cost includes only the cost of engineering and will be updated when the scope of work is fully defined.

Justification:

The existing bridge is narrow and has a deteriorated deck and beams. The current bridge is rated in fair condition and bridge is posted 51k SUV/80k CUV.



Connection to Long-Range Transportation Planning Goals:

1.C Improve System Safety -- Eliminate hazardous or substandard conditions.

2.A Improve and Maintain the Existing Infrastructure -- Improve the condition of roadway systems (pavement, bridges, tunnels).

Page 245 of 514 2023-2026



Highway Preservation

Hess Road Bridge #81 over Yellow Branch

(Funding in Thousands)

Surface Transportation Block Grant Program

Phase	FY 2023 Federal Funds	FY 2023 Matching Funds	FY 2024 Federal Funds	FY 2024 Matching Funds	FY 2025 Federal Funds	FY 2025 Matching Funds	FY 2026 Federal Funds	FY 2026 Matching Funds	Total Four-Year Funding Request
CON	\$0	\$0	\$0	\$0	\$0	\$0	\$0	\$0	\$0
ОТН	\$0	\$0	\$0	\$0	\$0	\$0	\$0	\$0	\$0
ENG	\$0	\$0	\$0	\$0	\$400	\$100	\$0	\$0	\$500
PL	\$0	\$0	\$0	\$0	\$0	\$0	\$0	\$0	\$0
ROW	\$0	\$0	\$0	\$0	\$0	\$0	\$0	\$0	\$0
Subtotal	\$0	\$0	\$0	\$0	\$400	\$100	\$0	\$0	\$500
Total	\$0	\$0	\$0	\$0	\$400	\$100	\$0	\$0	\$500

Page 246 of 514 2023-2026



Bridge Inspection Program

TIP ID 15-9411-14 Year of Operation Ongoing

Agency Harford County Project Type Bridge inspections

Project Category Highway Preservation Functional Class NA

Conformity Status Exempt Physical Data NA

CIP or CTP ID(s) H054501 **Est. Total Cost** \$3,600,000

Description:

This federal program provides funding for the inspection of bridges in Harford County.

Justification:

Federal law mandates the inspection of all bridges over 20 feet clear span on a two-year cycle. The bridge inspection data is analyzed to develop priorities for bridge repairs & replacements. As of 2020, Harford County inspects a total of 245 bridges. 158 bridges are longer than 20 feet and are inspected with federal funding.

Connection to Long-Range Transportation Planning Goals:

- 1.C Improve System Safety -- Eliminate hazardous or substandard conditions.
- 2.A Improve and Maintain the Existing Infrastructure -- Improve the condition of roadway systems (pavement, bridges, tunnels).
- 9. Promote Informed Decision Making



Page 247 of 514 2023-2026



Highway Preservation

Bridge Inspection Program

(Funding in Thousands)

Surface Transportation Block Grant Program

Phase	FY 2023 Federal Funds	FY 2023 Matching Funds	FY 2024 Federal Funds	FY 2024 Matching Funds	FY 2025 Federal Funds	FY 2025 Matching Funds	FY 2026 Federal Funds	FY 2026 Matching Funds	Total Four-Year Funding Request
CON	\$0	\$0	\$0	\$0	\$0	\$0	\$0	\$0	\$0
отн	\$1,700	\$0	\$0	\$0	\$1,900	\$0	\$0	\$0	\$3,600
ENG	\$0	\$0	\$0	\$0	\$0	\$0	\$0	\$0	\$0
PL	\$0	\$0	\$0	\$0	\$0	\$0	\$0	\$0	\$0
ROW	\$0	\$0	\$0	\$0	\$0	\$0	\$0	\$0	\$0
Subtotal	\$1,700	\$0	\$0	\$0	\$1,900	\$0	\$0	\$0	\$3,600
Total	\$1,700	\$0	\$0	\$0	\$1,900	\$0	\$0	\$0	\$3,600

Page 248 of 514 2023-2026



Snowden River Parkway: Broken Land Parkway to Oakland Mills Road

TIP ID 16-1410-41 **Year of Operation** 2025

Agency Howard County Project Type Roadway widening

Project Category Highway Capacity Functional Class Minor Arterial

Conformity Status Not Exempt Physical Data 4 to 6 lanes, 6300 feet

CIP or CTP ID(s) J-4222 **Est. Total Cost** \$24,000,000

Description:

This project will design and widen Snowden River Parkway by adding a third lane in each direction and shared-use paths from Broken Land Parkway to Oakland Mills Road. The project will incorporate ten-foot-wide shared-use pathways to increase transportation alternatives to activity centers and public transit. This project is funded through local funds (bonds, developer contributions, and excise tax-backed bonds).

Justification:

This project will relieve congestion along the corridor, provide protected bicycle and pedestrian facilities to meet county standards as defined in the Howard County design manual.

Columbia 100 All and 100 All a

Highway Capacity

Connection to Long-Range Transportation Planning Goals:

- 3.A Improve Accessibility -- Increase transportation alternatives for all segments of the population.
- 3.E Improve Accessibility -- Provide or improve pedestrian and bicycle facilities that link to activity centers and public transit.

4. Increase Mobility

Page 249 of 514 2023-2026



Highway Capacity

Snowden River Parkway: Broken Land Parkway to Oakland Mills Road

(Funding in Thousands)

Other

Phase	FY 2023 Federal Funds	FY 2023 Matching Funds	FY 2024 Federal Funds	FY 2024 Matching Funds	FY 2025 Federal Funds	FY 2025 Matching Funds	FY 2026 Federal Funds	FY 2026 Matching Funds	Total Four-Year Funding Request
CON	\$0	\$0	\$0	\$0	\$0	\$2,750	\$0	\$0	\$2,750
ОТН	\$0	\$0	\$0	\$0	\$0	\$0	\$0	\$0	\$0
ENG	\$0	\$0	\$0	\$0	\$0	\$200	\$0	\$0	\$200
PL	\$0	\$0	\$0	\$0	\$0	\$0	\$0	\$0	\$0
ROW	\$0	\$0	\$0	\$0	\$0	\$50	\$0	\$0	\$50
Subtotal	\$0	\$0	\$0	\$0	\$0	\$3,000	\$0	\$0	\$3,000
Total	\$0	\$0	\$0	\$0	\$0	\$3,000	\$0	\$0	\$3,000

Page 250 of 514 2023-2026



Highway Capacity
National Highway System

US 29/Broken Land Parkway Interchange and North South Connector Road

TIP ID 16-1901-42 **Year of Operation** 2024

Agency Howard County Project Type New or extended roadways

Project Category Highway Capacity Functional Class Major Collector

Conformity Status Not Exempt Physical Data 3.1 miles of new lanes on ramps and new roadways

CIP or CTP ID(s) CO-319 **Est. Total Cost** \$26,951,000

Description:

The project will provide new direct connections from the westbound US 29/Broken Land Parkway interchange ramp to a new road (Merriweather Drive) and to Little Patuxent Parkway. The project will also provide a direct connection from Merriweather Drive to Broken Land Parkway, including configuring the north and southbound US 29 ramps at Broken Land Parkway into a signalized intersection. The project will also remove an existing ramp from Broken Land Parkway to US 29 southbound.

The project will be funded locally through the recently approved tax increment financing (TIF) district.

Justification:

The new US 29/Broken Land Parkway north/south collector road connection to Little Patuxent Parkway is needed to increase vehicular and pedestrian mobility, address safety concerns, and provide adequate capacity to meet the future growth and development as outlined in Downtown Columbia. The project will address the future traffic demand along the Broken Land Parkway link from US 29 to downtown Columbia by providing an additional access and new central link to downtown Columbia for traffic from points southeast of Columbia and primarily for US 29 traffic to and from the south.

Connection to Long-Range Transportation Planning Goals:

- 2.A Improve and Maintain the Existing Infrastructure -- Improve the condition of roadway systems (pavement, bridges, tunnels).
- 6.F Improve System Security -- Increase system redundancy.
- 7.D Promote Prosperity and Economic Opportunity -- Invest within local- and state-designated growth areas.



Page 251 of 514 2023-2026



Highway Capacity

National Highway System

US 29/Broken Land Parkway Interchange and North South Connector Road

(Funding in Thousands)

Other

Phase	FY 2023 Federal Funds	FY 2023 Matching Funds	FY 2024 Federal Funds	FY 2024 Matching Funds	FY 2025 Federal Funds	FY 2025 Matching Funds	FY 2026 Federal Funds	FY 2026 Matching Funds	Total Four-Year Funding Request
CON	\$0	\$13,475	\$0	\$13,476	\$0	\$0	\$0	\$0	\$26,951
ОТН	\$0	\$0	\$0	\$0	\$0	\$0	\$0	\$0	\$0
ENG	\$0	\$0	\$0	\$0	\$0	\$0	\$0	\$0	\$0
PL	\$0	\$0	\$0	\$0	\$0	\$0	\$0	\$0	\$0
ROW	\$0	\$0	\$0	\$0	\$0	\$0	\$0	\$0	\$0
Subtotal	\$0	\$13,475	\$0	\$13,476	\$0	\$0	\$0	\$0	\$26,951
			, 1						
Total	\$0	\$13,475	\$0	\$13,476	\$0	\$0	\$0	\$0	\$26,951

Page 252 of 514 2023-2026

Highway Preservation

Bridge Repair and Deck Replacement

TIP ID 16-0436-13 Year of Operation Ongoing

Agency Howard County Project Type Bridge repair/deck replacement

Project Category Highway Preservation Functional Class Varies

Conformity Status Exempt Physical Data Varies

CIP or CTP ID(s) Various projects Est. Total Cost \$18,011,000

Description:

This project is to repair/replace bridge decks with a mix of county match and federal funding. The project also includes emergency structure reconstruction. The following bridges are included: River Rd. over Rockburn Branch; Henryton Rd. over tributary to the Patapsco River; Pindell School Rd. over Hammond Branch; Daisy Rd. over Little Cattail Creek; Pfefferkorn Rd. over Middle Patuxent River; Carroll Mill Rd. over Benson Branch; Sheppard Lane over Middle Patuxent River; Watersville Rd. over Hay Meadow Branch; Henryton Rd. over tributary to Patapsco River; Old Montgomery Rd. over Lake Elkhorn Branch; Tamar Drive over Little Patuxent River; Snowden River Pkwy over Robert Fulton Dr (SB & NB); Guilford Rd. over Middle Patuxent River; Park Circle Drive over Deep Run; Broken Land Pkwy over Little Patuxent River. Cost increased \$3.5 million as a result of refined engineers estimates.

Justification:

This project will alleviate bridge deterioration and improve the safety and longevity of all bridges included in the bridge repair and rehabilitation program.

Owings Mills Pikesv Randallstown Ellicott City Columbia Elkridge Se 200 Burtonsville Laurel Aspen Hill

Connection to Long-Range Transportation Planning Goals:

1.C Improve System Safety -- Eliminate hazardous or substandard conditions.

2.A Improve and Maintain the Existing Infrastructure -- Improve the condition of roadway systems (pavement, bridges, tunnels).

Page 253 of 514 2023-2026



Highway Preservation

Bridge Repair and Deck Replacement

(Funding in Thousands)

Other

Phase	FY 2023 Federal Funds	FY 2023 Matching Funds	FY 2024 Federal Funds	FY 2024 Matching Funds	FY 2025 Federal Funds	FY 2025 Matching Funds	FY 2026 Federal Funds	FY 2026 Matching Funds	Total Four-Year Funding Request
CON	\$0	\$4,953	\$0	\$493	\$0	\$0	\$0	\$0	\$5,446
OTH	\$0	\$79	\$0	\$0	\$0	\$0	\$0	\$0	\$79
ENG	\$0	\$2,863	\$0	\$128	\$0	\$0	\$0	\$0	\$2,991
PL	\$0	\$0	\$0	\$0	\$0	\$0	\$0	\$0	\$0
ROW	\$0	\$310	\$0	\$0	\$0	\$0	\$0	\$0	\$310
Subtotal	\$0	\$8,205	\$0	\$621	\$0	\$0	\$0	\$0	\$8,826

Surface Transportation Block Grant Program

Phase	FY 2023 Federal Funds	FY 2023 Matching Funds	FY 2024 Federal Funds	FY 2024 Matching Funds	FY 2025 Federal Funds	FY 2025 Matching Funds	FY 2026 Federal Funds	FY 2026 Matching Funds	Total Four-Year Funding Request
CON	\$7,216	\$0	\$1,969	\$0	\$0	\$0	\$0	\$0	\$9,185
ОТН	\$0	\$0	\$0	\$0	\$0	\$0	\$0	\$0	\$0
ENG	\$0	\$0	\$0	\$0	\$0	\$0	\$0	\$0	\$0
PL	\$0	\$0	\$0	\$0	\$0	\$0	\$0	\$0	\$0
ROW	\$0	\$0	\$0	\$0	\$0	\$0	\$0	\$0	\$0
Subtotal	\$7,216	\$0	\$1,969	\$0	\$0	\$0	\$0	\$0	\$9,185
Total	\$7,216	\$8,205	\$1,969	\$621	\$0	\$0	\$0	\$0	\$18,011

Page 254 of 514 2023-2026

Highway Preservation

Replacement of Bridge No. HO-040 on Union Chapel Road over Cattail Creek

TIP ID 16-2201-13 **Year of Operation** 2025

Agency Howard County Project Type Bridge repair/deck replacement

Project Category Highway Preservation Functional Class Minor Arterial

Conformity Status Exempt Physical Data 2 to 2 lanes

CIP or CTP ID(s) B3857 **Est. Total Cost** \$2,900,000

Description:

This project includes the replacement of bridge number HO-040 on Union Chapel Road over Cattail Creek. Bridge width, sidewalks and shoulders will be evaluated during engineering.

Justification:

Replacement is necessary due to the bridge's multiple deficiencies that include substandard deck and superstructure. The bridge is currently rated in poor condition.

Ctenwood

Connection to Long-Range Transportation Planning Goals:

1.C Improve System Safety -- Eliminate hazardous or substandard conditions.

2.A Improve and Maintain the Existing Infrastructure -- Improve the condition of roadway systems (pavement, bridges, tunnels).

Page 255 of 514 2023-2026



Replacement of Bridge No. HO-040 on Union Chapel Road over Cattail Creek

(Funding in Thousands)

Surface Transportation Block Grant Program

Phase	FY 2023 Federal Funds	FY 2023 Matching Funds	FY 2024 Federal Funds	FY 2024 Matching Funds	FY 2025 Federal Funds	FY 2025 Matching Funds	FY 2026 Federal Funds	FY 2026 Matching Funds	Total Four-Year Funding Request
CON	\$0	\$0	\$0	\$0	\$1,600	\$400	\$0	\$0	\$2,000
ОТН	\$0	\$0	\$0	\$0	\$0	\$0	\$0	\$0	\$0
ENG	\$320	\$80	\$400	\$100	\$0	\$0	\$0	\$0	\$900
PL	\$0	\$0	\$0	\$0	\$0	\$0	\$0	\$0	\$0
ROW	\$0	\$0	\$0	\$0	\$0	\$0	\$0	\$0	\$0
Subtotal	\$320	\$80	\$400	\$100	\$1,600	\$400	\$0	\$0	\$2,900
			1						
Total	\$320	\$80	\$400	\$100	\$1,600	\$400	\$0	\$0	\$2,900

Page 256 of 514 2023-2026



Highway Capacity

National Highway System

I-95 Fort McHenry Tunnel: Port Covington Access

TIP ID 22-1901-45 **Year of Operation** 2029

Agency Maryland Transportation Authority Project Type Interchange ramp added or widened

Project Category Highway Capacity Functional Class Interstate

Conformity Status Not Exempt Physical Data 7 miles, 8 lanes

CIP or CTP ID(s) MDTA-9 **Est. Total Cost** \$495,000,000

Description:

MDTA and Baltimore City have developed a suite of improvements to I-95 ramps and other nearby transportation facilities to support ongoing and planned redevelopment of the Port Covington peninsula in South Baltimore and to address traffic needs in the Port Covington area. The study limits for these improvements are Caton Avenue to the Fort McHenry Tunnel, involving approximately seven miles of I-95 and sections of Hanover Street, McComas Street and Key Highway. The total project cost is estimated to be \$495 million, with completion anticipated in 2029. The first phase of this project was MDTA's funding and oversight of the project's planning, with a NEPA study that is anticipated to be complete in 2022. Future planning efforts will be funded by a private developer. MDTA construction funding is anticipated in FY 2025 and would be MDTA's match for a potential future INFRA Grant.

Justification:

The improvements will support local and regional economic development in Baltimore and the region. They will improve connectivity to existing land uses along the I-95 corridor and major local roads, including Hanover Street, McComas Street, and Key Highway. The improvements will also increase access to planned development that is envisioned for the Port Covington peninsula, and as described in the Port Covington Master Plan, thereby increasing connectivity to planned residential development, businesses, waterways, parks, and new transit facilities on improved street grids.

Connection to Long-Range Transportation Planning Goals:

- 3.G Improve Accessibility -- Improve system connectivity and continuity among modes and across boundaries.
- 4. Increase Mobility
- 7.E Promote Prosperity and Economic Opportunity -- Improve access to existing communities and regional generators of economic activity.



Page 257 of 514 2023-2026



Highway Capacity

National Highway System

I-95 Fort McHenry Tunnel: Port Covington Access

(Funding in Thousands)

Other

Phase	FY 2023 Federal Funds	FY 2023 Matching Funds	FY 2024 Federal Funds	FY 2024 Matching Funds	FY 2025 Federal Funds	FY 2025 Matching Funds	FY 2026 Federal Funds	FY 2026 Matching Funds	Total Four-Year Funding Request
CON	\$0	\$0	\$0	\$0	\$0	\$5,500	\$0	\$0	\$5,500
ОТН	\$0	\$0	\$0	\$0	\$0	\$0	\$0	\$0	\$0
ENG	\$0	\$0	\$0	\$0	\$0	\$0	\$0	\$0	\$0
PL	\$0	\$0	\$0	\$0	\$0	\$0	\$0	\$0	\$0
ROW	\$0	\$0	\$0	\$0	\$0	\$0	\$0	\$0	\$0
Subtotal	\$0	\$0	\$0	\$0	\$0	\$5,500	\$0	\$0	\$5,500
Total	\$0	\$0	\$0	\$0	\$0	\$5,500	\$0	\$0	\$5,500

Page 258 of 514 2023-2026



Highway Preservation

National Highway System

I-895/Baltimore Harbor Tunnel Toll Plaza and Interchange Improvements

TIP ID 22-2201-19 **Year of Operation** 2027

Agency Maryland Transportation Authority Project Type Other

Project Category Highway Preservation Functional Class Interstate

Conformity Status Not Exempt Physical Data 4 mainline lanes maintained, 4 new 0.7 mile CD lanes

CIP or CTP ID(s) MDTA-19 **Est. Total Cost** \$102,000,000

Description:

The I-895/Baltimore Harbor Tunnel Toll Plaza and Interchange Improvements Project includes the removal of the toll booths and installation of an overhead gantry at the I-895/Baltimore Harbor Tunnel Toll Plaza. The project will provide two lanes of barrier-separated mainline through-traffic in each direction along I-895 between the K-Truss bridge and the Baltimore Harbor Tunnel. In addition, a two lane barrier-separated collector distributor road will be installed in each direction adjacent to the mainline traffic lane between the I-895 interchanges with Frankfurst Avenue and Childs Street. The proposed mainline I-895 modifications include replacing and raising the I-895 bridge over Frankfurst Avenue, replacing the I-895 bridge over Childs Street, and removing the I-895 bridge over the toll facility campus storage area. The project is funded with MDTA toll revenues.

Justification:

This project will improve travel speeds by eliminating vehicle queues and maintaining a consistent number of travel lanes on I-895 between the K-Truss bridge and the tunnel. It will also improve safety by reducing crash risk and MDTA employee exposure to traffic flows. The risk of bridge strikes and associated repairs will be reduced as well. Finally, fuel consumption and vehicle emissions will be reduced by providing more constant travel speeds.



Connection to Long-Range Transportation Planning Goals:

- 1.B Improve System Safety -- Apply safety-related management and operations techniques.
- 2.A Improve and Maintain the Existing Infrastructure -- Improve the condition of roadway systems (pavement, bridges, tunnels).
- 5.D Conserve and Enhance the Environment -- Reduce greenhouse gas emissions in accordance with state and local sustainability and climate change plans.

Page 259 of 514 2023-2026



Highway Preservation

National Highway System

I-895/Baltimore Harbor Tunnel Toll Plaza and Interchange Improvements

(Funding in Thousands)

Other

Phase	FY 2023 Federal Funds	FY 2023 Matching Funds	FY 2024 Federal Funds	FY 2024 Matching Funds	FY 2025 Federal Funds	FY 2025 Matching Funds	FY 2026 Federal Funds	FY 2026 Matching Funds	Total Four-Year Funding Request
CON	\$0	\$0	\$0	\$0	\$0	\$22,665	\$0	\$31,664	\$54,329
отн	\$0	\$0	\$0	\$0	\$0	\$0	\$0	\$0	\$0
ENG	\$0	\$1,000	\$0	\$700	\$0	\$0	\$0	\$0	\$1,700
PL	\$0	\$0	\$0	\$0	\$0	\$0	\$0	\$0	\$0
ROW	\$0	\$0	\$0	\$0	\$0	\$0	\$0	\$0	\$0
Subtotal	\$0	\$1,000	\$0	\$700	\$0	\$22,665	\$0	\$31,664	\$56,029
			1						
Total	\$0	\$1,000	\$0	\$700	\$0	\$22,665	\$0	\$31,664	\$56,029

Page 260 of 514 2023-2026



Highway Capacity

National Highway System

I-95 Express Toll Lanes Northbound Extension

TIP ID 25-1801-41 **Year of Operation** 2027

Agency Maryland Transportation Authority Project Type Roadway widening

Project Category Highway Capacity Functional Class Interstate

Conformity Status Not Exempt Physical Data 11.25 miles, 6 to 8 lanes

CIP or CTP ID(s) MDTA-1 **Est. Total Cost** \$1,100,000,000

Description:

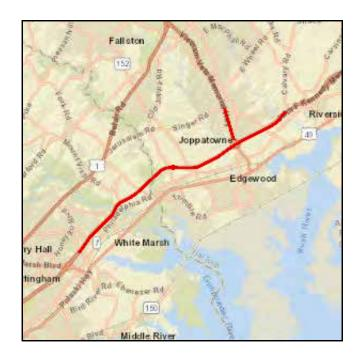
The I-95 Express Toll Lanes (ETL) Northbound Extension project is the first phase of implementation of I-95 Section 200. The project is funded by MDTA toll revenues and includes the provision of two additional ETLs on I-95 from north of MD 43 to north of MD 24, a distance of more than 11 miles. Tolls are expected to be collected automatically at highway speeds using E-ZPass or Video Tolling. The project also includes: reconstruction of the I-95 interchanges at MD 152 and MD 24 along with a 1.7 mile auxiliary lane between the interchanges; widening MD 24 from two to three lanes from MD 924 to north of Singer Road; reconstruction of the overpasses at Raphel, Bradshaw, Old Joppa, Clayton, and Abingdon roads; construction of five noise walls; widening the I-95 northbound bridges over the Big and Little Gunpowder Falls and Winters Run; environmental mitigation; and additional safety improvements.

Justification:

The ETLs project will bring much needed traffic relief to one of the most congested portions of I-95 in Baltimore and Harford counties. Traffic operations on northbound I-95 beyond the current MD 43 Express Toll Lanes terminus experience routine congestion during peak hours. The improvements will address capacity concerns, improve safety, and allow for better incident management and maintenance activities. An Intelligent Transportation System (ITS) will allow MDTA to better operate the ETLs and general purpose lanes while addressing transportation safety along I-95. The construction of additional noise walls will address community needs.

Connection to Long-Range Transportation Planning Goals:

- 1.B Improve System Safety -- Apply safety-related management and operations techniques.
- 2.B Improve and Maintain the Existing Infrastructure -- Replace traffic signals and ITS elements.
- 4. Increase Mobility
- 4.D Increase Mobility -- Apply mobility-related management and operations techniques.



Page 261 of 514 2023-2026



Highway Capacity

National Highway System

I-95 Express Toll Lanes Northbound Extension

(Funding in Thousands)

Other

Phase	FY 2023 Federal Funds	FY 2023 Matching Funds	FY 2024 Federal Funds	FY 2024 Matching Funds	FY 2025 Federal Funds	FY 2025 Matching Funds	FY 2026 Federal Funds	FY 2026 Matching Funds	Total Four-Year Funding Request
CON	\$0	\$215,709	\$0	\$178,457	\$0	\$116,985	\$0	\$106,249	\$617,400
ОТН	\$0	\$0	\$0	\$0	\$0	\$0	\$0	\$0	\$0
ENG	\$0	\$6,647	\$0	\$3,418	\$0	\$1,066	\$0	\$117	\$11,248
PL	\$0	\$0	\$0	\$0	\$0	\$0	\$0	\$0	\$0
ROW	\$0	\$750	\$0	\$100	\$0	\$0	\$0	\$0	\$850
Subtotal	\$0	\$223,106	\$0	\$181,975	\$0	\$118,051	\$0	\$106,366	\$629,498
Total	\$0	\$223,106	\$0	\$181,975	\$0	\$118,051	\$0	\$106,366	\$629,498

Page 262 of 514 2023-2026



Highway Capacity
National Highway System

I-95 Southbound Part-Time Shoulder Usage

TIP ID 25-2101-41 **Year of Operation** 2026

Agency Maryland Transportation Authority Project Type Roadway widening

Project Category Highway Capacity Functional Class Interstate

Conformity Status Not Exempt Physical Data 4.7 miles, 3 to 4 lanes (3 + Left Shoulder)

CIP or CTP ID(s) Est. Total Cost \$25,300,000

Description:

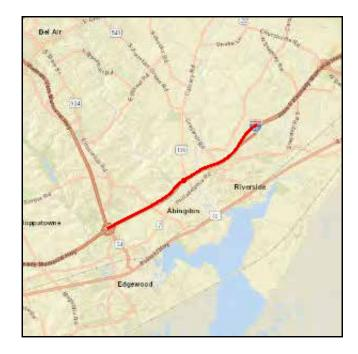
This project will provide for the part-time use of the 12' left shoulder along I-95 southbound between the Maryland House Travel Plaza to north of the MD 24 overpass. It requires restriping I-95 southbound lanes and pavement improvements to the left shoulder lane for approximately 4.7 miles in Harford County. The project will also include the installation of intelligent transportation systems (ITS) devices to deploy a new ITS system, including lane-use control gantries, closed-circuit television cameras, traffic detectors, and dynamic message signs. It will allow for the left shoulder to be dynamically opened and closed based on traffic conditions. The project is funded by MDTA toll revenues. Project was delayed by one year due to decreased revenues resulting from the pandemic. Cost has increased as design has progressed.

Justification:

This project will address existing and recurring congestion and safety issues during summer weekends by providing additional capacity on a part-time, as needed basis along I-95 southbound between the Maryland House Travel Plaza and MD 24. It will improve safety by providing additional capacity to reduce congestion-related crashes, as well as reducing potential conflicts at the entrance ramp from Maryland House. This project is an interim phase of implementation of I-95 Section 200 and is the first phase of the I-95 Express Toll Lanes (ETL) Southbound Extension project. The phasing of the project will allow for maximum benefits to be provided in the interim, while minimizing impacts from future construction of the I-95 Express Toll Lanes (ETL) Southbound Extension project.

Connection to Long-Range Transportation Planning Goals:

- 1.B Improve System Safety -- Apply safety-related management and operations techniques.
- 2.B Improve and Maintain the Existing Infrastructure -- Replace traffic signals and ITS elements.
- 4. Increase Mobility
- 4.D Increase Mobility -- Apply mobility-related management and operations techniques.



Page 263 of 514 2023-2026

Maryland Transportation Authority

2023 - 2026 Transportation Improvement Program

Highway Capacity

National Highway System

I-95 Southbound Part-Time Shoulder Usage

(Funding in Thousands)

Other

Phase	FY 2023 Federal Funds	FY 2023 Matching Funds	FY 2024 Federal Funds	FY 2024 Matching Funds	FY 2025 Federal Funds	FY 2025 Matching Funds	FY 2026 Federal Funds	FY 2026 Matching Funds	Total Four-Year Funding Request
CON	\$0	\$0	\$0	\$852	\$0	\$12,373	\$0	\$8,511	\$21,736
OTH	\$0	\$0	\$0	\$0	\$0	\$0	\$0	\$0	\$0
ENG	\$0	\$1,127	\$0	\$0	\$0	\$0	\$0	\$0	\$1,127
PL	\$0	\$0	\$0	\$0	\$0	\$0	\$0	\$0	\$0
ROW	\$0	\$0	\$0	\$0	\$0	\$0	\$0	\$0	\$0
Subtotal	\$0	\$1,127	\$0	\$852	\$0	\$12,373	\$0	\$8,511	\$22,863
			1						
Total	\$0	\$1,127	\$0	\$852	\$0	\$12,373	\$0	\$8,511	\$22,863

Page 264 of 514 2023-2026



Dundalk Marine Terminal Resiliency and Flood Mitigation Improvements

TIP ID 30-2101-82 **Year of Operation** 2026

Agency Maryland Port Administration Project Type Facility rehabilitation

Project Category Ports Functional Class NA

Conformity Status Exempt Physical Data NA

CIP or CTP ID(s) MPA-10 **Est. Total Cost** \$42,200,000

Description:

This project will enable MDOT MPA to provide resiliency and flood mitigation improvements at the Dundalk Marine Terminal (DMT). The project will install sea curbs to prevent the terminal from flooding during storm surges; install back flow preventers on 15 existing storm drain outfalls to prevent storm surges from flooding low level areas on the terminals; and install a new 10' by 5' concrete box culvert to increase the capacity of the existing collection system to handle extreme rainfall events.

MDOT is providing a total of \$26.7 million in state matching funds, with improvements continuing through FY 2026. Engineering for the project is complete.

Justification:

The project will provide critical flood mitigation improvements at DMT by making improvements to the DMT's infrastructure. The project will reduce the risk of cargo losses due to storm surge and rainfall flooding at the Port's largest and most general cargo facility. The project will also create a more resilient marine terminal and increase the efficiency of cargo movement at the terminal.

Dundalk *** Dundalk ** Dundalk *** Dundalk *** Dundalk *** Dundalk *** Dundalk ** Dundalk **

Connection to Long-Range Transportation Planning Goals:

5.B Conserve and Enhance the Environment -- Reduce surface runoff.

6.G Improve System Security -- Plan for transportation-related effects of climate change.

Page 265 of 514 2023-2026





Dundalk Marine Terminal Resiliency and Flood Mitigation Improvements

(Funding in Thousands)

Better Utilizing Investments to Leverage Development (BUILD) Discretionary Grant Program

Phase	FY 2023 Federal Funds	FY 2023 Matching Funds	FY 2024 Federal Funds	FY 2024 Matching Funds	FY 2025 Federal Funds	FY 2025 Matching Funds	FY 2026 Federal Funds	FY 2026 Matching Funds	Total Four-Year Funding Request
CON	\$3,480	\$10,810	\$3,390	\$9,050	\$2,220	\$5,920	\$910	\$2,420	\$38,200
ОТН	\$0	\$0	\$0	\$0	\$0	\$0	\$0	\$0	\$0
ENG	\$0	\$0	\$0	\$0	\$0	\$0	\$0	\$0	\$0
PL	\$0	\$0	\$0	\$0	\$0	\$0	\$0	\$0	\$0
ROW	\$0	\$0	\$0	\$0	\$0	\$0	\$0	\$0	\$0
Subtotal	\$3,480	\$10,810	\$3,390	\$9,050	\$2,220	\$5,920	\$910	\$2,420	\$38,200
Total	\$3,480	\$10,810	\$3,390	\$9,050	\$2,220	\$5,920	\$910	\$2,420	\$38,200

Page 266 of 514 2023-2026



Port of Baltimore Rail Capacity Modernization Project

TIP ID 30-2301-83 **Year of Operation** 2026

Agency Maryland Port Administration Project Type Facility expansion

Project Category Ports Functional Class NA

Conformity Status Exempt Physical Data NA

CIP or CTP ID(s) MPA-TBA Est. Total Cost \$22,400,000

Description:

This project will modernize the intermodal yard infrastructure and support increased demand for double stacked trains of containerized cargo at the Intermodal Container Transfer Facility (ICTF) adjacent to Seagirt Marine Terminal. The project will construct four new working tracks totaling 17,670 track feet and two crane beam rails totaling 7,160 feet that will be used to a Rail Mounted Gantry crane.

Justification:

The project will upgrade the ICTF infrastructure to achieve a higher level of safety; invest in infrastructure to that will reduce emissions and promote energy efficiency; and add capacity to compliment the Howard Street Tunnel project.

Dundalk Part Ave Part Ave

Connection to Long-Range Transportation Planning Goals:

7.F Promote Prosperity and Economic Opportunity -- Provide context-sensitive infrastructure and facilities.

Page 267 of 514 2023-2026

Ports

Port of Baltimore Rail Capacity Modernization Project

(Funding in Thousands)

Consolidated Rail Infrastructure and Safety Improvement Discretionary Grant

Phase	FY 2023 Federal Funds	FY 2023 Matching Funds	FY 2024 Federal Funds	FY 2024 Matching Funds	FY 2025 Federal Funds	FY 2025 Matching Funds	FY 2026 Federal Funds	FY 2026 Matching Funds	Total Four-Year Funding Request
CON	\$0	\$0	\$11,850	\$5,050	\$3,830	\$1,640	\$0	\$0	\$22,370
OTH	\$0	\$0	\$0	\$0	\$0	\$0	\$0	\$0	\$0
ENG	\$0	\$0	\$0	\$0	\$0	\$0	\$0	\$0	\$0
PL	\$0	\$0	\$0	\$0	\$0	\$0	\$0	\$0	\$0
ROW	\$0	\$0	\$0	\$0	\$0	\$0	\$0	\$0	\$0
Subtotal	\$0	\$0	\$11,850	\$5,050	\$3,830	\$1,640	\$0	\$0	\$22,370
			1						
Total	\$0	\$0	\$11,850	\$5,050	\$3,830	\$1,640	\$0	\$0	\$22,370

Page 268 of 514 2023-2026



Ports

National Highway System

Howard Street Tunnel

TIP ID **Year of Operation** 2025 32-2101-83

Maryland Port Administration **Project Type** Facility expansion Agency

Project Category Ports **Functional Class** NA

Conformity Status Physical Data 1.7 miles Exempt

CIP or CTP ID(s) MPA-13 Est. Total Cost \$466,000,000

Description:

The project will create double-stack rail access to and from the Port of Baltimore. It consists of reconstructing the 125-year-old Howard Street Tunnel in Baltimore. This work is being done in conjunction with improving the vertical clearance of 22 bridges between Baltimore and Philadelphia to create a double-stack rail corridor to and from the Port of Baltimore and along the entire East Coast. Double-stack service is expected to begin in early 2025.

The project is funded with a federal INFRA grant along with matching funds from the state of Maryland (\$202.5 million) and CSX (\$113 million).

Justification:

The project is needed to provide a more efficient way to move containerized cargo to and from the Port of Baltimore, addressing a long-standing bottleneck in the national rail network. The improved tunnel will allow the Port of Baltimore to attract more containers, resulting in additional jobs and economic growth for the region. It will result in significant public benefits such as reduced highway congestion, increased roadway safety, decreased fuel consumption and improved air quality.

Preston St a Biddle St MonumentSt Baltimore at Baltimore St

Connection to Long-Range Transportation Planning Goals:

2.A Improve and Maintain the Existing Infrastructure -- Improve the condition of roadway systems (pavement, bridges, tunnels).

7.E Promote Prosperity and Economic Opportunity -- Improve access to existing communities and regional generators of economic activity.

7.F Promote Prosperity and Economic Opportunity -- Provide context-sensitive infrastructure and facilities.

Page 269 of 514

2023-2026

Maryland Port Administration

2023 - 2026 Transportation Improvement Program

Ports

National Highway System

Howard Street Tunnel

(Funding in Thousands)

Infrastructure for Rebuilding America (INFRA) Discretionary Grant Program

Phase	FY 2023 Federal Funds	FY 2023 Matching Funds	FY 2024 Federal Funds	FY 2024 Matching Funds	FY 2025 Federal Funds	FY 2025 Matching Funds	FY 2026 Federal Funds	FY 2026 Matching Funds	Total Four-Year Funding Request
CON	\$40,000	\$120,392	\$40,000	\$64,492	\$35,000	\$88,991	\$0	\$0	\$388,875
ОТН	\$0	\$0	\$0	\$0	\$0	\$0	\$0	\$0	\$0
ENG	\$0	\$0	\$0	\$0	\$0	\$0	\$0	\$0	\$0
PL	\$0	\$0	\$0	\$0	\$0	\$0	\$0	\$0	\$0
ROW	\$0	\$0	\$0	\$0	\$0	\$0	\$0	\$0	\$0
Subtotal	\$40,000	\$120,392	\$40,000	\$64,492	\$35,000	\$88,991	\$0	\$0	\$388,875
Total	\$40,000	\$120,392	\$40,000	\$64,492	\$35,000	\$88,991	\$0	\$0	\$388,875

Page 270 of 514 2023-2026

Urban Transit Systems - Capital Assistance

TIP ID 40-1602-05 Year of Operation Ongoing

Agency MTA - Transit Project Type Fleet improvement

Project Category Emission Reduction Strategy Functional Class NA

Conformity Status Exempt Physical Data NA

CIP or CTP ID(s) N/A **Est. Total Cost** \$3,405,000

Description:

Capital assistance for the purchase of vehicles, equipment, and facilities, for Harford County (Harford County Transportation Services). Planned purchases include a heavy duty bus replacement, continued preventive maintenance, and 4 small bus replacements.

Justification:

Urban transit capital assistance will enable Harford County locally operated transportation systems to operate such that local needs for service can be met.

Connection to Long-Range Transportation Planning Goals:

2.C Improve and Maintain the Existing Infrastructure -- Maintain/replace transit vehicles.

3.A Improve Accessibility -- Increase transportation alternatives for all segments of the population. 5.A Conserve and Enhance the Environment -- Provide alternatives to single-occupant passenger vehicles / apply emission reduction technologies.



MTA - Transit

2023 - 2026 Transportation Improvement Program

Emission Reduction Strategy

Urban Transit Systems - Capital Assistance

(Funding in Thousands)

Section 5307 Urbanized Area Formula Program (funding for capital projects)

Phase	FY 2023 Federal Funds	FY 2023 Matching Funds	FY 2024 Federal Funds	FY 2024 Matching Funds	FY 2025 Federal Funds	FY 2025 Matching Funds	FY 2026 Federal Funds	FY 2026 Matching Funds	Total Four-Year Funding Request
CON	\$0	\$0	\$0	\$0	\$0	\$0	\$0	\$0	\$0
OTH	\$1,060	\$265	\$533	\$133	\$533	\$133	\$0	\$0	\$2,657
ENG	\$0	\$0	\$0	\$0	\$0	\$0	\$0	\$0	\$0
PL	\$0	\$0	\$0	\$0	\$0	\$0	\$0	\$0	\$0
ROW	\$0	\$0	\$0	\$0	\$0	\$0	\$0	\$0	\$0
Subtotal	\$1,060	\$265	\$533	\$133	\$533	\$133	\$0	\$0	\$2,657

Section 5339 (Bus and Bus Facilities Formula Program)

Phase	FY 2023 Federal Funds	FY 2023 Matching Funds	FY 2024 Federal Funds	FY 2024 Matching Funds	FY 2025 Federal Funds	FY 2025 Matching Funds	FY 2026 Federal Funds	FY 2026 Matching Funds	Total Four-Year Funding Request
CON	\$0	\$0	\$0	\$0	\$0	\$0	\$0	\$0	\$0
ОТН	\$333	\$83	\$133	\$33	\$133	\$33	\$0	\$0	\$748
ENG	\$0	\$0	\$0	\$0	\$0	\$0	\$0	\$0	\$0
PL	\$0	\$0	\$0	\$0	\$0	\$0	\$0	\$0	\$0
ROW	\$0	\$0	\$0	\$0	\$0	\$0	\$0	\$0	\$0
Subtotal	\$333	\$83	\$133	\$33	\$133	\$33	\$0	\$0	\$748
Total	\$1,393	\$348	\$666	\$166	\$666	\$166	\$0	\$0	\$3,405

Page 272 of 514 2023-2026



Bus and Paratransit Vehicle Overhaul and Replacement

TIP ID 40-1802-05 Year of Operation Ongoing

Agency MTA - Transit Project Type Fleet improvement

Project Category Emission Reduction Strategy Functional Class NA

Conformity Status Exempt Physical Data NA

CIP or CTP ID(s) Multiple Est. Total Cost \$126,197,000

Description:

This project provides routine replacement of buses past their useful service life. Planned purchases include 310, 40-foot clean diesel buses and 40, 60-foot clean diesel articulated buses. MDOT MTA will also proactively repair and replace bus components, including the vehicle engine, battery, brakes, suspension, body, paint, wheelchair/ADA, electrical, pneumatic systems, and other components as needed. Hybrid electric bus batteries near the end of their useful life will be replaced. Project also covers the purchase of paratransit vehicles under MTA's Mobility program. In FY22, MTA will purchase 25 large cutaway vehicles and 75 Compact SUV Hybrids vehicles. Mobility is a specialized door-to-door service for people with disabilities who are not able to ride fixed route public transportation, including lift equipped buses. In addition to the matching funds listed, MTA has committed \$117.5 million in state dollars.

Justification:

In order to reduce operating and maintenance costs, the MTA is committed to procuring new buses to support fleet capacity requirements and to replace aging equipment. This systematic replacement reduces high out of commission rates and the excessive major repair problems that arise from retaining buses beyond their economic life. Replacement with clean diesel buses helps meet higher federal emissions standards. To improve bus reliability, the mini overhaul program for bus vehicles will simultaneously increase vehicle lifespan, improve maintenance efficiency, reduce mechanical breakdowns, mitigate safety risks, develop the workforce through training, and create cost savings. Funds are also needed to provide paratransit vehicles within the Baltimore region. MTA's Mobility program satisfies the American with Disabilities Act (ADA) provisions adopted by the Federal Transit Administration.

Connection to Long-Range Transportation Planning Goals:

- 2.C Improve and Maintain the Existing Infrastructure -- Maintain/replace transit vehicles.
- 3.A Improve Accessibility -- Increase transportation alternatives for all segments of the population.
- 3.B Improve Accessibility -- Improve ADA-related conditions for pedestrians / transit riders.
- 5.A Conserve and Enhance the Environment -- Provide alternatives to single-occupant passenger vehicles / apply emission reduction technologies.



MTA - Transit

2023 - 2026 Transportation Improvement Program

Emission Reduction Strategy

Bus and Paratransit Vehicle Overhaul and Replacement

(Funding in Thousands)

Section 5307 Urbanized Area Formula Program (funding for capital projects)

Phase	FY 2023 Federal Funds	FY 2023 Matching Funds	FY 2024 Federal Funds	FY 2024 Matching Funds	FY 2025 Federal Funds	FY 2025 Matching Funds	FY 2026 Federal Funds	FY 2026 Matching Funds	Total Four-Year Funding Request
CON	\$5,327	\$1,331	\$11,136	\$2,784	\$14,643	\$3,660	\$0	\$0	\$38,881
OTH	\$0	\$0	\$0	\$0	\$0	\$0	\$0	\$0	\$0
ENG	\$0	\$0	\$0	\$0	\$0	\$0	\$0	\$0	\$0
PL	\$0	\$0	\$0	\$0	\$0	\$0	\$0	\$0	\$0
ROW	\$0	\$0	\$0	\$0	\$0	\$0	\$0	\$0	\$0
Subtotal	\$5,327	\$1,331	\$11,136	\$2,784	\$14,643	\$3,660	\$0	\$0	\$38,881

Page 274 of 514 2023-2026



Bus and Paratransit Vehicle Overhaul and Replacement

(Funding in Thousands)

Section 5339 (Bus and Bus Facilities Formula Program)

Phase	FY 2023 Federal Funds	FY 2023 Matching Funds	FY 2024 Federal Funds	FY 2024 Matching Funds	FY 2025 Federal Funds	FY 2025 Matching Funds	FY 2026 Federal Funds	FY 2026 Matching Funds	Total Four-Year Funding Request
CON	\$5,511	\$1,377	\$4,241	\$1,060	\$5,387	\$1,346	\$325	\$81	\$19,328
OTH	\$0	\$0	\$0	\$0	\$0	\$0	\$0	\$0	\$0
ENG	\$0	\$0	\$0	\$0	\$0	\$0	\$0	\$0	\$0
PL	\$0	\$0	\$0	\$0	\$0	\$0	\$0	\$0	\$0
ROW	\$0	\$0	\$0	\$0	\$0	\$0	\$0	\$0	\$0
Subtotal	\$5,511	\$1,377	\$4,241	\$1,060	\$5,387	\$1,346	\$325	\$81	\$19,328

Congestion Mitigation and Air Quality

Phase	FY 2023 Federal Funds	FY 2023 Matching Funds	FY 2024 Federal Funds	FY 2024 Matching Funds	FY 2025 Federal Funds	FY 2025 Matching Funds	FY 2026 Federal Funds	FY 2026 Matching Funds	Total Four-Year Funding Request
CON	\$23,247	\$5,811	\$13,178	\$3,294	\$2,078	\$519	\$15,889	\$3,972	\$67,988
OTH	\$0	\$0	\$0	\$0	\$0	\$0	\$0	\$0	\$0
ENG	\$0	\$0	\$0	\$0	\$0	\$0	\$0	\$0	\$0
PL	\$0	\$0	\$0	\$0	\$0	\$0	\$0	\$0	\$0
ROW	\$0	\$0	\$0	\$0	\$0	\$0	\$0	\$0	\$0
Subtotal	\$23,247	\$5,811	\$13,178	\$3,294	\$2,078	\$519	\$15,889	\$3,972	\$67,988
'			, 1						
Total	\$34,085	\$8,519	\$28,555	\$7,138	\$22,108	\$5,525	\$16,214	\$4,053	\$126,197

Page 275 of 514 2023-2026



Rural Transit Systems - Capital Assistance

TIP ID 40-9501-05 Year of Operation Ongoing

Agency MTA - Transit Project Type Fleet improvement

Project Category Emission Reduction Strategy Functional Class NA

Conformity Status Exempt Physical Data NA

CIP or CTP ID(s) Multiple Est. Total Cost \$1,263,000

Description:

Capital assistance to small transit systems located throughout the Baltimore region to purchase vehicles, equipment and facilities. Baltimore region transit systems include Anne Arundel County and Baltimore County (Baltimore County Office on Aging), Carroll County (Carroll Transit), and Howard County (Howard Transit). The planned purchases are heavy duty and small bus replacements as well as expansions to small cutaway and medium buses.

Justification:

Capital assistance will enable rural transit systems throughout the region to operate such that local demand for service can be met. These rural systems are important components of the regional transportation network.

Connection to Long-Range Transportation Planning Goals:

- 2.C Improve and Maintain the Existing Infrastructure -- Maintain/replace transit vehicles.
- 3.A Improve Accessibility -- Increase transportation alternatives for all segments of the population. 5.A Conserve and Enhance the Environment -- Provide alternatives to single-occupant passenger vehicles / apply emission reduction technologies.



Page 276 of 514 2023-2026

MTA - Transit

2023 - 2026 Transportation Improvement Program

Emission Reduction Strategy

Rural Transit Systems - Capital Assistance

(Funding in Thousands)

Section 5339 (Bus and Bus Facilities Formula Program)

Phase	FY 2023 Federal Funds	FY 2023 Matching Funds	FY 2024 Federal Funds	FY 2024 Matching Funds	FY 2025 Federal Funds	FY 2025 Matching Funds	FY 2026 Federal Funds	FY 2026 Matching Funds	Total Four-Year Funding Request
CON	\$1,011	\$252	\$0	\$0	\$0	\$0	\$0	\$0	\$1,263
ОТН	\$0	\$0	\$0	\$0	\$0	\$0	\$0	\$0	\$0
ENG	\$0	\$0	\$0	\$0	\$0	\$0	\$0	\$0	\$0
PL	\$0	\$0	\$0	\$0	\$0	\$0	\$0	\$0	\$0
ROW	\$0	\$0	\$0	\$0	\$0	\$0	\$0	\$0	\$0
Subtotal	\$1,011	\$252	\$0	\$0	\$0	\$0	\$0	\$0	\$1,263
Total	\$1,011	\$252	\$0	\$0	\$0	\$0	\$0	\$0	\$1,263

Page 277 of 514 2023-2026



Small Urban Transit Systems - Capital Assistance

TIP ID 40-9502-05 Year of Operation Ongoing

Agency MTA - Transit Project Type Fleet improvement

Project Category Emission Reduction Strategy Functional Class NA

Conformity Status Exempt Physical Data NA

CIP or CTP ID(s) NA Est. Total Cost \$1,945,000

Description:

Capital assistance to small urban transit systems throughout the region to purchase vehicles, equipment, and facilities. The Baltimore region's small urban transit system includes Carroll Transit System, Anne Arundel County, The City of Annapolis, and Howard County. Planned purchases include 2 small bus replacements, a mini van replacement, 2 heavy duty bus replacements, and continued preventative maintenance.

Justification:

Small urban transit capital assistance will enable locally operated transportation systems to operate such that local needs for services can be met. The small urban systems are important components of the regional transportation network.

Connection to Long-Range Transportation Planning Goals:

- 2.C Improve and Maintain the Existing Infrastructure -- Maintain/replace transit vehicles.
- 3.A Improve Accessibility -- Increase transportation alternatives for all segments of the population.
- 5.A Conserve and Enhance the Environment -- Provide alternatives to single-occupant passenger vehicles / apply emission reduction technologies.

Page 278 of 514 2023-2026



Small Urban Transit Systems - Capital Assistance

(Funding in Thousands)

Section 5307 Urbanized Area Formula Program (funding for capital projects)

Phase	FY 2023 Federal Funds	FY 2023 Matching Funds	FY 2024 Federal Funds	FY 2024 Matching Funds	FY 2025 Federal Funds	FY 2025 Matching Funds	FY 2026 Federal Funds	FY 2026 Matching Funds	Total Four-Year Funding Request
CON	\$0	\$0	\$0	\$0	\$0	\$0	\$0	\$0	\$0
OTH	\$160	\$40	\$160	\$40	\$160	\$40	\$0	\$0	\$600
ENG	\$0	\$0	\$0	\$0	\$0	\$0	\$0	\$0	\$0
PL	\$0	\$0	\$0	\$0	\$0	\$0	\$0	\$0	\$0
ROW	\$0	\$0	\$0	\$0	\$0	\$0	\$0	\$0	\$0
Subtotal	\$160	\$40	\$160	\$40	\$160	\$40	\$0	\$0	\$600

Section 5339 (Bus and Bus Facilities Formula Program)

Phase	FY 2023 Federal Funds	FY 2023 Matching Funds	FY 2024 Federal Funds	FY 2024 Matching Funds	FY 2025 Federal Funds	FY 2025 Matching Funds	FY 2026 Federal Funds	FY 2026 Matching Funds	Total Four-Year Funding Request
CON	\$0	\$0	\$0	\$0	\$0	\$0	\$0	\$0	\$0
OTH	\$756	\$189	\$160	\$40	\$160	\$40	\$0	\$0	\$1,345
ENG	\$0	\$0	\$0	\$0	\$0	\$0	\$0	\$0	\$0
PL	\$0	\$0	\$0	\$0	\$0	\$0	\$0	\$0	\$0
ROW	\$0	\$0	\$0	\$0	\$0	\$0	\$0	\$0	\$0
Subtotal	\$756	\$189	\$160	\$40	\$160	\$40	\$0	\$0	\$1,345
			1						
Total	\$916	\$229	\$320	\$80	\$320	\$80	\$0	\$0	\$1,945

Page 279 of 514 2023-2026

Emission Reduction Strategy

Ridesharing - Baltimore Region

TIP ID 40-9901-01 Year of Operation Ongoing

Agency MTA - Transit Project Type Ridesharing

Project Category Emission Reduction Strategy Functional Class NA

Conformity Status Exempt Physical Data NA

CIP or CTP ID(s) Multiple Est. Total Cost \$2,004,000

Description:

The ridesharing project covers the activities of the ridesharing program in all jurisdictions in the Baltimore region, including the Guaranteed Ride Home (GRH) Program. Entities eligible to receive funding include Baltimore City, the Baltimore Metropolitan Council, and Anne Arundel, Howard, and Harford counties.

Justification:

The Maryland Ridesharing Program promotes the use of alternatives to the single occupant vehicle through mass transit, carpools, and vanpools with financial assistance under the Rideshare/Commuter Assistance Program. Funding is provided to eligible entities to assist with the promotion and management of their Rideshare Program.

Connection to Long-Range Transportation Planning Goals:

3.A Improve Accessibility -- Increase transportation alternatives for all segments of the population. 5.A Conserve and Enhance the Environment -- Provide alternatives to single-occupant passenger vehicles / apply emission reduction technologies.

5.D Conserve and Enhance the Environment -- Reduce greenhouse gas emissions in accordance with state and local sustainability and climate change plans.



Page 280 of 514 2023-2026

MTA - Transit

2023 - 2026 Transportation Improvement Program

Emission Reduction Strategy

Ridesharing - Baltimore Region

(Funding in Thousands)

Congestion Mitigation and Air Quality

Phase	FY 2023 Federal Funds	FY 2023 Matching Funds	FY 2024 Federal Funds	FY 2024 Matching Funds	FY 2025 Federal Funds	FY 2025 Matching Funds	FY 2026 Federal Funds	FY 2026 Matching Funds	Total Four-Year Funding Request
CON	\$0	\$0	\$0	\$0	\$0	\$0	\$0	\$0	\$0
OTH	\$668	\$0	\$668	\$0	\$668	\$0	\$0	\$0	\$2,004
ENG	\$0	\$0	\$0	\$0	\$0	\$0	\$0	\$0	\$0
PL	\$0	\$0	\$0	\$0	\$0	\$0	\$0	\$0	\$0
ROW	\$0	\$0	\$0	\$0	\$0	\$0	\$0	\$0	\$0
Subtotal	\$668	\$0	\$668	\$0	\$668	\$0	\$0	\$0	\$2,004
			1						
Total	\$668	\$0	\$668	\$0	\$668	\$0	\$0	\$0	\$2,004

Page 281 of 514 2023-2026

Transit Preservation

Small Urban Transit Systems - Operating Assistance

TIP ID 40-0104-61 Year of Operation Ongoing

Agency MTA - Transit Project Type Operating assistance

Project Category Transit Preservation Functional Class NA

Conformity Status Exempt Physical Data NA

CIP or CTP ID(s) NA Est. Total Cost \$2,608,000

Description:

Operating assistance to urban transit systems throughout the Aberdeen/Bel Air North/Bel Air South urbanized area. Transit agencies eligible for funding include Harford County.

Costs generally associated with operating assistance can include utilities, miscellaneous equipment, fuel/oil, and driver, maintenance staff, and administrative salaries.

Justification:

Small urban transit operating assistance will enable transportation systems to finance the operation of their services.

Connection to Long-Range Transportation Planning Goals:

3.A Improve Accessibility -- Increase transportation alternatives for all segments of the population. 5.A Conserve and Enhance the Environment -- Provide alternatives to single-occupant passenger vehicles / apply emission reduction technologies.

Page 282 of 514 2023-2026

Transit Preservation

Small Urban Transit Systems - Operating Assistance

(Funding in Thousands)

Section 5307 Urbanized Area Formula Program (funding for operating projects)

Phase	FY 2023 Federal Funds	FY 2023 Matching Funds	FY 2024 Federal Funds	FY 2024 Matching Funds	FY 2025 Federal Funds	FY 2025 Matching Funds	FY 2026 Federal Funds	FY 2026 Matching Funds	Total Four-Year Funding Request
CON	\$0	\$0	\$0	\$0	\$0	\$0	\$0	\$0	\$0
ОТН	\$326	\$326	\$326	\$326	\$326	\$326	\$326	\$326	\$2,608
ENG	\$0	\$0	\$0	\$0	\$0	\$0	\$0	\$0	\$0
PL	\$0	\$0	\$0	\$0	\$0	\$0	\$0	\$0	\$0
ROW	\$0	\$0	\$0	\$0	\$0	\$0	\$0	\$0	\$0
Subtotal	\$326	\$326	\$326	\$326	\$326	\$326	\$326	\$326	\$2,608
			1						
Total	\$326	\$326	\$326	\$326	\$326	\$326	\$326	\$326	\$2,608

Page 283 of 514 2023-2026

Transit Preservation

Kirk Bus Facility Replacement - Phase 1 & 2

TIP ID 40-1203-65 **Year of Operation** 2021

Agency MTA - Transit Project Type Rehabilitation of facilities

Project Category Transit Preservation Functional Class NA

Conformity Status Exempt Physical Data NA

CIP or CTP ID(s) 0705 **Est. Total Cost** \$153,000,000

Description:

Approximately 175 buses are stored, operated, and maintained at the Kirk Division Bus Facility. Operations include preventive bus maintenance, inspections, fueling, washing, administration, operator support facilities and dispatching. Phase 1 is the construction of a 100,000 square foot state-of-the-art, sustainable design, energy-efficient building that will house the preventive maintenance function of the facility, performed in an enclosed environment, thereby enabling MTA to better control noise, exhaust fumes and visibility of the buses to the surrounding community. Phase 2 is the construction of a transportation bus storage building of approximately 200,000 square feet in size. Phase 1 is complete. Phase 2 completion- Summer 2022. Project closeout activities are currently under way. In addition to the matching funds listed, MTA has committed \$33 million in state dollars.

Justification:

The current facility supports 14 bus routes operating in Baltimore City and Baltimore County and was built over 65 years ago and cannot accommodate MTA 's modern fleet or hybrid and articulated buses. A new facility is required to ensure efficient transit traffic and parking. MTA has worked with the community for many years to develop a plan to modernize the Kirk Bus Facility.

Connection to Long-Range Transportation Planning Goals:

- 2.E Improve and Maintain the Existing Infrastructure -- Improve the condition of transit infrastructure and stations/stops.
- 5.D Conserve and Enhance the Environment -- Reduce greenhouse gas emissions in accordance with state and local sustainability and climate change plans.



Page 284 of 514 2023-2026

MTA - Transit

2023 - 2026 Transportation Improvement Program

Transit Preservation

Kirk Bus Facility Replacement - Phase 1 & 2

(Funding in Thousands)

Section 5339 (Bus and Bus Facilities Formula Program)

Phase	FY 2023 Federal Funds	FY 2023 Matching Funds	FY 2024 Federal Funds	FY 2024 Matching Funds	FY 2025 Federal Funds	FY 2025 Matching Funds	FY 2026 Federal Funds	FY 2026 Matching Funds	Total Four-Year Funding Request
CON	\$1,769	\$442	\$0	\$0	\$0	\$0	\$0	\$0	\$2,211
ОТН	\$0	\$0	\$0	\$0	\$0	\$0	\$0	\$0	\$0
ENG	\$0	\$0	\$0	\$0	\$0	\$0	\$0	\$0	\$0
PL	\$0	\$0	\$0	\$0	\$0	\$0	\$0	\$0	\$0
ROW	\$0	\$0	\$0	\$0	\$0	\$0	\$0	\$0	\$0
Subtotal	\$1,769	\$442	\$0	\$0	\$0	\$0	\$0	\$0	\$2,211
Total	\$1,769	\$442	\$0	\$0	\$0	\$0	\$0	\$0	\$2,211

Page 285 of 514 2023-2026



Bus and Rail Preventive Maintenance

TIP ID 40-1204-64 Year of Operation Ongoing

Agency MTA - Transit Project Type Preservation and improvements

Project Category Transit Preservation Functional Class NA

Conformity Status Exempt Physical Data NA

CIP or CTP ID(s) NA Est. Total Cost \$195,512,000

Description:

This project provides preventative maintenance on the Bus, Light Rail and Metro systems to improve safety, reliability and passenger comfort.

Justification:

Regular preventive maintenance on the transit system will allow MTA to provide safe and reliable service. Proper maintenance extends the useful life of transit vehicles.

Connection to Long-Range Transportation Planning Goals:

- 1.C Improve System Safety -- Eliminate hazardous or substandard conditions.
- 2.C Improve and Maintain the Existing Infrastructure -- Maintain/replace transit vehicles.
- 6.A Improve System Security -- Provide security-related features at transit facilities or on transit vehicles.

Page 286 of 514 2023-2026

Transit Preservation

Bus and Rail Preventive Maintenance

(Funding in Thousands)

Section 5307 Urbanized Area Formula Program (funding for capital projects)

Phase	FY 2023 Federal Funds	FY 2023 Matching Funds	FY 2024 Federal Funds	FY 2024 Matching Funds	FY 2025 Federal Funds	FY 2025 Matching Funds	FY 2026 Federal Funds	FY 2026 Matching Funds	Total Four-Year Funding Request
CON	\$0	\$0	\$0	\$0	\$0	\$0	\$14,416	\$3,604	\$18,020
OTH	\$15,840	\$3,960	\$15,374	\$3,843	\$14,900	\$3,725	\$0	\$0	\$57,642
ENG	\$0	\$0	\$0	\$0	\$0	\$0	\$0	\$0	\$0
PL	\$0	\$0	\$0	\$0	\$0	\$0	\$0	\$0	\$0
ROW	\$0	\$0	\$0	\$0	\$0	\$0	\$0	\$0	\$0
Subtotal	\$15,840	\$3,960	\$15,374	\$3,843	\$14,900	\$3,725	\$14,416	\$3,604	\$75,662

Section 5337 (State of Good Repair Formula Program)

Phase	FY 2023 Federal Funds	FY 2023 Matching Funds	FY 2024 Federal Funds	FY 2024 Matching Funds	FY 2025 Federal Funds	FY 2025 Matching Funds	FY 2026 Federal Funds	FY 2026 Matching Funds	Total Four-Year Funding Request
CON	\$0	\$0	\$0	\$0	\$0	\$0	\$24,687	\$6,171	\$30,858
OTH	\$23,263	\$5,815	\$23,729	\$5,932	\$24,203	\$6,050	\$0	\$0	\$88,992
ENG	\$0	\$0	\$0	\$0	\$0	\$0	\$0	\$0	\$0
PL	\$0	\$0	\$0	\$0	\$0	\$0	\$0	\$0	\$0
ROW	\$0	\$0	\$0	\$0	\$0	\$0	\$0	\$0	\$0
Subtotal	\$23,263	\$5,815	\$23,729	\$5,932	\$24,203	\$6,050	\$24,687	\$6,171	\$119,850
Total	\$39,103	\$9,775	\$39,103	\$9,775	\$39,103	\$9,775	\$39,103	\$9,775	\$195,512

Page 287 of 514 2023-2026

Transit Preservation

Seniors and Individuals with Disabilities

TIP ID 40-1502-69 Year of Operation Ongoing

Agency MTA - Transit Project Type Other

Project Category Transit Preservation Functional Class NA

Conformity Status Exempt Physical Data NA

CIP or CTP ID(s) N/A **Est. Total Cost** \$9,360,000

Description:

This project provides capital and operating assistance to non-profit agencies who provide transportation services for the elderly and individuals with disabilities. Non-profit recipients are determined through a competitive selection process and based upon the Baltimore Area Coordinated Public Transit - Human Services Transportation Plan.

Justification:

This program is intended to enhance mobility for seniors and individuals with disabilities by providing capital and operating funds for programs to serve the special needs of transit-dependent populations beyond traditional public transportation services and ADA complementary paratransit services.

Connection to Long-Range Transportation Planning Goals:

3.B Improve Accessibility -- Improve ADA-related conditions for pedestrians / transit riders.

3.F Improve Accessibilitý -- Apply strategies from the Coordinated Public Transit – Human Services Transportation Plan.



Page 288 of 514 2023-2026

MTA - Transit

2023 - 2026 Transportation Improvement Program

Transit Preservation

Seniors and Individuals with Disabilities

(Funding in Thousands)

Section 5310 Enhanced Mobility of Seniors and Individuals with Disabilities Program

Phase	FY 2023 Federal Funds	FY 2023 Matching Funds	FY 2024 Federal Funds	FY 2024 Matching Funds	FY 2025 Federal Funds	FY 2025 Matching Funds	FY 2026 Federal Funds	FY 2026 Matching Funds	Total Four-Year Funding Request
CON	\$0	\$0	\$0	\$0	\$0	\$0	\$3,370	\$1,310	\$4,680
ОТН	\$0	\$0	\$3,370	\$1,310	\$0	\$0	\$0	\$0	\$4,680
ENG	\$0	\$0	\$0	\$0	\$0	\$0	\$0	\$0	\$0
PL	\$0	\$0	\$0	\$0	\$0	\$0	\$0	\$0	\$0
ROW	\$0	\$0	\$0	\$0	\$0	\$0	\$0	\$0	\$0
Subtotal	\$0	\$0	\$3,370	\$1,310	\$0	\$0	\$3,370	\$1,310	\$9,360
Total	\$0	\$0	\$3,370	\$1,310	\$0	\$0	\$3,370	\$1,310	\$9,360

Page 289 of 514 2023-2026

Transit Preservation

Urban Transit Systems - Operating Assistance

TIP ID 40-1603-61 Year of Operation Ongoing

Agency MTA - Transit Project Type Operating assistance

Project Category Transit Preservation Functional Class NA

Conformity Status Exempt Physical Data NA

CIP or CTP ID(s) N/A **Est. Total Cost** \$16,912,000

Description:

This project provides operating assistance to urban transit systems throughout the Aberdeen/Bel Air North/Bel Air South urbanized area. Transit agencies eligible for funding include Harford County.

Costs generally associated with operating assistance can include utilities, miscellaneous equipment, fuel/oil, and driver, maintenance staff, and administrative salaries.

Justification:

Urban transit operating assistance will enable transportation systems to finance the operation of their services.

Connection to Long-Range Transportation Planning Goals:

3.A Improve Accessibility -- Increase transportation alternatives for all segments of the population. 5.A Conserve and Enhance the Environment -- Provide alternatives to single-occupant passenger vehicles / apply emission reduction technologies.



Page 290 of 514 2023-2026

MTA - Transit

2023 - 2026 Transportation Improvement Program

Transit Preservation

Urban Transit Systems - Operating Assistance

(Funding in Thousands)

Section 5307 Urbanized Area Formula Program (funding for operating projects)

Phase	FY 2023 Federal Funds	FY 2023 Matching Funds	FY 2024 Federal Funds	FY 2024 Matching Funds	FY 2025 Federal Funds	FY 2025 Matching Funds	FY 2026 Federal Funds	FY 2026 Matching Funds	Total Four-Year Funding Request
CON	\$0	\$0	\$0	\$0	\$0	\$0	\$0	\$0	\$0
ОТН	\$2,114	\$2,114	\$2,114	\$2,114	\$2,114	\$2,114	\$2,114	\$2,114	\$16,912
ENG	\$0	\$0	\$0	\$0	\$0	\$0	\$0	\$0	\$0
PL	\$0	\$0	\$0	\$0	\$0	\$0	\$0	\$0	\$0
ROW	\$0	\$0	\$0	\$0	\$0	\$0	\$0	\$0	\$0
Subtotal	\$2,114	\$2,114	\$2,114	\$2,114	\$2,114	\$2,114	\$2,114	\$2,114	\$16,912
Total	\$2,114	\$2,114	\$2,114	\$2,114	\$2,114	\$2,114	\$2,114	\$2,114	\$16,912

Page 291 of 514 2023-2026

Transit Preservation

Agencywide System Preservation and Improvement

TIP ID 40-1801-64 Year of Operation Ongoing

Agency MTA - Transit Project Type Preservation and improvements

Project Category Transit Preservation Functional Class NA

Conformity Status Exempt Physical Data NA

CIP or CTP ID(s) Multiple Est. Total Cost \$35,693,000

Description:

This is an ongoing project to rehabilitate agency-wide facilities, systems, and infrastructure, including roofing, a system network migration and upgrade, system-wide elevators and escalators, bridge and subway inspection. In addition to the matching funds listed, MDOT MTA has committed \$131 million in state dollars.

Justification:

The associated projects support regional management and operation initiatives to improve service, safety, and assure the preservation of infrastructure agency-wide.



Connection to Long-Range Transportation Planning Goals:

- 1.B Improve System Safety -- Apply safety-related management and operations techniques.
- 2.E Improve and Maintain the Existing Infrastructure -- Improve the condition of transit infrastructure and stations/stops.

Page 292 of 514 2023-2026

Transit Preservation

Agencywide System Preservation and Improvement

(Funding in Thousands)

Section 5307 Urbanized Area Formula Program (funding for capital projects)

Phase	FY 2023 Federal Funds	FY 2023 Matching Funds	FY 2024 Federal Funds	FY 2024 Matching Funds	FY 2025 Federal Funds	FY 2025 Matching Funds	FY 2026 Federal Funds	FY 2026 Matching Funds	Total Four-Year Funding Request
CON	\$8,621	\$2,155	\$9,454	\$2,363	\$10,480	\$2,620	\$0	\$0	\$35,693
ОТН	\$0	\$0	\$0	\$0	\$0	\$0	\$0	\$0	\$0
ENG	\$0	\$0	\$0	\$0	\$0	\$0	\$0	\$0	\$0
PL	\$0	\$0	\$0	\$0	\$0	\$0	\$0	\$0	\$0
ROW	\$0	\$0	\$0	\$0	\$0	\$0	\$0	\$0	\$0
Subtotal	\$8,621	\$2,155	\$9,454	\$2,363	\$10,480	\$2,620	\$0	\$0	\$35,693
			1						
Total	\$8,621	\$2,155	\$9,454	\$2,363	\$10,480	\$2,620	\$0	\$0	\$35,693

Page 293 of 514 2023-2026

Transit Preservation

Bus System Preservation and Improvement

TIP ID 40-1803-64 Year of Operation Ongoing

Agency MTA - Transit Project Type Preservation and improvements

Project Category Transit Preservation Functional Class NA

Conformity Status Exempt Physical Data NA

CIP or CTP ID(s) Multiple Est. Total Cost \$5,274,000

Description:

This is an ongoing project to rehabilitate bus facilities and infrastructure, including operating division and MTA offices. Project funding includes multiple projects at Bush Division and at Washington Boulevard.

In addition to the matching funds listed, MTA has committed \$13.2 million in state dollars.

Justification:

The associated projects support regional management and operation initiatives to improve service, safety, and the preservation of the bus system.



Connection to Long-Range Transportation Planning Goals:

2.E Improve and Maintain the Existing Infrastructure -- Improve the condition of transit infrastructure and stations/stops.

Page 294 of 514 2023-2026

MTA - Transit

2023 - 2026 Transportation Improvement Program

Transit Preservation

Bus System Preservation and Improvement

(Funding in Thousands)

Section 5339 (Bus and Bus Facilities Formula Program)

Phase	FY 2023 Federal Funds	FY 2023 Matching Funds	FY 2024 Federal Funds	FY 2024 Matching Funds	FY 2025 Federal Funds	FY 2025 Matching Funds	FY 2026 Federal Funds	FY 2026 Matching Funds	Total Four-Year Funding Request
CON	\$2,835	\$708	\$1,211	\$302	\$175	\$43	\$0	\$0	\$5,274
ОТН	\$0	\$0	\$0	\$0	\$0	\$0	\$0	\$0	\$0
ENG	\$0	\$0	\$0	\$0	\$0	\$0	\$0	\$0	\$0
PL	\$0	\$0	\$0	\$0	\$0	\$0	\$0	\$0	\$0
ROW	\$0	\$0	\$0	\$0	\$0	\$0	\$0	\$0	\$0
Subtotal	\$2,835	\$708	\$1,211	\$302	\$175	\$43	\$0	\$0	\$5,274
· [_	I .						
Total	\$2,835	\$708	\$1,211	\$302	\$175	\$43	\$0	\$0	\$5,274

Page 295 of 514 2023-2026

Transit Preservation

Metro and Light Rail Rolling Stock Overhauls and Replacement

TIP ID 40-1804-63 Year of Operation Ongoing

Agency MTA - Transit Project Type Fleet improvement

Project Category Transit Preservation Functional Class NA

Conformity Status Exempt Physical Data NA

CIP or CTP ID(s) Multiple Est. Total Cost \$237,919,000

Description:

Mid-life Overhaul of 53 Light Rail Vehicles and upgrades to various systems/sub-systems to address obsolete parts, improve safety and vehicle performance, and enhance passenger comfort. The overhaul has been engineered to provide an additional 15 years of service of the light rail vehicle fleet. The Metro cars were designed with a 30 year life and are due for replacement. The Automatic Train Protection system is experiencing reliability issues due to its age and obsolete parts thus increasing maintainability issues across its various systems/sub-systems. The replacement of Metro Cars and Train Control System with modern, reliable equipment will enhance passenger comfort, ensure better reliability and improve safety. Delays were a result of Covid such as material delivery, sub-suppliers, internal Alstom impacts and plant shutdown. In addition to the matching funds listed, MTA has committed \$87 million in state dollars.

Justification:

The replacement of Metro vehicles and the Signaling System with modern and reliable equipment will enhance passenger comfort, ensure better reliability and offer improved safety. The MTA's Metro Signaling System consists of a double tracked train controlled signaling system that is 15 miles long. The Metro train control system was installed in three phases and the oldest section is currently 30 yrs old. The Automatic Train Protection system is currently experiencing reliability issues due to its age and parts obsolescence thus increasing maintainability issues across its various systems and sub-systems. Light rail fleet overhaul is designed to reduce system failures and improve reliability and service.



Connection to Long-Range Transportation Planning Goals:

- 1.C Improve System Safety -- Eliminate hazardous or substandard conditions.
- 2.C Improve and Maintain the Existing Infrastructure -- Maintain/replace transit vehicles.
- 6.A Improve System Security -- Provide security-related features at transit facilities or on transit vehicles.

Page 296 of 514 2023-2026

MTA - Transit

2023 - 2026 Transportation Improvement Program

Transit Preservation

Metro and Light Rail Rolling Stock Overhauls and Replacement

(Funding in Thousands)

Section 5307 Urbanized Area Formula Program (funding for capital projects)

Phase	FY 2023 Federal Funds	FY 2023 Matching Funds	FY 2024 Federal Funds	FY 2024 Matching Funds	FY 2025 Federal Funds	FY 2025 Matching Funds	FY 2026 Federal Funds	FY 2026 Matching Funds	Total Four-Year Funding Request
CON	\$84,890	\$21,222	\$32,196	\$8,049	\$24,178	\$6,044	\$0	\$0	\$176,579
OTH	\$0	\$0	\$0	\$0	\$0	\$0	\$0	\$0	\$0
ENG	\$0	\$0	\$0	\$0	\$0	\$0	\$0	\$0	\$0
PL	\$0	\$0	\$0	\$0	\$0	\$0	\$0	\$0	\$0
ROW	\$0	\$0	\$0	\$0	\$0	\$0	\$0	\$0	\$0
Subtotal	\$84,890	\$21,222	\$32,196	\$8,049	\$24,178	\$6,044	\$0	\$0	\$176,579

Page 297 of 514 2023-2026

MTA - Transit

2023 - 2026 Transportation Improvement Program

Transit Preservation

Metro and Light Rail Rolling Stock Overhauls and Replacement

>>BRTB

(Funding in Thousands)

Congestion Mitigation and Air Quality

Phase	FY 2023 Federal Funds	FY 2023 Matching Funds	FY 2024 Federal Funds	FY 2024 Matching Funds	FY 2025 Federal Funds	FY 2025 Matching Funds	FY 2026 Federal Funds	FY 2026 Matching Funds	Total Four-Year Funding Request
CON	\$20,002	\$5,000	\$29,071	\$7,267	\$0	\$0	\$0	\$0	\$61,340
ОТН	\$0	\$0	\$0	\$0	\$0	\$0	\$0	\$0	\$0
ENG	\$0	\$0	\$0	\$0	\$0	\$0	\$0	\$0	\$0
PL	\$0	\$0	\$0	\$0	\$0	\$0	\$0	\$0	\$0
ROW	\$0	\$0	\$0	\$0	\$0	\$0	\$0	\$0	\$0
Subtotal	\$20,002	\$5,000	\$29,071	\$7,267	\$0	\$0	\$0	\$0	\$61,340
Total	\$104,892	\$26,222	\$61,267	\$15,316	\$24,178	\$6,044	\$0	\$0	\$237,919

Page 298 of 514 2023-2026



Metro and Light Rail System Preservation and Improvement

TIP ID 40-1805-64 Year of Operation Ongoing

Agency MTA - Transit Project Type Preservation and improvements

Project Category Transit Preservation Functional Class NA

Conformity Status Exempt Physical Data NA

CIP or CTP ID(s) Multiple Est. Total Cost \$51,098,000

Description:

This is an ongoing project to rehabilitate Light Rail and Metro facilities, infrastructure, track, and equipment, including replacing interlockings, repairing tunnel liners and doors, and the design and installation of new fiber optic cables. In addition to the matching funds listed, MTA has committed \$279 million in state dollars.

Justification:

The associated projects support regional management and operation initiatives to improve service and safety and assure the preservation of the Light Rail and Metro systems.

Connection to Long-Range Transportation Planning Goals:

- 1.C Improve System Safety -- Eliminate hazardous or substandard conditions.
- 2.E Improve and Maintain the Existing Infrastructure -- Improve the condition of transit infrastructure and stations/stops.



Page 299 of 514 2023-2026

Transit Preservation

Metro and Light Rail System Preservation and Improvement

(Funding in Thousands)

Section 5307 Urbanized Area Formula Program (funding for capital projects)

Phase	FY 2023 Federal Funds	FY 2023 Matching Funds	FY 2024 Federal Funds	FY 2024 Matching Funds	FY 2025 Federal Funds	FY 2025 Matching Funds	FY 2026 Federal Funds	FY 2026 Matching Funds	Total Four-Year Funding Request
CON	\$18,695	\$4,673	\$8,735	\$2,183	\$13,450	\$3,362	\$0	\$0	\$51,098
ОТН	\$0	\$0	\$0	\$0	\$0	\$0	\$0	\$0	\$0
ENG	\$0	\$0	\$0	\$0	\$0	\$0	\$0	\$0	\$0
PL	\$0	\$0	\$0	\$0	\$0	\$0	\$0	\$0	\$0
ROW	\$0	\$0	\$0	\$0	\$0	\$0	\$0	\$0	\$0
Subtotal	\$18,695	\$4,673	\$8,735	\$2,183	\$13,450	\$3,362	\$0	\$0	\$51,098
Total	\$18,695	\$4,673	\$8,735	\$2,183	\$13,450	\$3,362	\$0	\$0	\$51,098

Page 300 of 514 2023-2026

Transit Preservation

Eastern Bus Facility

TIP ID 40-2301-65 **Year of Operation** 2026

Agency MTA - Transit Project Type Rehabilitation of facilities

Project Category Transit Preservation Functional Class NA

Conformity Status Exempt Physical Data NA

CIP or CTP ID(s) 1547 **Est. Total Cost** \$162,270,184

Description:

The purpose of this project is to re-develop Eastern Bus Division as an electric bus division. Assuming a 190 bus fleet, construction would take >4 years. This facility would provide a single building with 110,000 square feet of combined maintenance, washing, fueling, and bus operations space. Major facility components include bus parking (190 buses), employee parking (216 spaces), battery electric bus charging infrastructure, solar energy collection system, administrative offices, conference rooms, training rooms, dispatch facilities, fuel lanes (2), wash lanes (2), vaulting, repair bays (16-18), general machine shop, parts storage, break room, restrooms/showers, fuel storage and storm water management.

Note: In addition to the matching funds listed, MDOT MTA has committed \$76 million in state dollars. **Justification:**

The current bus facility is very old and needs facility updates and increased capacity. The current asset rating is only a 3.

In addition, the Zero-Emissions Fleet Transition Study: Phase II recommends the Eastern Bus Division be expanded and redeveloped as 100% battery electric bus division to comply with the Greenhouse Gas Reduction Act. The GGRA requires half of MTA's vehicles to be zero emissions by 2030. To meet this goal, construction additional, substantial funding needs to be available starting 2023.

Connection to Long-Range Transportation Planning Goals:

- 2.E Improve and Maintain the Existing Infrastructure -- Improve the condition of transit infrastructure and stations/stops.
- 5.D Conserve and Enhance the Environment -- Reduce greenhouse gas emissions in accordance with state and local sustainability and climate change plans.



Page 301 of 514 2023-2026

MTA - Transit

2023 - 2026 Transportation Improvement Program

Transit Preservation

Eastern Bus Facility

(Funding in Thousands)

Section 5307 Urbanized Area Formula Program (funding for capital projects)

Phase	FY 2023 Federal Funds	FY 2023 Matching Funds	FY 2024 Federal Funds	FY 2024 Matching Funds	FY 2025 Federal Funds	FY 2025 Matching Funds	FY 2026 Federal Funds	FY 2026 Matching Funds	Total Four-Year Funding Request
CON	\$0	\$0	\$0	\$0	\$0	\$0	\$64,008	\$16,002	\$80,010
OTH	\$0	\$0	\$0	\$0	\$0	\$0	\$0	\$0	\$0
ENG	\$0	\$0	\$0	\$0	\$0	\$0	\$0	\$0	\$0
PL	\$0	\$0	\$0	\$0	\$0	\$0	\$0	\$0	\$0
ROW	\$0	\$0	\$0	\$0	\$0	\$0	\$0	\$0	\$0
Subtotal	\$0	\$0	\$0	\$0	\$0	\$0	\$64,008	\$16,002	\$80,010

Section 5339 (Bus and Bus Facilities Formula Program)

Phase	FY 2023 Federal Funds	FY 2023 Matching Funds	FY 2024 Federal Funds	FY 2024 Matching Funds	FY 2025 Federal Funds	FY 2025 Matching Funds	FY 2026 Federal Funds	FY 2026 Matching Funds	Total Four-Year Funding Request
CON	\$0	\$0	\$0	\$0	\$0	\$0	\$5,008	\$1,252	\$6,260
OTH	\$0	\$0	\$0	\$0	\$0	\$0	\$0	\$0	\$0
ENG	\$0	\$0	\$0	\$0	\$0	\$0	\$0	\$0	\$0
PL	\$0	\$0	\$0	\$0	\$0	\$0	\$0	\$0	\$0
ROW	\$0	\$0	\$0	\$0	\$0	\$0	\$0	\$0	\$0
Subtotal	\$0	\$0	\$0	\$0	\$0	\$0	\$5,008	\$1,252	\$6,260
Total	\$0	\$0	\$0	\$0	\$0	\$0	\$69,016	\$17,254	\$86,270

Page 302 of 514 2023-2026

Transit Preservation

Zero Emission Infrastructure and Rolling Stock

TIP ID 40-2302-63 Year of Operation 2026

Agency MTA - Transit Project Type Rehabilitation of facilities

Project Category Transit Preservation Functional Class NA

Conformity Status Exempt Physical Data NA

CIP or CTP ID(s) Est. Total Cost\$142,069,510

Description:


MTA will use an alternative procurement process for a Contractor to procure, install, operate & maintain new electric charging infrastructure for both Kirk & Northwest bus depots. Contractor will provide turn-key design, installation, implementation, commissioning and O&M for the service equipment infrastructure needed so that BEBs can be placed into service upon delivery; Provide O&M services so that the BEBs at both Depots are fully charged at scheduled pull-out times; Provide charge mgt. services to support BEB and EVSE data collection, monitoring the performance of the EVSE, and managing energy use such that MTA can manage the BEBs in an efficient and cost-effective manner; Provide real-time and historical data regarding in-service BEB operations & daily bus charging events and minimizing monthly charging costs. In addition to the matching funds listed, MDOT MTA has committed \$54 million in state dollars.

Justification:

The Maryland Transit Administration – Conversion to Zero–Emission Buses (Zero–Emission Bus Transition Act), Senate Bill SB0137, of the Maryland General Assembly, prohibits the Maryland Transit Administration (MTA), beginning in fiscal 2023, from entering into a contract to purchase buses that are not zero-emission buses (ZEBs) (as defined by the bill). The bill also requires MTA to submit a report each January 1st regarding the conversion of its bus fleet to zero-emission buses. The annual report submitted by MTA include: a schedule for converting MTA's transit bus fleet to zero-emission buses; an evaluation of the charging infrastructure needed for MTA to create and maintain a State transit bus fleet of zero-emission buses.

Connection to Long-Range Transportation Planning Goals:

5.C Conserve and Enhance the Environment -- Provide incentives for zero-emission vehicles.
5.D Conserve and Enhance the Environment -- Reduce greenhouse gas emissions in accordance with state and local sustainability and climate change plans.



Transit Preservation

Zero Emission Infrastructure and Rolling Stock

(Funding in Thousands)

Section 5307 Urbanized Area Formula Program (funding for capital projects)

Phase	FY 2023 Federal Funds	FY 2023 Matching Funds	FY 2024 Federal Funds	FY 2024 Matching Funds	FY 2025 Federal Funds	FY 2025 Matching Funds	FY 2026 Federal Funds	FY 2026 Matching Funds	Total Four-Year Funding Request
CON	\$1,582	\$395	\$0	\$0	\$0	\$0	\$0	\$0	\$1,977
OTH	\$0	\$0	\$0	\$0	\$0	\$0	\$0	\$0	\$0
ENG	\$0	\$0	\$0	\$0	\$0	\$0	\$0	\$0	\$0
PL	\$0	\$0	\$0	\$0	\$0	\$0	\$0	\$0	\$0
ROW	\$0	\$0	\$0	\$0	\$0	\$0	\$0	\$0	\$0
Subtotal	\$1,582	\$395	\$0	\$0	\$0	\$0	\$0	\$0	\$1,977

Section 5339(c) Low or No Emission Vehicle Discretionary Grant Program

Phase	FY 2023 Federal Funds	FY 2023 Matching Funds	FY 2024 Federal Funds	FY 2024 Matching Funds	FY 2025 Federal Funds	FY 2025 Matching Funds	FY 2026 Federal Funds	FY 2026 Matching Funds	Total Four-Year Funding Request
CON	\$0	\$0	\$0	\$0	\$0	\$0	\$340	\$85	\$425
OTH	\$0	\$0	\$0	\$0	\$0	\$0	\$0	\$0	\$0
ENG	\$0	\$0	\$0	\$0	\$0	\$0	\$0	\$0	\$0
PL	\$0	\$0	\$0	\$0	\$0	\$0	\$0	\$0	\$0
ROW	\$0	\$0	\$0	\$0	\$0	\$0	\$0	\$0	\$0
Subtotal	\$0	\$0	\$0	\$0	\$0	\$0	\$340	\$85	\$425

Page 304 of 514 2023-2026

Transit Preservation

Zero Emission Infrastructure and Rolling Stock

(Funding in Thousands)

Congestion Mitigation and Air Quality

Phase	FY 2023 Federal Funds	FY 2023 Matching Funds	FY 2024 Federal Funds	FY 2024 Matching Funds	FY 2025 Federal Funds	FY 2025 Matching Funds	FY 2026 Federal Funds	FY 2026 Matching Funds	Total Four-Year Funding Request
CON	\$0	\$0	\$0	\$0	\$41,171	\$10,292	\$27,361	\$6,840	\$85,664
ОТН	\$0	\$0	\$0	\$0	\$0	\$0	\$0	\$0	\$0
ENG	\$0	\$0	\$0	\$0	\$0	\$0	\$0	\$0	\$0
PL	\$0	\$0	\$0	\$0	\$0	\$0	\$0	\$0	\$0
ROW	\$0	\$0	\$0	\$0	\$0	\$0	\$0	\$0	\$0
Subtotal	\$0	\$0	\$0	\$0	\$41,171	\$10,292	\$27,361	\$6,840	\$85,664
Total	\$1,582	\$395	\$0	\$0	\$41,171	\$10,292	\$27,701	\$6,925	\$88,066

Page 305 of 514 2023-2026

Transit Preservation

Rural Transit Systems - Operating Assistance

TIP ID 40-9204-61 Year of Operation Ongoing

Agency MTA - Transit Project Type Operating assistance

Project Category Transit Preservation Functional Class NA

Conformity Status Exempt Physical Data NA

CIP or CTP ID(s) None Est. Total Cost \$1,428,000

Description:

This project provides operating assistance to transit systems located in the Baltimore region. Transit agencies eligible for funding include Baltimore County (Baltimore County Office of Aging) and Carroll Transit System.

Costs generally associated with operating assistance can include utilities, miscellaneous equipment, fuel/oil, and driver, maintenance staff, and administrative salaries.

Justification:

Rural transit operating assistance will enable transportation systems to finance the operation of their services.

Connection to Long-Range Transportation Planning Goals:

3.A Improve Accessibility -- Increase transportation alternatives for all segments of the population. 5.A Conserve and Enhance the Environment -- Provide alternatives to single-occupant passenger vehicles / apply emission reduction technologies.



Page 306 of 514 2023-2026

MTA - Transit

2023 - 2026 Transportation Improvement Program

Transit Preservation

Rural Transit Systems - Operating Assistance

(Funding in Thousands)

Section 5311 Nonurbanized Area Formula Program (funding for operating assistance in non-urbanized areas)

Phase	FY 2023 Federal Funds	FY 2023 Matching Funds	FY 2024 Federal Funds	FY 2024 Matching Funds	FY 2025 Federal Funds	FY 2025 Matching Funds	FY 2026 Federal Funds	FY 2026 Matching Funds	Total Four-Year Funding Request
CON	\$0	\$0	\$0	\$0	\$0	\$0	\$0	\$0	\$0
OTH	\$238	\$238	\$238	\$238	\$238	\$238	\$0	\$0	\$1,428
ENG	\$0	\$0	\$0	\$0	\$0	\$0	\$0	\$0	\$0
PL	\$0	\$0	\$0	\$0	\$0	\$0	\$0	\$0	\$0
ROW	\$0	\$0	\$0	\$0	\$0	\$0	\$0	\$0	\$0
Subtotal	\$238	\$238	\$238	\$238	\$238	\$238	\$0	\$0	\$1,428
			1						
Total	\$238	\$238	\$238	\$238	\$238	\$238	\$0	\$0	\$1,428

Page 307 of 514 2023-2026

Commuter Rail Preservation

MARC Rolling Stock Overhauls and Replacement

TIP ID 70-1501-53 Year of Operation Ongoing

Agency MTA - Commuter Rail Project Type Fleet improvement

Project Category Commuter Rail Preservation Functional Class NA

Conformity Status Exempt Physical Data NA

CIP or CTP ID(s) Multiple Est. Total Cost \$40,683,000

Description:

"This is an ongoing project for the overhaul and replacement of MARC rolling stock. The overhaul of MARC coaches and locomotives is performed in accordance with ""10-year minor"" and ""20-year midlife"" schedules and/or the manufacturer's schedule. MARC vehicles will be upgraded with federally-mandated Positive Train Control safety features.

In addition to the matching funds listed, MTA has committed \$11 million in state dollars."

Justification:

Overhauls will extend the life of mechanical systems and car bodies. This will have the effect of providing safe and reliable vehicles for MARC service while also complying with federally mandated maintenance regulations.

THE CONTRACT OF THE CONTRACT O

Connection to Long-Range Transportation Planning Goals:

- 1.C Improve System Safety -- Eliminate hazardous or substandard conditions.
- 2.C Improve and Maintain the Existing Infrastructure -- Maintain/replace transit vehicles.
- 6.A Improve System Security -- Provide security-related features at transit facilities or on transit vehicles.

Page 308 of 514 2023-2026



Commuter Rail Preservation

MARC Rolling Stock Overhauls and Replacement

(Funding in Thousands)

Section 5307 Urbanized Area Formula Program (funding for capital projects)

Phase	FY 2023 Federal Funds	FY 2023 Matching Funds	FY 2024 Federal Funds	FY 2024 Matching Funds	FY 2025 Federal Funds	FY 2025 Matching Funds	FY 2026 Federal Funds	FY 2026 Matching Funds	Total Four-Year Funding Request
CON	\$0	\$0	\$1,090	\$272	\$1,256	\$314	\$1,820	\$455	\$5,207
OTH	\$0	\$0	\$0	\$0	\$0	\$0	\$0	\$0	\$0
ENG	\$0	\$0	\$0	\$0	\$0	\$0	\$0	\$0	\$0
PL	\$0	\$0	\$0	\$0	\$0	\$0	\$0	\$0	\$0
ROW	\$0	\$0	\$0	\$0	\$0	\$0	\$0	\$0	\$0
Subtotal	\$0	\$0	\$1,090	\$272	\$1,256	\$314	\$1,820	\$455	\$5,207

Page 309 of 514 2023-2026



Commuter Rail Preservation

MARC Rolling Stock Overhauls and Replacement

(Funding in Thousands)

Section 5337 (State of Good Repair Formula Program)

Phase	FY 2023 Federal Funds	FY 2023 Matching Funds	FY 2024 Federal Funds	FY 2024 Matching Funds	FY 2025 Federal Funds	FY 2025 Matching Funds	FY 2026 Federal Funds	FY 2026 Matching Funds	Total Four-Year Funding Request
CON	\$3,459	\$864	\$10,267	\$2,566	\$4,920	\$1,230	\$9,736	\$2,434	\$35,476
OTH	\$0	\$0	\$0	\$0	\$0	\$0	\$0	\$0	\$0
ENG	\$0	\$0	\$0	\$0	\$0	\$0	\$0	\$0	\$0
PL	\$0	\$0	\$0	\$0	\$0	\$0	\$0	\$0	\$0
ROW	\$0	\$0	\$0	\$0	\$0	\$0	\$0	\$0	\$0
Subtotal	\$3,459	\$864	\$10,267	\$2,566	\$4,920	\$1,230	\$9,736	\$2,434	\$35,476
						•	•		•
Total	\$3,459	\$864	\$11,357	\$2,838	\$6,176	\$1,544	\$11,556	\$2,889	\$40,683

Page 310 of 514 2023-2026



MARC Improvements

TIP ID 70-1502-54 Year of Operation Ongoing

Agency MTA - Commuter Rail Project Type Preservation and improvements

Project Category Commuter Rail Preservation Functional Class NA

Conformity Status Exempt Physical Data NA

CIP or CTP ID(s) Multiple Est. Total Cost \$77,836,000

Description:

This project provides funding to implement ongoing improvements derived from the MARC Master Plan and Amtrak/CSX Operating Agreements.

In addition to the matching funds listed, MTA has committed \$10.8 million in state dollars.

Justification:

Investments in passenger rail corridor infrastructure improvements are necessary to maintain/improve the safety and quality of MARC infrastructure.

Connection to Long-Range Transportation Planning Goals:

- 1.C Improve System Safety -- Eliminate hazardous or substandard conditions.
- 2.E Improve and Maintain the Existing Infrastructure -- Improve the condition of transit infrastructure and stations/stops.
- 3.G Improve Accessibility -- Improve system connectivity and continuity among modes and across boundaries.



Commuter Rail Preservation

MARC Improvements

(Funding in Thousands)

Section 5307 Urbanized Area Formula Program (funding for capital projects)

Phase	FY 2023 Federal Funds	FY 2023 Matching Funds	FY 2024 Federal Funds	FY 2024 Matching Funds	FY 2025 Federal Funds	FY 2025 Matching Funds	FY 2026 Federal Funds	FY 2026 Matching Funds	Total Four-Year Funding Request
CON	\$2,748	\$687	\$1,910	\$477	\$2,477	\$619	\$2,400	\$600	\$11,918
OTH	\$0	\$0	\$0	\$0	\$0	\$0	\$0	\$0	\$0
ENG	\$0	\$0	\$0	\$0	\$0	\$0	\$0	\$0	\$0
PL	\$0	\$0	\$0	\$0	\$0	\$0	\$0	\$0	\$0
ROW	\$0	\$0	\$0	\$0	\$0	\$0	\$0	\$0	\$0
Subtotal	\$2,748	\$687	\$1,910	\$477	\$2,477	\$619	\$2,400	\$600	\$11,918

Page 312 of 514 2023-2026



Commuter Rail Preservation

MARC Improvements

(Funding in Thousands)

Section 5337 (State of Good Repair Formula Program)

Phase	FY 2023 Federal Funds	FY 2023 Matching Funds	FY 2024 Federal Funds	FY 2024 Matching Funds	FY 2025 Federal Funds	FY 2025 Matching Funds	FY 2026 Federal Funds	FY 2026 Matching Funds	Total Four-Year Funding Request
CON	\$17,170	\$4,292	\$8,571	\$2,142	\$16,342	\$4,085	\$10,653	\$2,663	\$65,918
OTH	\$0	\$0	\$0	\$0	\$0	\$0	\$0	\$0	\$0
ENG	\$0	\$0	\$0	\$0	\$0	\$0	\$0	\$0	\$0
PL	\$0	\$0	\$0	\$0	\$0	\$0	\$0	\$0	\$0
ROW	\$0	\$0	\$0	\$0	\$0	\$0	\$0	\$0	\$0
Subtotal	\$17,170	\$4,292	\$8,571	\$2,142	\$16,342	\$4,085	\$10,653	\$2,663	\$65,918
Total	\$19,918	\$4,979	\$10,481	\$2,619	\$18,819	\$4,704	\$13,053	\$3,263	\$77,836

Page 313 of 514 2023-2026



MARC Facilities

TIP ID 70-1503-55 Year of Operation Ongoing

Agency MTA - Commuter Rail Project Type Rehabilitation of facilities

Project Category Commuter Rail Preservation Functional Class NA

Conformity Status Exempt Physical Data NA

CIP or CTP ID(s) Multiple Est. Total Cost \$69,417,000

Description:

1) MARC BWI Garage Facility: Identify and prioritize needed repairs which are then designed and constructed

2) Riverside Heavy Maintenance Facility: This project will construct a facility with four new maintenance slots for locomotives undergoing heavy maintenance and repair

Note: In addition to the matching funds listed, MTA has committed \$18.2 million in state dollars.

Justification:

- 1) MARC BWI Garage Facility: Repairs will extend the useful life of the garages and support continued ridership on the MARC system from this location
- 2) Riverside Heavy Maintenance Facility: These additional maintenance slots will free up maintenance slots in the main shop building for preventative maintenance and federally required periodic inspections

Connection to Long-Range Transportation Planning Goals:

- 1.C Improve System Safety -- Eliminate hazardous or substandard conditions.
- 2.E Improve and Maintain the Existing Infrastructure -- Improve the condition of transit infrastructure and stations/stops.
- 3.B Improve Accessibility -- Improve ADA-related conditions for pedestrians / transit riders.



MTA - Commuter Rail

2023 - 2026 Transportation Improvement Program

Commuter Rail Preservation

MARC Facilities

(Funding in Thousands)

Section 5307 Urbanized Area Formula Program (funding for capital projects)

Phase	FY 2023 Federal Funds	FY 2023 Matching Funds	FY 2024 Federal Funds	FY 2024 Matching Funds	FY 2025 Federal Funds	FY 2025 Matching Funds	FY 2026 Federal Funds	FY 2026 Matching Funds	Total Four-Year Funding Request
CON	\$1,780	\$445	\$1,630	\$407	\$460	\$115	\$0	\$0	\$4,837
OTH	\$0	\$0	\$0	\$0	\$0	\$0	\$0	\$0	\$0
ENG	\$0	\$0	\$0	\$0	\$0	\$0	\$0	\$0	\$0
PL	\$0	\$0	\$0	\$0	\$0	\$0	\$0	\$0	\$0
ROW	\$0	\$0	\$0	\$0	\$0	\$0	\$0	\$0	\$0
Subtotal	\$1,780	\$445	\$1,630	\$407	\$460	\$115	\$0	\$0	\$4,837

Page 315 of 514 2023-2026



Commuter Rail Preservation

MARC Facilities

(Funding in Thousands)

Section 5337 (State of Good Repair Formula Program)

Phase	FY 2023 Federal Funds	FY 2023 Matching Funds	FY 2024 Federal Funds	FY 2024 Matching Funds	FY 2025 Federal Funds	FY 2025 Matching Funds	FY 2026 Federal Funds	FY 2026 Matching Funds	Total Four-Year Funding Request
CON	\$42,137	\$10,534	\$4,797	\$1,199	\$800	\$200	\$3,931	\$982	\$64,580
ОТН	\$0	\$0	\$0	\$0	\$0	\$0	\$0	\$0	\$0
ENG	\$0	\$0	\$0	\$0	\$0	\$0	\$0	\$0	\$0
PL	\$0	\$0	\$0	\$0	\$0	\$0	\$0	\$0	\$0
ROW	\$0	\$0	\$0	\$0	\$0	\$0	\$0	\$0	\$0
Subtotal	\$42,137	\$10,534	\$4,797	\$1,199	\$800	\$200	\$3,931	\$982	\$64,580
Total	\$43,917	\$10,979	\$6,427	\$1,606	\$1,260	\$315	\$3,931	\$982	\$69,417

Page 316 of 514 2023-2026

Environmental/Safety

State Safety Oversight

TIP ID 90-1401-39 Year of Operation Ongoing

Agency Office of the Secretary Project Type Other

Project Category Environmental/Safety Functional Class NA

Conformity Status Exempt Physical Data NA

CIP or CTP ID(s) A-9 **Est. Total Cost** \$2,400,000

Description:

The Maryland Department of Transportation (MDOT) intends to use these Section 5329 Funds to provide administrative expenses for training, consultant services and miscellaneous equipment to oversee MTA's Light Rail and Metro systems and its operations in the Baltimore, Maryland metropolitan area.

Justification:

To make transit safer through policy development, hazard investigation, data collection, risk analysis, effective oversight programs and information sharing.

Connection to Long-Range Transportation Planning Goals:

- 1.B Improve System Safety -- Apply safety-related management and operations techniques.
- 1.D Improve System Safety -- Improve emergency response time.
- 9. Promote Informed Decision Making

Page 317 of 514 2023-2026



Office of the Secretary

2023 - 2026 Transportation Improvement Program

State Safety Oversight

(Funding in Thousands)

Section 5329 (State Safety Oversight)

Phase	FY 2023 Federal Funds	FY 2023 Matching Funds	FY 2024 Federal Funds	FY 2024 Matching Funds	FY 2025 Federal Funds	FY 2025 Matching Funds	FY 2026 Federal Funds	FY 2026 Matching Funds	Total Four-Year Funding Request
CON	\$0	\$0	\$0	\$0	\$0	\$0	\$0	\$0	\$0
отн	\$400	\$200	\$400	\$200	\$400	\$200	\$400	\$200	\$2,400
ENG	\$0	\$0	\$0	\$0	\$0	\$0	\$0	\$0	\$0
PL	\$0	\$0	\$0	\$0	\$0	\$0	\$0	\$0	\$0
ROW	\$0	\$0	\$0	\$0	\$0	\$0	\$0	\$0	\$0
Subtotal	\$400	\$200	\$400	\$200	\$400	\$200	\$400	\$200	\$2,400
Total	\$400	\$200	\$400	\$200	\$400	\$200	\$400	\$200	\$2,400

Page 318 of 514 2023-2026



Baltimore-Washington Superconducting Maglev (SCMAGLEV) Project

TIP ID 90-1901-99 Year of Operation NA

Agency Office of the Secretary Project Type Miscellaneous

Project Category Miscellaneous Functional Class NA

Conformity Status Exempt Physical Data NA

CIP or CTP ID(s) TSO-6 **Est. Total Cost** \$15,000,000,000

Description:

Baltimore-Washington Rapid Rail (BWRR), a private company based in Maryland, is proposing to construct an SCMAGLEV train system between Baltimore, Maryland and Washington, DC with an intermediate stop at BWI Marshall Airport. An Environmental Impact Statement (EIS) was completed in January 2021 to evaluate the potential impacts of the construction and operation of such a system with grant funding from the Federal Railroad Administration and matching funds from BWRR. This project is represented in both the Baltimore Regional Transportation Board (BRTB) (50%) and National Capital Region Transportation Planning Board (TPB) (50%) TIPs. The estimated total cost of \$15 billion is projected funding that will be required to construct this project. \$26 million in federal funding was awarded in 2020. No schedule or additional funding for further phases have been identified.

Justification:

Over the next 30 years, population in the Baltimore-Washington region is expected to grow by 30 percent, significantly increasing demand on roadways and railways between the two cities. The purpose of BWRR's proposed action is to increase capacity, reduce travel time, and improve both reliability and mobility options between Baltimore and Washington, with possible future extensions to New York City.



Connection to Long-Range Transportation Planning Goals:

4.C Increase Mobility -- Expand transit service coverage / hours of operation.

5.A Conserve and Enhance the Environment -- Provide alternatives to single-occupant passenger vehicles / apply emission reduction technologies.

7.E Promote Prosperity and Economic Opportunity -- Improve access to existing communities and regional generators of economic activity.

Page 319 of 514 2023-2026

Miscellaneous



2023 - 2026 Transportation Improvement Program

Baltimore-Washington Superconducting Maglev (SCMAGLEV) Project

(Funding in Thousands)

Federal Railroad Administration

Phase	FY 2023 Federal Funds	FY 2023 Matching Funds	FY 2024 Federal Funds	FY 2024 Matching Funds	FY 2025 Federal Funds	FY 2025 Matching Funds	FY 2026 Federal Funds	FY 2026 Matching Funds	Total Four-Year Funding Request
CON	\$0	\$0	\$0	\$0	\$0	\$0	\$0	\$0	\$0
ОТН	\$0	\$0	\$0	\$0	\$0	\$0	\$0	\$0	\$0
ENG	\$0	\$0	\$0	\$0	\$0	\$0	\$0	\$0	\$0
PL	\$731	\$183	\$0	\$0	\$0	\$0	\$0	\$0	\$914
ROW	\$0	\$0	\$0	\$0	\$0	\$0	\$0	\$0	\$0
Subtotal	\$731	\$183	\$0	\$0	\$0	\$0	\$0	\$0	\$914
			1						
Total	\$731	\$183	\$0	\$0	\$0	\$0	\$0	\$0	\$914

Page 320 of 514 2023-2026



Areawide Transportation Alternatives Projects

TIP ID 60-9903-29 Year of Operation Ongoing

Agency SHA - Regional Project Type Other

Project Category Enhancement Program Functional Class NA

Conformity Status Exempt Physical Data NA

CIP or CTP ID(s) N/A **Est. Total Cost** \$29,600,000

Description:

This is an ongoing program to expand travel choices and enhance the transportation experience by improving the cultural, historic, and environmental aspects of the Baltimore region's transportation infrastructure. These improvements may include but are not limited to bicycle and pedestrian facilities; rehabilitation of historic transportation facilities such as railroads and canals; conversion and use of abandoned railroad corridors; archaeological activities related to transportation impacts; and mitigation of water pollution caused by highway runoff. This program also includes Safe Routes to School program projects and Recreational Trails program projects.

Justification:

Transportation enhancements are projects which add community and environmental value to the transportation system.

Connection to Long-Range Transportation Planning Goals:

- 1.E Improve System Safety -- Improve safety conditions for pedestrians and bicyclists.
- 2.F Improve and Maintain the Existing Infrastructure -- Improve the condition of pedestrian and bicycle facilities.
- 3.A Improve Accessibility -- Increase transportation alternatives for all segments of the population.
- 5.E Conserve and Enhance the Environment -- Preserve and protect natural and cultural resources.

Page 321 of 514 2023-2026

SHA - Regional

2023 - 2026 Transportation Improvement Program

Enhancement Program

Areawide Transportation Alternatives Projects

(Funding in Thousands)

Transportation Alternatives (Transportation Enhancement, Safe Routes to School)

Phase	FY 2023 Federal Funds	FY 2023 Matching Funds	FY 2024 Federal Funds	FY 2024 Matching Funds	FY 2025 Federal Funds	FY 2025 Matching Funds	FY 2026 Federal Funds	FY 2026 Matching Funds	Total Four-Year Funding Request
CON	\$5,600	\$1,400	\$4,800	\$1,200	\$4,800	\$1,200	\$6,000	\$0	\$25,000
ОТН	\$0	\$0	\$0	\$0	\$0	\$0	\$0	\$0	\$0
ENG	\$640	\$160	\$640	\$160	\$640	\$160	\$640	\$160	\$3,200
PL	\$240	\$60	\$240	\$60	\$240	\$60	\$240	\$60	\$1,200
ROW	\$40	\$10	\$40	\$10	\$40	\$10	\$40	\$10	\$200
Subtotal	\$6,520	\$1,630	\$5,720	\$1,430	\$5,720	\$1,430	\$6,920	\$230	\$29,600
			1						
Total	\$6,520	\$1,630	\$5,720	\$1,430	\$5,720	\$1,430	\$6,920	\$230	\$29,600

Page 322 of 514 2023-2026



Areawide Environmental Projects

TIP ID 60-9506-38 Year of Operation Ongoing

Agency SHA - Regional Project Type Environmental other

Project Category Environmental/Safety Functional Class NA

Conformity Status Exempt Physical Data NA

CIP or CTP ID(s) A-20 **Est. Total Cost** \$93,050,000

Description:

This is an ongoing program to provide environmental and aesthetic improvements on MDOT SHA's highway network. These non-capacity improvements may include but are not limited to noise abatement, wetland management and rehabilitation, reforestation, landscaping, scenic beautification, and bicycle and pedestrian facilities.


Justification:

Will restore important wetlands, enhance the surrounding environment and community, and reduce noise impacts.

Connection to Long-Range Transportation Planning Goals:

- 2.F Improve and Maintain the Existing Infrastructure -- Improve the condition of pedestrian and bicycle facilities.
- 5.B Conserve and Enhance the Environment -- Reduce surface runoff.
- 5.E Conserve and Enhance the Environment -- Preserve and protect natural and cultural resources.

Page 323 of 514 2023-2026



Areawide Environmental Projects

(Funding in Thousands)

Highway Safety Improvement Program

SHA - Regional

Phase	FY 2023 Federal Funds	FY 2023 Matching Funds	FY 2024 Federal Funds	FY 2024 Matching Funds	FY 2025 Federal Funds	FY 2025 Matching Funds	FY 2026 Federal Funds	FY 2026 Matching Funds	Total Four-Year Funding Request
CON	\$400	\$100	\$400	\$100	\$400	\$100	\$400	\$100	\$2,000
OTH	\$0	\$0	\$0	\$0	\$0	\$0	\$0	\$0	\$0
ENG	\$160	\$40	\$80	\$20	\$80	\$20	\$80	\$20	\$500
PL	\$40	\$10	\$40	\$10	\$40	\$10	\$40	\$10	\$200
ROW	\$40	\$10	\$40	\$10	\$40	\$10	\$40	\$10	\$200
Subtotal	\$640	\$160	\$560	\$140	\$560	\$140	\$560	\$140	\$2,900

National Highway Performance Program (National Highway System, Interstate Maintenance, Bridge (on-System))

Phase	FY 2023 Federal Funds	FY 2023 Matching Funds	FY 2024 Federal Funds	FY 2024 Matching Funds	FY 2025 Federal Funds	FY 2025 Matching Funds	FY 2026 Federal Funds	FY 2026 Matching Funds	Total Four-Year Funding Request
CON	\$1,600	\$400	\$800	\$200	\$800	\$200	\$800	\$200	\$5,000
OTH	\$0	\$0	\$0	\$0	\$0	\$0	\$0	\$0	\$0
ENG	\$400	\$100	\$400	\$100	\$400	\$100	\$320	\$80	\$1,900
PL	\$40	\$10	\$40	\$10	\$40	\$10	\$40	\$10	\$200
ROW	\$40	\$10	\$40	\$10	\$40	\$10	\$40	\$10	\$200
Subtotal	\$2,080	\$520	\$1,280	\$320	\$1,280	\$320	\$1,200	\$300	\$7,300

Page 324 of 514 2023-2026

SHA - Regional

2023 - 2026 Transportation Improvement Program

Environmental/Safety

Areawide Environmental Projects

(Funding in Thousands)

Surface Transportation Block Grant Program

Phase	FY 2023 Federal Funds	FY 2023 Matching Funds	FY 2024 Federal Funds	FY 2024 Matching Funds	FY 2025 Federal Funds	FY 2025 Matching Funds	FY 2026 Federal Funds	FY 2026 Matching Funds	Total Four-Year Funding Request
CON	\$19,200	\$4,800	\$19,200	\$4,800	\$12,000	\$3,000	\$12,000	\$3,000	\$78,000
ОТН	\$0	\$0	\$0	\$0	\$0	\$0	\$0	\$0	\$0
ENG	\$1,120	\$280	\$1,120	\$280	\$800	\$200	\$160	\$40	\$4,000
PL	\$120	\$30	\$80	\$20	\$80	\$20	\$80	\$20	\$450
ROW	\$80	\$20	\$80	\$20	\$80	\$20	\$80	\$20	\$400
Subtotal	\$20,520	\$5,130	\$20,480	\$5,120	\$12,960	\$3,240	\$12,320	\$3,080	\$82,850
			1						
Total	\$23,240	\$5,810	\$22,320	\$5,580	\$14,800	\$3,700	\$14,080	\$3,520	\$93,050

Page 325 of 514 2023-2026



Areawide Congestion Management

TIP ID 60-9504-04 Year of Operation Ongoing

Agency SHA - Regional Project Type Traffic engineering

Project Category Emission Reduction Strategy Functional Class Varies

Conformity Status Exempt Physical Data NA

CIP or CTP ID(s) A-21 Est. Total Cost \$107,600,000

Description:

This is an ongoing program to provide traffic control, management, and monitoring on State highways. These improvements may include but are not limited to the employment of variable message signs, video for traffic management (CCTV), traffic management detectors, signal systemization and remote timing, permanent congestion monitoring systems employed by the CHART program, deployment of local jurisdiction intelligent transportation system (ITS) projects, and the development of park-and-ride facilities.

Justification:

These projects together provide an important air quality component of reducing emissions from motor vehicles in the Baltimore region. Most of these projects will improve safety and traffic flow operations on the existing highway system without major new construction. They will save motorists time by allowing them to avoid traffic congestion. Some of the projects will reduce congestion through the use of ITS technology innovations in communication, advanced traffic management, traveler information, etc.

Connection to Long-Range Transportation Planning Goals:

- 1.B Improve System Safety -- Apply safety-related management and operations techniques.
- 4.D Increase Mobility -- Apply mobility-related management and operations techniques.
- 5.D Conserve and Enhance the Environment -- Reduce greenhouse gas emissions in accordance with state and local sustainability and climate change plans.



SHA - Regional

2023 - 2026 Transportation Improvement Program

Emission Reduction Strategy

Areawide Congestion Management

(Funding in Thousands)

Congestion Mitigation and Air Quality

Phase	FY 2023 Federal Funds	FY 2023 Matching Funds	FY 2024 Federal Funds	FY 2024 Matching Funds	FY 2025 Federal Funds	FY 2025 Matching Funds	FY 2026 Federal Funds	FY 2026 Matching Funds	Total Four-Year Funding Request
CON	\$1,200	\$300	\$1,200	\$300	\$1,200	\$300	\$1,200	\$300	\$6,000
OTH	\$0	\$0	\$0	\$0	\$0	\$0	\$0	\$0	\$0
ENG	\$160	\$40	\$160	\$40	\$160	\$40	\$160	\$40	\$800
PL	\$40	\$10	\$40	\$10	\$40	\$10	\$40	\$10	\$200
ROW	\$40	\$10	\$40	\$10	\$40	\$10	\$40	\$10	\$200
Subtotal	\$1,440	\$360	\$1,440	\$360	\$1,440	\$360	\$1,440	\$360	\$7,200

Page 327 of 514 2023-2026



Areawide Congestion Management

(Funding in Thousands)

National Highway Performance Program (National Highway System, Interstate Maintenance, Bridge (on-System))

Phase	FY 2023 Federal Funds	FY 2023 Matching Funds	FY 2024 Federal Funds	FY 2024 Matching Funds	FY 2025 Federal Funds	FY 2025 Matching Funds	FY 2026 Federal Funds	FY 2026 Matching Funds	Total Four-Year Funding Request
CON	\$2,400	\$600	\$2,400	\$600	\$2,400	\$600	\$1,600	\$400	\$11,000
OTH	\$800	\$200	\$800	\$200	\$800	\$200	\$800	\$200	\$4,000
ENG	\$240	\$60	\$240	\$60	\$240	\$60	\$240	\$60	\$1,200
PL	\$480	\$120	\$320	\$80	\$320	\$80	\$320	\$80	\$1,800
ROW	\$40	\$10	\$40	\$10	\$40	\$10	\$40	\$10	\$200
Subtotal	\$3,960	\$990	\$3,800	\$950	\$3,800	\$950	\$3,000	\$750	\$18,200

Surface Transportation Block Grant Program

Phase	FY 2023 Federal Funds	FY 2023 Matching Funds	FY 2024 Federal Funds	FY 2024 Matching Funds	FY 2025 Federal Funds	FY 2025 Matching Funds	FY 2026 Federal Funds	FY 2026 Matching Funds	Total Four-Year Funding Request
CON	\$4,000	\$1,000	\$4,000	\$1,000	\$4,000	\$1,000	\$4,000	\$1,000	\$20,000
OTH	\$8,000	\$2,000	\$8,000	\$2,000	\$5,600	\$1,400	\$5,600	\$1,400	\$34,000
ENG	\$5,600	\$1,400	\$5,600	\$1,400	\$4,800	\$1,200	\$4,800	\$1,200	\$26,000
PL	\$400	\$100	\$400	\$100	\$400	\$100	\$400	\$100	\$2,000
ROW	\$40	\$10	\$40	\$10	\$40	\$10	\$40	\$10	\$200
Subtotal	\$18,040	\$4,510	\$18,040	\$4,510	\$14,840	\$3,710	\$14,840	\$3,710	\$82,200
Total	\$23,440	\$5,860	\$23,280	\$5,820	\$20,080	\$5,020	\$19,280	\$4,820	\$107,600

Page 328 of 514 2023-2026



Highway Preservation

National Highway System

Areawide Bridge Replacement And Rehabilitation

TIP ID 60-9310-13 Year of Operation Ongoing

Agency SHA - Regional Project Type Bridge repair/deck replacement

Project Category Highway Preservation Functional Class NA

Conformity Status Exempt Physical Data NA

CIP or CTP ID(s) A-20 **Est. Total Cost** \$244,100,000

Description:

This is an ongoing program to provide major upgrades and maintenance of structures on State highways. These are non-capacity improvements which may include but are not limited to structural replacements, deck rehabilitation, superstructure replacements, parapet reconstruction, cleaning and painting, and general maintenance on various state-owned bridges.

Justification:

Will preserve existing structures, increase safety, and improve highway beautification.

Connection to Long-Range Transportation Planning Goals:

1.C Improve System Safety -- Eliminate hazardous or substandard conditions.

2.A Improve and Maintain the Existing Infrastructure -- Improve the condition of roadway systems

(pavement, bridges, tunnels).



Page 329 of 514 2023-2026



Highway Preservation

National Highway System

Areawide Bridge Replacement And Rehabilitation

(Funding in Thousands)

National Highway Performance Program (National Highway System, Interstate Maintenance, Bridge (on-System))

Phase	FY 2023 Federal Funds	FY 2023 Matching Funds	FY 2024 Federal Funds	FY 2024 Matching Funds	FY 2025 Federal Funds	FY 2025 Matching Funds	FY 2026 Federal Funds	FY 2026 Matching Funds	Total Four-Year Funding Request
CON	\$32,000	\$8,000	\$24,000	\$6,000	\$24,000	\$6,000	\$24,000	\$6,000	\$130,000
OTH	\$0	\$0	\$0	\$0	\$0	\$0	\$0	\$0	\$0
ENG	\$3,200	\$800	\$2,400	\$600	\$2,400	\$600	\$1,200	\$300	\$11,500
PL	\$320	\$80	\$160	\$40	\$160	\$40	\$160	\$40	\$1,000
ROW	\$320	\$80	\$160	\$40	\$160	\$40	\$160	\$40	\$1,000
Subtotal	\$35,840	\$8,960	\$26,720	\$6,680	\$26,720	\$6,680	\$25,520	\$6,380	\$143,500

Surface Transportation Block Grant Program

Phase	FY 2023 Federal Funds	FY 2023 Matching Funds	FY 2024 Federal Funds	FY 2024 Matching Funds	FY 2025 Federal Funds	FY 2025 Matching Funds	FY 2026 Federal Funds	FY 2026 Matching Funds	Total Four-Year Funding Request
CON	\$16,000	\$4,000	\$12,000	\$3,000	\$12,000	\$3,000	\$12,000	\$3,000	\$65,000
OTH	\$0	\$0	\$0	\$0	\$0	\$0	\$0	\$0	\$0
ENG	\$8,000	\$2,000	\$8,000	\$2,000	\$4,800	\$1,200	\$4,800	\$1,200	\$32,000
PL	\$480	\$120	\$480	\$120	\$240	\$60	\$240	\$60	\$1,800
ROW	\$480	\$120	\$320	\$80	\$320	\$80	\$320	\$80	\$1,800
Subtotal	\$24,960	\$6,240	\$20,800	\$5,200	\$17,360	\$4,340	\$17,360	\$4,340	\$100,600
Total	\$60,800	\$15,200	\$47,520	\$11,880	\$44,080	\$11,020	\$42,880	\$10,720	\$244,100

Page 330 of 514 2023-2026



Highway Preservation

National Highway System

Areawide Resurfacing And Rehabilitation

TIP ID 60-9501-11 Year of Operation Ongoing

Agency SHA - Regional Project Type Road resurfacing/rehabilitation

Project Category Highway Preservation Functional Class Varies

Conformity Status Exempt Physical Data NA

CIP or CTP ID(s) A-20 Est. Total Cost \$359,400,000

Description:

This is an ongoing program to provide periodic resurfacing and upgrading of auxiliary features on State highways. These are non-capacity improvements which may include but are not limited to milling, patching, sealing, and resurfacing of existing deteriorated state roadways. Other improvements such as ADA or guardrail may be included incidental to other resurfacing and rehabilitation improvements.

Justification:

Will improve safety and the flow of traffic. This project listing represents a large funding request for many small resurfacing projects throughout the Baltimore region. Project selection is based upon need and is subject to change.

Connection to Long-Range Transportation Planning Goals:

- 1.C Improve System Safety -- Eliminate hazardous or substandard conditions.
- 2.A Improve and Maintain the Existing Infrastructure -- Improve the condition of roadway systems (pavement, bridges, tunnels).
- 3.B Improve Accessibility -- Improve ADA-related conditions for pedestrians / transit riders.



Page 331 of 514 2023-2026



Highway Preservation

National Highway System

Areawide Resurfacing And Rehabilitation

(Funding in Thousands)

Highway Safety Improvement Program

Phase	FY 2023 Federal Funds	FY 2023 Matching Funds	FY 2024 Federal Funds	FY 2024 Matching Funds	FY 2025 Federal Funds	FY 2025 Matching Funds	FY 2026 Federal Funds	FY 2026 Matching Funds	Total Four-Year Funding Request
CON	\$4,000	\$1,000	\$4,000	\$1,000	\$4,000	\$1,000	\$4,000	\$1,000	\$20,000
OTH	\$0	\$0	\$0	\$0	\$0	\$0	\$0	\$0	\$0
ENG	\$400	\$100	\$400	\$100	\$80	\$20	\$80	\$20	\$1,200
PL	\$40	\$10	\$40	\$10	\$40	\$10	\$40	\$10	\$200
ROW	\$40	\$10	\$40	\$10	\$40	\$10	\$40	\$10	\$200
Subtotal	\$4,480	\$1,120	\$4,480	\$1,120	\$4,160	\$1,040	\$4,160	\$1,040	\$21,600

National Highway Performance Program (National Highway System, Interstate Maintenance, Bridge (on-System))

Phase	FY 2023 Federal Funds	FY 2023 Matching Funds	FY 2024 Federal Funds	FY 2024 Matching Funds	FY 2025 Federal Funds	FY 2025 Matching Funds	FY 2026 Federal Funds	FY 2026 Matching Funds	Total Four-Year Funding Request
CON	\$48,000	\$12,000	\$40,000	\$10,000	\$24,000	\$6,000	\$24,000	\$6,000	\$170,000
OTH	\$0	\$0	\$0	\$0	\$0	\$0	\$0	\$0	\$0
ENG	\$1,600	\$400	\$800	\$200	\$400	\$100	\$400	\$100	\$4,000
PL	\$320	\$80	\$160	\$40	\$160	\$40	\$160	\$40	\$1,000
ROW	\$160	\$40	\$160	\$40	\$160	\$40	\$160	\$40	\$800
Subtotal	\$50,080	\$12,520	\$41,120	\$10,280	\$24,720	\$6,180	\$24,720	\$6,180	\$175,800

Page 332 of 514 2023-2026



Highway Preservation

National Highway System

Areawide Resurfacing And Rehabilitation

(Funding in Thousands)

Surface Transportation Block Grant Program

Phase	FY 2023 Federal Funds	FY 2023 Matching Funds	FY 2024 Federal Funds	FY 2024 Matching Funds	FY 2025 Federal Funds	FY 2025 Matching Funds	FY 2026 Federal Funds	FY 2026 Matching Funds	Total Four-Year Funding Request
CON	\$32,000	\$8,000	\$32,000	\$8,000	\$28,000	\$7,000	\$28,000	\$7,000	\$150,000
ОТН	\$0	\$0	\$0	\$0	\$0	\$0	\$0	\$0	\$0
ENG	\$2,000	\$500	\$1,600	\$400	\$800	\$200	\$800	\$200	\$6,500
PL	\$1,200	\$300	\$1,200	\$300	\$600	\$150	\$600	\$150	\$4,500
ROW	\$320	\$80	\$160	\$40	\$160	\$40	\$160	\$40	\$1,000
Subtotal	\$35,520	\$8,880	\$34,960	\$8,740	\$29,560	\$7,390	\$29,560	\$7,390	\$162,000
			1						
Total	\$90,080	\$22,520	\$80,560	\$20,140	\$58,440	\$14,610	\$58,440	\$14,610	\$359,400

Page 333 of 514 2023-2026



Highway Preservation

National Highway System

Areawide Safety And Spot Improvements

TIP ID 60-9508-19 Year of Operation Ongoing

Agency SHA - Regional Project Type Other

Project Category Highway Preservation Functional Class NA

Conformity Status Exempt Physical Data NA

CIP or CTP ID(s) A-20 **Est. Total Cost** \$220,250,000

Description:

This is an ongoing program to provide localized improvements to address safety and/or operational issues on State highways. These are highway improvements which may include but are not limited to projects dealing with bypass lanes, acceleration and deceleration lanes, turn lanes, rail crossings, intersection realignment, geometric improvements, safety improvements including bridge, bicycle, and pedestrian safety improvements, pavement markers, ADA improvements, guardrails, and roundabouts. Other improvements such as slope repairs, drainage improvements, and joint sealing may be included incidental to other safety improvements.

Justification:

Will improve safety and the flow of traffic, thereby reducing fatalities, injuries, congestion, and queuing.

Connection to Long-Range Transportation Planning Goals:

- 1.C Improve System Safety -- Eliminate hazardous or substandard conditions.
- 1.E Improve System Safety -- Improve safety conditions for pedestrians and bicyclists.
- 2.A Improve and Maintain the Existing Infrastructure -- Improve the condition of roadway systems (pavement, bridges, tunnels).

Page 334 of 514 2023-2026

SHA - Regional

2023 - 2026 Transportation Improvement Program

Highway Preservation

National Highway System

Areawide Safety And Spot Improvements

(Funding in Thousands)

Congestion Mitigation and Air Quality

Phase	FY 2023 Federal Funds	FY 2023 Matching Funds	FY 2024 Federal Funds	FY 2024 Matching Funds	FY 2025 Federal Funds	FY 2025 Matching Funds	FY 2026 Federal Funds	FY 2026 Matching Funds	Total Four-Year Funding Request
CON	\$2,000	\$500	\$2,000	\$500	\$2,000	\$500	\$2,000	\$500	\$10,000
OTH	\$0	\$0	\$0	\$0	\$0	\$0	\$0	\$0	\$0
ENG	\$80	\$20	\$80	\$20	\$80	\$20	\$80	\$20	\$400
PL	\$400	\$100	\$200	\$50	\$200	\$50	\$200	\$50	\$1,250
ROW	\$40	\$10	\$40	\$10	\$40	\$10	\$40	\$10	\$200
Subtotal	\$2,520	\$630	\$2,320	\$580	\$2,320	\$580	\$2,320	\$580	\$11,850

Page 335 of 514 2023-2026



Highway Preservation

National Highway System

Areawide Safety And Spot Improvements

(Funding in Thousands)

Highway Safety Improvement Program

Phase	FY 2023 Federal Funds	FY 2023 Matching Funds	FY 2024 Federal Funds	FY 2024 Matching Funds	FY 2025 Federal Funds	FY 2025 Matching Funds	FY 2026 Federal Funds	FY 2026 Matching Funds	Total Four-Year Funding Request
CON	\$16,000	\$4,000	\$16,000	\$4,000	\$8,000	\$2,000	\$8,000	\$2,000	\$60,000
OTH	\$0	\$0	\$0	\$0	\$0	\$0	\$0	\$0	\$0
ENG	\$2,000	\$500	\$2,000	\$500	\$400	\$100	\$400	\$0	\$5,900
PL	\$720	\$180	\$1,200	\$300	\$1,200	\$300	\$1,200	\$400	\$5,500
ROW	\$240	\$60	\$240	\$60	\$160	\$40	\$160	\$40	\$1,000
Subtotal	\$18,960	\$4,740	\$19,440	\$4,860	\$9,760	\$2,440	\$9,760	\$2,440	\$72,400

National Highway Performance Program (National Highway System, Interstate Maintenance, Bridge (on-System))

Phase	FY 2023 Federal Funds	FY 2023 Matching Funds	FY 2024 Federal Funds	FY 2024 Matching Funds	FY 2025 Federal Funds	FY 2025 Matching Funds	FY 2026 Federal Funds	FY 2026 Matching Funds	Total Four-Year Funding Request
CON	\$11,200	\$2,800	\$8,000	\$2,000	\$8,000	\$2,000	\$8,000	\$2,000	\$44,000
OTH	\$0	\$0	\$0	\$0	\$0	\$0	\$0	\$0	\$0
ENG	\$1,600	\$400	\$800	\$200	\$800	\$200	\$800	\$0	\$4,800
PL	\$160	\$40	\$160	\$40	\$160	\$40	\$160	\$240	\$1,000
ROW	\$640	\$160	\$640	\$160	\$640	\$160	\$640	\$160	\$3,200
Subtotal	\$13,600	\$3,400	\$9,600	\$2,400	\$9,600	\$2,400	\$9,600	\$2,400	\$53,000

Page 336 of 514 2023-2026



Highway Preservation

National Highway System

Areawide Safety And Spot Improvements

(Funding in Thousands)

Surface Transportation Block Grant Program

Phase	FY 2023 Federal Funds	FY 2023 Matching Funds	FY 2024 Federal Funds	FY 2024 Matching Funds	FY 2025 Federal Funds	FY 2025 Matching Funds	FY 2026 Federal Funds	FY 2026 Matching Funds	Total Four-Year Funding Request
CON	\$12,000	\$3,000	\$12,000	\$3,000	\$12,000	\$3,000	\$12,000	\$3,000	\$60,000
ОТН	\$0	\$0	\$0	\$0	\$0	\$0	\$0	\$0	\$0
ENG	\$3,200	\$800	\$1,600	\$400	\$1,600	\$400	\$1,600	\$400	\$10,000
PL	\$800	\$200	\$800	\$200	\$800	\$200	\$800	\$200	\$4,000
ROW	\$2,400	\$600	\$1,600	\$400	\$1,600	\$400	\$1,600	\$400	\$9,000
Subtotal	\$18,400	\$4,600	\$16,000	\$4,000	\$16,000	\$4,000	\$16,000	\$4,000	\$83,000
Total	\$53,480	\$13,370	\$47,360	\$11,840	\$37,680	\$9,420	\$37,680	\$9,420	\$220,250

Page 337 of 514 2023-2026



Highway Preservation

National Highway System

Areawide Urban Reconstruction

TIP ID 60-9511-19 Year of Operation Ongoing

Agency SHA - Regional Project Type Other

Project Category Highway Preservation Functional Class NA

Conformity Status Exempt Physical Data NA

CIP or CTP ID(s) A-20 **Est. Total Cost** \$9,305,000

Description:

This is an ongoing program to provide roadway rehabilitation and streetscape improvements on State highways in towns and urban areas. These are non-capacity highway improvements which may include but are not limited to projects dealing with drainage, curb and gutter, pavement milling and resurfacing, sidewalks, streetscapes, signs, and markings and lighting improvements.

Justification:

Will improve safety and the flow of traffic, thereby reducing delay, queuing and congestion. This will also enhance the surrounding environment and community.

Connection to Long-Range Transportation Planning Goals:

- 1.C Improve System Safety -- Eliminate hazardous or substandard conditions.
- 2.A Improve and Maintain the Existing Infrastructure -- Improve the condition of roadway systems (pavement, bridges, tunnels).
- 2.F Improve and Maintain the Existing Infrastructure -- Improve the condition of pedestrian and bicycle facilities.



Page 338 of 514 2023-2026



Highway Preservation

National Highway System

Areawide Urban Reconstruction

(Funding in Thousands)

National Highway Performance Program (National Highway System, Interstate Maintenance, Bridge (on-System))

Phase	FY 2023 Federal Funds	FY 2023 Matching Funds	FY 2024 Federal Funds	FY 2024 Matching Funds	FY 2025 Federal Funds	FY 2025 Matching Funds	FY 2026 Federal Funds	FY 2026 Matching Funds	Total Four-Year Funding Request
CON	\$40	\$10	\$20	\$5	\$20	\$5	\$20	\$5	\$125
OTH	\$0	\$0	\$0	\$0	\$0	\$0	\$0	\$0	\$0
ENG	\$8	\$2	\$8	\$2	\$8	\$2	\$8	\$2	\$40
PL	\$4	\$1	\$4	\$1	\$4	\$1	\$4	\$1	\$20
ROW	\$4	\$1	\$4	\$1	\$4	\$1	\$4	\$1	\$20
Subtotal	\$56	\$14	\$36	\$9	\$36	\$9	\$36	\$9	\$205

Page 339 of 514 2023-2026



Highway Preservation

National Highway System

Areawide Urban Reconstruction

(Funding in Thousands)

Surface Transportation Block Grant Program

Phase	FY 2023 Federal Funds	FY 2023 Matching Funds	FY 2024 Federal Funds	FY 2024 Matching Funds	FY 2025 Federal Funds	FY 2025 Matching Funds	FY 2026 Federal Funds	FY 2026 Matching Funds	Total Four-Year Funding Request
CON	\$2,400	\$600	\$1,200	\$300	\$1,200	\$300	\$1,200	\$300	\$7,500
ОТН	\$0	\$0	\$0	\$0	\$0	\$0	\$0	\$0	\$0
ENG	\$240	\$60	\$80	\$20	\$80	\$20	\$80	\$20	\$600
PL	\$80	\$20	\$40	\$10	\$40	\$10	\$40	\$10	\$250
ROW	\$240	\$60	\$120	\$30	\$120	\$30	\$120	\$30	\$750
Subtotal	\$2,960	\$740	\$1,440	\$360	\$1,440	\$360	\$1,440	\$360	\$9,100
			1						
Total	\$3,016	\$754	\$1,476	\$369	\$1,476	\$369	\$1,476	\$369	\$9,305

Page 340 of 514 2023-2026



Morgan State University Transportation Research Program

TIP ID 60-0702-99 Year of Operation Ongoing

Agency SHA - Regional Project Type Miscellaneous

Project Category Miscellaneous Functional Class NA

Conformity Status Exempt Physical Data NA

CIP or CTP ID(s) NA Est. Total Cost \$90,000

Description:

Transportation research, education and technology transfer activities involving university faculty, staff and students.

Justification:

The project will support research and solutions to real world transportation issues and meet state and federal transportation objectives.



Connection to Long-Range Transportation Planning Goals:

9. Promote Informed Decision Making

Page 341 of 514 2023-2026

SHA - Regional

Miscellaneous

Morgan State University Transportation Research Program

(Funding in Thousands)

Other

Phase	FY 2023 Federal Funds	FY 2023 Matching Funds	FY 2024 Federal Funds	FY 2024 Matching Funds	FY 2025 Federal Funds	FY 2025 Matching Funds	FY 2026 Federal Funds	FY 2026 Matching Funds	Total Four-Year Funding Request
CON	\$0	\$0	\$0	\$0	\$0	\$0	\$0	\$0	\$0
OTH	\$45	\$0	\$45	\$0	\$0	\$0	\$0	\$0	\$90
ENG	\$0	\$0	\$0	\$0	\$0	\$0	\$0	\$0	\$0
PL	\$0	\$0	\$0	\$0	\$0	\$0	\$0	\$0	\$0
ROW	\$0	\$0	\$0	\$0	\$0	\$0	\$0	\$0	\$0
Subtotal	\$45	\$0	\$45	\$0	\$0	\$0	\$0	\$0	\$90
			, 1						
Total	\$45	\$0	\$45	\$0	\$0	\$0	\$0	\$0	\$90

Page 342 of 514 2023-2026



MD 175: Sellner Road/Race Road to McCarron Court

TIP ID 61-1701-41 **Year of Operation** 2025

Agency SHA - Anne Arundel County Project Type Roadway widening

Project Category Highway Capacity Functional Class Minor Arterial

Conformity Status Not Exempt **Physical Data** 2 to 6 lanes, 0.7 miles

CIP or CTP ID(s) AA4363 **Est. Total Cost** \$76,676,000

Description:

This project widens MD 175 from Sellner Road/Race Road to McCarron Court from two to six lanes, and reconfigures ramps in the NE and SW quadrants of the MD 295 interchange to create signalized left turns at MD 175. A shared use path on the south side of the road and bicycle compatible shoulders will extend from Race Road/Sellner Road to McCarron Court. The original project limits included the MD 175 segment from National Business Parkway to Sellner Road/Race Road. This segment was eliminated from the project to accommodate ongoing development in this area.

A 5% overhead increase has been added to federal funding flows for each project phase.

Justification:

This project will improve safety and operation along MD 175 and ease growing congestion related to the BRAC expansion at Fort Meade.

Jessup 175 Jessup 175 U.S. Army Fort George G. Meade

Connection to Long-Range Transportation Planning Goals:

- 2.F Improve and Maintain the Existing Infrastructure -- Improve the condition of pedestrian and bicycle facilities.
- 4. Increase Mobility
- 7.E Promote Prosperity and Economic Opportunity -- Improve access to existing communities and regional generators of economic activity.

Page 343 of 514 2023-2026

Highway Capacity

MD 175: Sellner Road/Race Road to McCarron Court

(Funding in Thousands)

Surface Transportation Block Grant Program

Phase	FY 2023 Federal Funds	FY 2023 Matching Funds	FY 2024 Federal Funds	FY 2024 Matching Funds	FY 2025 Federal Funds	FY 2025 Matching Funds	FY 2026 Federal Funds	FY 2026 Matching Funds	Total Four-Year Funding Request
CON	\$13,158	\$399	\$15,470	\$469	\$13,896	\$421	\$0	\$0	\$43,813
OTH	\$0	\$0	\$0	\$0	\$0	\$0	\$0	\$0	\$0
ENG	\$0	\$0	\$0	\$0	\$0	\$0	\$0	\$0	\$0
PL	\$0	\$0	\$0	\$0	\$0	\$0	\$0	\$0	\$0
ROW	\$0	\$0	\$0	\$0	\$0	\$0	\$0	\$0	\$0
Subtotal	\$13,158	\$399	\$15,470	\$469	\$13,896	\$421	\$0	\$0	\$43,813

Page 344 of 514 2023-2026

Highway Capacity

MD 175: Sellner Road/Race Road to McCarron Court

(Funding in Thousands)

Other

Phase	FY 2023 Federal Funds	FY 2023 Matching Funds	FY 2024 Federal Funds	FY 2024 Matching Funds	FY 2025 Federal Funds	FY 2025 Matching Funds	FY 2026 Federal Funds	FY 2026 Matching Funds	Total Four-Year Funding Request
CON	\$0	\$0	\$0	\$0	\$0	\$0	\$0	\$0	\$0
ОТН	\$0	\$0	\$0	\$0	\$0	\$0	\$0	\$0	\$0
ENG	\$0	\$0	\$0	\$0	\$0	\$0	\$0	\$0	\$0
PL	\$0	\$0	\$0	\$0	\$0	\$0	\$0	\$0	\$0
ROW	\$0	\$582	\$0	\$623	\$0	\$0	\$0	\$0	\$1,205
Subtotal	\$0	\$582	\$0	\$623	\$0	\$0	\$0	\$0	\$1,205
Total	\$13,158	\$981	\$15,470	\$1,092	\$13,896	\$421	\$0	\$0	\$45,018

Page 345 of 514 2023-2026



Highway Capacity

National Highway System

MD 2: US 50 to Arnold Road

TIP ID 61-2301-41 **Year of Operation** 2026

Agency SHA - Anne Arundel County Project Type Roadway widening

Project Category Highway Capacity Functional Class Other Principal Arterial

Conformity Status Not Exempt **Physical Data** 2 to 3 lanes, 1.25 miles

CIP or CTP ID(s) AA9081 **Est. Total Cost** \$16,503,000

Description:

This project will provide a continuous third lane on northbound MD 2 from US 50 to Arnold Road and sidewalk along northbound MD 2 from Chautaugua Road to Arnold Road and along Arnold Road from the B&A Trail to MD 2. This project was previously included in the FY 2022-2025 TIP as an Anne Arundel County project with TIP ID #11-2102-41.

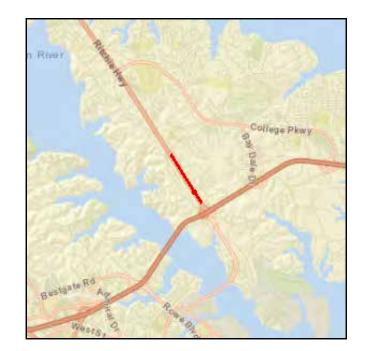
A 5% overhead increase has been added to federal funding flows for each project phase.

Justification:

This project will improve safety for vulnerable users and reduce congestion on MD 2.

Connection to Long-Range Transportation Planning Goals:

- 1.E Improve System Safety -- Improve safety conditions for pedestrians and bicyclists.
- 2.F Improve and Maintain the Existing Infrastructure -- Improve the condition of pedestrian and bicycle facilities.
- 4. Increase Mobility



Page 346 of 514 2023-2026



Highway Capacity

National Highway System

MD 2: US 50 to Arnold Road

(Funding in Thousands)

National Highway Performance Program (National Highway System, Interstate Maintenance, Bridge (on-System))

Phase	FY 2023 Federal Funds	FY 2023 Matching Funds	FY 2024 Federal Funds	FY 2024 Matching Funds	FY 2025 Federal Funds	FY 2025 Matching Funds	FY 2026 Federal Funds	FY 2026 Matching Funds	Total Four-Year Funding Request
CON	\$0	\$0	\$0	\$0	\$0	\$0	\$0	\$0	\$0
OTH	\$0	\$0	\$0	\$0	\$0	\$0	\$0	\$0	\$0
ENG	\$462	\$23	\$0	\$0	\$0	\$0	\$0	\$0	\$485
PL	\$0	\$0	\$0	\$0	\$0	\$0	\$0	\$0	\$0
ROW	\$0	\$0	\$0	\$0	\$0	\$0	\$0	\$0	\$0
Subtotal	\$462	\$23	\$0	\$0	\$0	\$0	\$0	\$0	\$485

Other

Phase	FY 2023 Federal Funds	FY 2023 Matching Funds	FY 2024 Federal Funds	FY 2024 Matching Funds	FY 2025 Federal Funds	FY 2025 Matching Funds	FY 2026 Federal Funds	FY 2026 Matching Funds	Total Four-Year Funding Request
CON	\$0	\$0	\$0	\$0	\$0	\$0	\$0	\$0	\$0
ОТН	\$0	\$0	\$0	\$0	\$0	\$0	\$0	\$0	\$0
ENG	\$0	\$110	\$0	\$0	\$0	\$0	\$0	\$0	\$110
PL	\$0	\$0	\$0	\$0	\$0	\$0	\$0	\$0	\$0
ROW	\$0	\$0	\$0	\$0	\$0	\$0	\$0	\$0	\$0
Subtotal	\$0	\$110	\$0	\$0	\$0	\$0	\$0	\$0	\$110
Total	\$462	\$133	\$0	\$0	\$0	\$0	\$0	\$0	\$595

Page 347 of 514 2023-2026



Highway Capacity

National Highway System

MD 3: Waugh Chapel Road/Riedel Road to MD32/I-97

TIP ID 61-2302-41 **Year of Operation** 2026

Agency SHA - Anne Arundel County Project Type Roadway widening

Project Category Highway Capacity Functional Class Other Principal Arterial

Conformity Status Not Exempt Physical Data 4 to 6 lanes, 1.60 miles

CIP or CTP ID(s) AA0371 **Est. Total Cost** \$21,800,000

Description:

This project will provide a continuous third lane on northbound MD 3 from St. Stephens Church Road to MD 175, a continuous third lane on southbound MD 3 from the MD 32 Ramp to Waugh Chapel Road/Riedel Road, a shared use path along MD 3 from MD 175 to Waugh Chapel/Riedel Road, and sidewalk and crosswalk improvements at the MD 3 and MD 175 intersection. This project was previously included in the FY 2022-2025 TIP as an Anne Arundel County project with TIP ID #11-2103-41.

A 5% overhead increase has been added to federal funding flows for each project phase.

Justification:

This project will improve safety for vulnerable users and improve operations along MD 3.

Dieus Miller et al. 178 Miller et al. 178 178

Connection to Long-Range Transportation Planning Goals:

- 1.E Improve System Safety -- Improve safety conditions for pedestrians and bicyclists.
- 2.F Improve and Maintain the Existing Infrastructure -- Improve the condition of pedestrian and bicycle facilities.
- 4. Increase Mobility
- 7.E Promote Prosperity and Economic Opportunity -- Improve access to existing communities and

Page 348 of 514 2023-2026

Highway Capacity

National Highway System

MD 3: Waugh Chapel Road/Riedel Road to MD32/I-97

(Funding in Thousands)

National Highway Performance Program (National Highway System, Interstate Maintenance, Bridge (on-System))

Phase	FY 2023 Federal Funds	FY 2023 Matching Funds	FY 2024 Federal Funds	FY 2024 Matching Funds	FY 2025 Federal Funds	FY 2025 Matching Funds	FY 2026 Federal Funds	FY 2026 Matching Funds	Total Four-Year Funding Request
CON	\$0	\$0	\$0	\$0	\$0	\$0	\$0	\$0	\$0
OTH	\$0	\$0	\$0	\$0	\$0	\$0	\$0	\$0	\$0
ENG	\$370	\$19	\$0	\$0	\$0	\$0	\$0	\$0	\$389
PL	\$0	\$0	\$0	\$0	\$0	\$0	\$0	\$0	\$0
ROW	\$0	\$0	\$0	\$0	\$0	\$0	\$0	\$0	\$0
Subtotal	\$370	\$19	\$0	\$0	\$0	\$0	\$0	\$0	\$389

Other

Phase	FY 2023 Federal Funds	FY 2023 Matching Funds	FY 2024 Federal Funds	FY 2024 Matching Funds	FY 2025 Federal Funds	FY 2025 Matching Funds	FY 2026 Federal Funds	FY 2026 Matching Funds	Total Four-Year Funding Request
CON	\$0	\$0	\$0	\$0	\$0	\$0	\$0	\$0	\$0
ОТН	\$0	\$0	\$0	\$0	\$0	\$0	\$0	\$0	\$0
ENG	\$0	\$93	\$0	\$0	\$0	\$0	\$0	\$0	\$93
PL	\$0	\$0	\$0	\$0	\$0	\$0	\$0	\$0	\$0
ROW	\$0	\$0	\$0	\$0	\$0	\$0	\$0	\$0	\$0
Subtotal	\$0	\$93	\$0	\$0	\$0	\$0	\$0	\$0	\$93
Total	\$370	\$112	\$0	\$0	\$0	\$0	\$0	\$0	\$482

Page 349 of 514 2023-2026



Highway Capacity

National Highway System

MD 170: Norcross Lane to Wieker Road

TIP ID 61-2303-41 **Year of Operation** 2025

Agency SHA - Anne Arundel County Project Type Roadway widening

Project Category Highway Capacity Functional Class Other Principal Arterial

Conformity Status Not Exempt Physical Data 2 to 4 lanes, 0.83 miles

CIP or CTP ID(s) AA1951 **Est. Total Cost** \$13,955,000

Description:

This project will include widening of MD 170 from Norcross Lane to Wieker Road to provide an additional through lane in each direction and increased capacity at the MD 170/MD 174 intersection. The project will also include new sidewalk and bicycle compatible shoulders. Shoulder width will be determined during design.

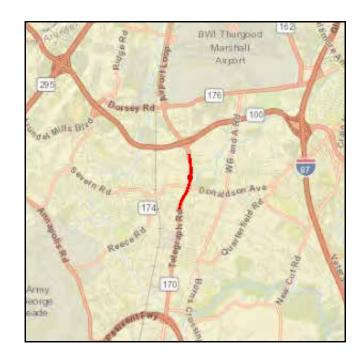
A 5% overhead increase has been added to federal funding flows for each project phase.

Justification:

This project will improve safety and operations along MD 170 from Norcross Lane to Wieker Road, including the MD 170/MD 174 intersection.

Connection to Long-Range Transportation Planning Goals:

- 2.F Improve and Maintain the Existing Infrastructure -- Improve the condition of pedestrian and bicycle facilities.
- 4. Increase Mobility
- 7.E Promote Prosperity and Economic Opportunity -- Improve access to existing communities and regional generators of economic activity.



Page 350 of 514 2023-2026



Highway Capacity

National Highway System

MD 170: Norcross Lane to Wieker Road

(Funding in Thousands)

National Highway Performance Program (National Highway System, Interstate Maintenance, Bridge (on-System))

Phase	FY 2023 Federal Funds	FY 2023 Matching Funds	FY 2024 Federal Funds	FY 2024 Matching Funds	FY 2025 Federal Funds	FY 2025 Matching Funds	FY 2026 Federal Funds	FY 2026 Matching Funds	Total Four-Year Funding Request
CON	\$0	\$0	\$0	\$0	\$0	\$0	\$0	\$0	\$0
OTH	\$0	\$0	\$0	\$0	\$0	\$0	\$0	\$0	\$0
ENG	\$368	\$8	\$0	\$0	\$0	\$0	\$0	\$0	\$376
PL	\$0	\$0	\$0	\$0	\$0	\$0	\$0	\$0	\$0
ROW	\$339	\$8	\$0	\$0	\$0	\$0	\$0	\$0	\$347
Subtotal	\$707	\$16	\$0	\$0	\$0	\$0	\$0	\$0	\$723
Total	\$707	\$16	\$0	\$0	\$0	\$0	\$0	\$0	\$723

Page 351 of 514 2023-2026



MD 214: MD 468 to Camp Letts Road

TIP ID 61-2304-41 **Year of Operation** 2026

Agency SHA - Anne Arundel County Project Type Roadway widening

Project Category Highway Capacity Functional Class Other Principal Arterial

Conformity Status Not Exempt **Physical Data** 2 to 4 lanes, 0.92 miles

CIP or CTP ID(s) AA0391 **Est. Total Cost** \$14,594,000

Description:

This project will add an additional lane in each lane direction and improve intersections from MD 468 to Camp Letts Road. The project also includes bicycle and pedestrian improvements. Project will include a shared use path along MD 214. Sidewalk will be determined during design. This project was previously included in the FY 2022-2025 TIP as an Anne Arundel County project with TIP ID #11-2104-41. Anne Arundel County is funding engineering in FY 2023.

Justification:

The project will improve safety for vulnerable users, reliability, and operations.

MIII Swamp Ro

Connection to Long-Range Transportation Planning Goals:

- 1.C Improve System Safety -- Eliminate hazardous or substandard conditions.
- 1.E Improve System Safety -- Improve safety conditions for pedestrians and bicyclists.

4. Increase Mobility

Page 352 of 514 2023-2026



Highway Capacity

MD 214: MD 468 to Camp Letts Road

(Funding in Thousands)

Other

Phase	FY 2023 Federal Funds	FY 2023 Matching Funds	FY 2024 Federal Funds	FY 2024 Matching Funds	FY 2025 Federal Funds	FY 2025 Matching Funds	FY 2026 Federal Funds	FY 2026 Matching Funds	Total Four-Year Funding Request
CON	\$0	\$0	\$0	\$0	\$0	\$0	\$0	\$0	\$0
ОТН	\$0	\$0	\$0	\$0	\$0	\$0	\$0	\$0	\$0
ENG	\$0	\$480	\$0	\$0	\$0	\$0	\$0	\$0	\$480
PL	\$0	\$0	\$0	\$0	\$0	\$0	\$0	\$0	\$0
ROW	\$0	\$0	\$0	\$0	\$0	\$0	\$0	\$0	\$0
Subtotal	\$0	\$480	\$0	\$0	\$0	\$0	\$0	\$0	\$480
[1 .						
Total	\$0	\$480	\$0	\$0	\$0	\$0	\$0	\$0	\$480

Page 353 of 514 2023-2026



Highway Preservation

National Highway System

MD 173: Bridge Replacement over Rock Creek

TIP ID 61-2101-13 Year of Operation TBD

Agency SHA - Anne Arundel County Project Type Bridge repair/deck replacement

Project Category Highway Preservation Functional Class Other Principal Arterial

Conformity Status Exempt Physical Data 2 to 2 lanes

CIP or CTP ID(s) NA Est. Total Cost \$5,189,000

Description:

The project will replace bridge no. 0204600 over Rock Creek. The new bridge will maintain two 11' lanes along with 5' 5" bicycle compatible shoulders. Engineering began in 2015 using state only funds. Construction is not currently funded.

A 5% overhead increase has been added to federal funding flows for each project phase.

Justification:

The deteriorating bridge requires replacement to maintain the safety and function of the roadway network. The existing bridge is rated in poor condition.

TO Should District the Control of th

Connection to Long-Range Transportation Planning Goals:

1.C Improve System Safety -- Eliminate hazardous or substandard conditions.

2.A Improve and Maintain the Existing Infrastructure -- Improve the condition of roadway systems (pavement, bridges, tunnels).

Page 354 of 514 2023-2026



Highway Preservation

National Highway System

MD 173: Bridge Replacement over Rock Creek

(Funding in Thousands)

National Highway Performance Program (National Highway System, Interstate Maintenance, Bridge (on-System))

Phase	FY 2023 Federal Funds	FY 2023 Matching Funds	FY 2024 Federal Funds	FY 2024 Matching Funds	FY 2025 Federal Funds	FY 2025 Matching Funds	FY 2026 Federal Funds	FY 2026 Matching Funds	Total Four-Year Funding Request
CON	\$0	\$0	\$0	\$0	\$0	\$0	\$0	\$0	\$0
OTH	\$0	\$0	\$0	\$0	\$0	\$0	\$0	\$0	\$0
ENG	\$53	\$0	\$210	\$87	\$0	\$0	\$0	\$0	\$350
PL	\$0	\$0	\$0	\$0	\$0	\$0	\$0	\$0	\$0
ROW	\$0	\$0	\$0	\$0	\$0	\$0	\$0	\$0	\$0
Subtotal	\$53	\$0	\$210	\$87	\$0	\$0	\$0	\$0	\$350
Total	\$53	\$0	\$210	\$87	\$0	\$0	\$0	\$0	\$350

Page 355 of 514 2023-2026



Highway Capacity

National Highway System

I-695: US 40 to MD 144

TIP ID 63-1601-41 **Year of Operation** 2021

Agency SHA - Baltimore County Project Type Roadway widening

Project Category Highway Capacity Functional Class Interstate

Conformity Status Not Exempt Physical Data 3 to 4 lanes, 1.2 miles

CIP or CTP ID(s) BA7271 **Est. Total Cost** \$133,248,000

Description:

This project will widen the I-695 outer loop from US 40 to MD 144 from three to four through lanes. This project will also accommodate the final configuration of this section of the beltway. The noise barrier on the inner loop will be replaced and extended from south of Shady Nook Avenue to US 40 as part of this project. Construction on the noise barrier will begin in summer 2022. The project opened to traffic in summer 2021. The noise barrier is funded for construction beyond the open to traffic date.

A 5% overhead increase has been added to federal funding flows for each project phase.

Justification:

This project will provide additional capacity and improve safety and operations on this segment of I-695.

Security Blvd Estmondus Fraderick Ave Catonsville 144 166

Connection to Long-Range Transportation Planning Goals:

- 1.C Improve System Safety -- Eliminate hazardous or substandard conditions.
- 2.A Improve and Maintain the Existing Infrastructure -- Improve the condition of roadway systems (pavement, bridges, tunnels).

4. Increase Mobility

Page 356 of 514 2023-2026



Highway Capacity

National Highway System

I-695: US 40 to MD 144

(Funding in Thousands)

National Highway Performance Program (National Highway System, Interstate Maintenance, Bridge (on-System))

Phase	FY 2023 Federal Funds	FY 2023 Matching Funds	FY 2024 Federal Funds	FY 2024 Matching Funds	FY 2025 Federal Funds	FY 2025 Matching Funds	FY 2026 Federal Funds	FY 2026 Matching Funds	Total Four-Year Funding Request
CON	\$0	\$8,930	\$0	\$6,483	\$0	\$0	\$0	\$0	\$15,413
ОТН	\$0	\$0	\$0	\$0	\$0	\$0	\$0	\$0	\$0
ENG	\$0	\$0	\$0	\$0	\$0	\$0	\$0	\$0	\$0
PL	\$0	\$0	\$0	\$0	\$0	\$0	\$0	\$0	\$0
ROW	\$0	\$13	\$0	\$0	\$0	\$0	\$0	\$0	\$13
Subtotal	\$0	\$8,943	\$0	\$6,483	\$0	\$0	\$0	\$0	\$15,426
Total	\$0	\$8,943	\$0	\$6,483	\$0	\$0	\$0	\$0	\$15,426

Page 357 of 514 2023-2026



Highway Capacity

National Highway System

I-695: I-70 to MD 43

TIP ID 63-1802-41 **Year of Operation** 2024

Agency SHA - Baltimore County Project Type Roadway widening

Project Category Highway Capacity Functional Class Interstate

Conformity Status Not Exempt Physical Data 6 to 8 lanes, 19 miles

CIP or CTP ID(s) BA0061 **Est. Total Cost** \$180,339,000

Description:

The purpose of this project is to utilize the inside shoulder to create a new travel lane on the inner and outer loops of I-695 during daily peak travel periods from I-70 to MD 43. This project primarily uses federal funding due to toll credits.

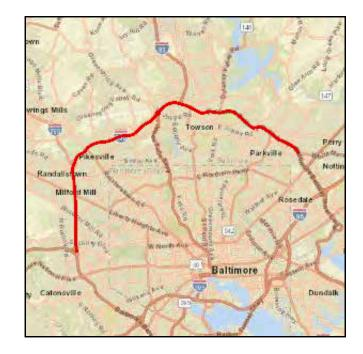
A 5% overhead increase has been added to federal funding flows for each project phase. The overall cost has decreased slightly from the 2022-2025 TIP as a result of reduced engineering needs.

Justification:

This project will address capacity, safety, and operations concerns along I-695.

Connection to Long-Range Transportation Planning Goals:

- 1.B Improve System Safety -- Apply safety-related management and operations techniques.
- 4. Increase Mobility
- 4.D Increase Mobility -- Apply mobility-related management and operations techniques.



Page 358 of 514 2023-2026



Highway Capacity

National Highway System

I-695: I-70 to MD 43

(Funding in Thousands)

National Highway Freight Program

Phase	FY 2023 Federal Funds	FY 2023 Matching Funds	FY 2024 Federal Funds	FY 2024 Matching Funds	FY 2025 Federal Funds	FY 2025 Matching Funds	FY 2026 Federal Funds	FY 2026 Matching Funds	Total Four-Year Funding Request
CON	\$10,486	\$13	\$0	\$0	\$0	\$0	\$0	\$0	\$10,499
OTH	\$0	\$0	\$0	\$0	\$0	\$0	\$0	\$0	\$0
ENG	\$0	\$0	\$0	\$0	\$0	\$0	\$0	\$0	\$0
PL	\$0	\$0	\$0	\$0	\$0	\$0	\$0	\$0	\$0
ROW	\$0	\$0	\$0	\$0	\$0	\$0	\$0	\$0	\$0
Subtotal	\$10,486	\$13	\$0	\$0	\$0	\$0	\$0	\$0	\$10,499

National Highway Performance Program (National Highway System, Interstate Maintenance, Bridge (on-System))

Phase	FY 2023 Federal Funds	FY 2023 Matching Funds	FY 2024 Federal Funds	FY 2024 Matching Funds	FY 2025 Federal Funds	FY 2025 Matching Funds	FY 2026 Federal Funds	FY 2026 Matching Funds	Total Four-Year Funding Request
CON	\$95,037	\$115	\$35,621	\$44	\$0	\$0	\$0	\$0	\$130,817
ОТН	\$0	\$0	\$0	\$0	\$0	\$0	\$0	\$0	\$0
ENG	\$0	\$0	\$0	\$0	\$0	\$0	\$0	\$0	\$0
PL	\$0	\$0	\$0	\$0	\$0	\$0	\$0	\$0	\$0
ROW	\$0	\$0	\$0	\$0	\$0	\$0	\$0	\$0	\$0
Subtotal	\$95,037	\$115	\$35,621	\$44	\$0	\$0	\$0	\$0	\$130,817
Total	\$105,523	\$128	\$35,621	\$44	\$0	\$0	\$0	\$0	\$141,316

Page 359 of 514 2023-2026



Highway Preservation

National Highway System

I-83: Bridge Replacement over Padonia Road

TIP ID 63-1701-13 **Year of Operation** 2022

Agency SHA - Baltimore County Project Type Bridge repair/deck replacement

Project Category Highway Preservation Functional Class Interstate

Conformity Status Exempt Physical Data 3 to 3 Lanes NB & SB

CIP or CTP ID(s) BA0381 **Est. Total Cost** \$26,676,000

Description:

This project replaces bridge nos. 306201 and 306202 carrying northbound and southbound traffic along I-83 over Padonia Road. The bridges will each carry three 12' lanes with 20' inside shoulders.

A 5% overhead increase has been added to federal funding flows for each project phase.

Justification:

The existing bridges, constructed in 1950, are rated in poor condition. These bridges serve as a major link along the I-83 commuter and freight route from southern Pennsylvania to Baltimore County and City.

Connection to Long-Range Transportation Planning Goals:

1.C Improve System Safety -- Eliminate hazardous or substandard conditions.

2.A Improve and Maintain the Existing Infrastructure -- Improve the condition of roadway systems (pavement, bridges, tunnels).



Page 360 of 514 2023-2026



Highway Preservation

National Highway System

I-83: Bridge Replacement over Padonia Road

(Funding in Thousands)

National Highway Performance Program (National Highway System, Interstate Maintenance, Bridge (on-System))

Phase	FY 2023 Federal Funds	FY 2023 Matching Funds	FY 2024 Federal Funds	FY 2024 Matching Funds	FY 2025 Federal Funds	FY 2025 Matching Funds	FY 2026 Federal Funds	FY 2026 Matching Funds	Total Four-Year Funding Request
CON	\$141	\$0	\$0	\$0	\$0	\$0	\$0	\$0	\$141
OTH	\$0	\$0	\$0	\$0	\$0	\$0	\$0	\$0	\$0
ENG	\$0	\$0	\$0	\$0	\$0	\$0	\$0	\$0	\$0
PL	\$0	\$0	\$0	\$0	\$0	\$0	\$0	\$0	\$0
ROW	\$0	\$0	\$0	\$0	\$0	\$0	\$0	\$0	\$0
Subtotal	\$141	\$0	\$0	\$0	\$0	\$0	\$0	\$0	\$141
Total	\$141	\$0	\$0	\$0	\$0	\$0	\$0	\$0	\$141

Page 361 of 514 2023-2026



Highway Preservation

National Highway System

US 1: Bridge Replacement over CSX

TIP ID 63-1704-13 **Year of Operation** 2022

Agency SHA - Baltimore County Project Type Bridge repair/deck replacement

Project Category Highway Preservation Functional Class Other Principal Arterial

Conformity Status Exempt Physical Data 4 to 4 Lanes

CIP or CTP ID(s) BA5341 **Est. Total Cost** \$37,008,000

Description:

This project will replace bridge no. 03008 along US 1 (Washington Boulevard) over CSX railroad track and property. An 8' shoulder is planned on both sides of the roadway with a 5' sidewalk on the west side of the bridge. This project will extend the 5' sidewalk approximately 1,000 feet along southbound US 1 to the Guinness Open Gate Brewery, with a controlled pedestrian crossing at the existing signal adjacent to the brewery. Additional utility work is funded beyond the year of operation.

A 5% overhead increase has been added to federal funding flows for each project phase.

Justification:

The existing bridge, built in 1930, is rated in poor condition.

Elginige Elginige The state of the state o

Connection to Long-Range Transportation Planning Goals:

1.C Improve System Safety -- Eliminate hazardous or substandard conditions.

2.A Improve and Maintain the Existing Infrastructure -- Improve the condition of roadway systems (pavement, bridges, tunnels).

Page 362 of 514 2023-2026



Highway Preservation

National Highway System

US 1: Bridge Replacement over CSX

(Funding in Thousands)

National Highway Performance Program (National Highway System, Interstate Maintenance, Bridge (on-System))

Phase	FY 2023 Federal Funds	FY 2023 Matching Funds	FY 2024 Federal Funds	FY 2024 Matching Funds	FY 2025 Federal Funds	FY 2025 Matching Funds	FY 2026 Federal Funds	FY 2026 Matching Funds	Total Four-Year Funding Request
CON	\$686	\$11	\$683	\$11	\$677	\$9	\$463	\$9	\$2,549
OTH	\$0	\$0	\$0	\$0	\$0	\$0	\$0	\$0	\$0
ENG	\$0	\$0	\$0	\$0	\$0	\$0	\$0	\$0	\$0
PL	\$0	\$0	\$0	\$0	\$0	\$0	\$0	\$0	\$0
ROW	\$0	\$0	\$0	\$0	\$0	\$0	\$0	\$0	\$0
Subtotal	\$686	\$11	\$683	\$11	\$677	\$9	\$463	\$9	\$2,549
Total	\$686	\$11	\$683	\$11	\$677	\$9	\$463	\$9	\$2,549

Page 363 of 514 2023-2026



Highway Preservation

National Highway System

US 40: Bridge Replacements over Little & Big Gunpowder Falls

TIP ID 63-1706-13 **Year of Operation** 2023

Agency SHA - Baltimore County Project Type Bridge repair/deck replacement

Project Category Highway Preservation Functional Class Other Principal Arterial

Conformity Status Exempt Physical Data 4 to 4 lanes

CIP or CTP ID(s) BA6091 **Est. Total Cost** \$32,640,000

Description:

This project will replace and widen the superstructure on bridge nos. 0303403 and 0303404 along eastbound and westbound US 40 over Little Gunpowder Falls and bridge nos. 0303503 and 0303504 along eastbound and westbound US 40 over Big Gunpowder Falls. The new bridge superstructures will maintain two 12' lanes on each bridge, as well as 4' inside shoulders and 10' outside shoulders to match the approach roadways.

A 5% overhead increase has been added to federal funding flows for each project phase.

Justification:

The existing bridges, built in 1935, are rated in poor condition.

Ringsville Townsey Manual Man

Connection to Long-Range Transportation Planning Goals:

1.C Improve System Safety -- Eliminate hazardous or substandard conditions.

2.A Improve and Maintain the Existing Infrastructure -- Improve the condition of roadway systems (pavement, bridges, tunnels).

Page 364 of 514 2023-2026



Highway Preservation

National Highway System

US 40: Bridge Replacements over Little & Big Gunpowder Falls

(Funding in Thousands)

National Highway Performance Program (National Highway System, Interstate Maintenance, Bridge (on-System))

Phase	FY 2023 Federal Funds	FY 2023 Matching Funds	FY 2024 Federal Funds	FY 2024 Matching Funds	FY 2025 Federal Funds	FY 2025 Matching Funds	FY 2026 Federal Funds	FY 2026 Matching Funds	Total Four-Year Funding Request
CON	\$154	\$0	\$0	\$0	\$0	\$0	\$0	\$0	\$154
OTH	\$0	\$0	\$0	\$0	\$0	\$0	\$0	\$0	\$0
ENG	\$0	\$0	\$0	\$0	\$0	\$0	\$0	\$0	\$0
PL	\$0	\$0	\$0	\$0	\$0	\$0	\$0	\$0	\$0
ROW	\$0	\$0	\$0	\$0	\$0	\$0	\$0	\$0	\$0
Subtotal	\$154	\$0	\$0	\$0	\$0	\$0	\$0	\$0	\$154
Total	\$154	\$0	\$0	\$0	\$0	\$0	\$0	\$0	\$154

Page 365 of 514 2023-2026



MD 151/MD 151B: Bridge Replacements

TIP ID 63-2001-13 **Year of Operation** 2024

Agency SHA - Baltimore County Project Type Bridge repair/deck replacement

Project Category Highway Preservation Functional Class Minor Arterial

Conformity Status Exempt **Physical Data** #0309900: 4 to 4; #0335100: 2 to 2; #0335000: 1 to 1

CIP or CTP ID(s) BA8602 **Est. Total Cost** \$30,823,000

Description:

This project replaces bridge no. 0309900 on MD 151 and bridge nos. 0335100 and 0335000 on MD 151B. Bridge no. 0309900 will include an 8' outside shoulder and a 3' inside shoulder with a 5' sidewalk along the southbound roadway. Bridge no. 0335100 will include an 8' shoulder on both sides of the bridge with a 5' sidewalk along the northbound roadway. Bridge no. 0335000 will include a 5' outside shoulder and an 8' inside shoulder. No sidewalk is proposed for this bridge. Bridge work is anticipated to be completed in FY 2024. Utility work will continue into FY 2025.

A 5% overhead increase has been added to federal funding flows for each project phase.

Justification:

This project will replace two bridges built in 1954 and 1957 rated in poor condition and one bridge built in 1957 rated in fair condition. Baltimore County has identified the replacement of these bridges as important for the redevelopment of this area.

Dundalk To bear Street To bear Street Sparrows Old Street Day Old Street Day

Connection to Long-Range Transportation Planning Goals:

- 1.C Improve System Safety -- Eliminate hazardous or substandard conditions.
- 2.A Improve and Maintain the Existing Infrastructure -- Improve the condition of roadway systems (pavement, bridges, tunnels).

7.D Promote Prosperity and Economic Opportunity -- Invest within local- and state-designated growth areas.

Page 366 of 514 2023-2026

SHA - Baltimore County

2023 - 2026 Transportation Improvement Program

Highway Preservation

MD 151/MD 151B: Bridge Replacements

(Funding in Thousands)

Surface Transportation Block Grant Program

Phase	FY 2023 Federal Funds	FY 2023 Matching Funds	FY 2024 Federal Funds	FY 2024 Matching Funds	FY 2025 Federal Funds	FY 2025 Matching Funds	FY 2026 Federal Funds	FY 2026 Matching Funds	Total Four-Year Funding Request
CON	\$7,002	\$6	\$3,293	\$0	\$61	\$0	\$0	\$0	\$10,362
ОТН	\$0	\$0	\$0	\$0	\$0	\$0	\$0	\$0	\$0
ENG	\$0	\$0	\$0	\$0	\$0	\$0	\$0	\$0	\$0
PL	\$0	\$0	\$0	\$0	\$0	\$0	\$0	\$0	\$0
ROW	\$0	\$0	\$0	\$0	\$0	\$0	\$0	\$0	\$0
Subtotal	\$7,002	\$6	\$3,293	\$0	\$61	\$0	\$0	\$0	\$10,362
Total	\$7,002	\$6	\$3,293	\$0	\$61	\$0	\$0	\$0	\$10,362

Page 367 of 514 2023-2026



Highway Preservation

National Highway System

I-695: Bridge Replacement on Putty Hill Avenue

TIP ID 63-2002-13 **Year of Operation** 2025

Agency SHA - Baltimore County Project Type Bridge repair/deck replacement

Project Category Highway Preservation Functional Class Interstate

Conformity Status Exempt Physical Data 2 to 2 lanes

CIP or CTP ID(s) BA1451 **Est. Total Cost** \$17,493,000

Description:

This project replaces bridge no. 0317400 on Putty Hill Avenue over I-695. The new bridge will maintain two 12' lanes and include 6' bicycle-compatible shoulders with 5'8" sidewalks on both sides of the bridge. The estimated total cost has increased by \$1.3 million as a result of increased utility design and construction costs. The engineering and right-of-way phases for this project were originally funded as part of the Areawide Bridge Replacement and Rehabilitation project (60-9310-13).

A 5% overhead increase has been added to federal funding flows for each project phase.

Justification:

The existing bridge, built in 1961, is rated in poor condition.

Parkville Discorder

Connection to Long-Range Transportation Planning Goals:

1.C Improve System Safety -- Eliminate hazardous or substandard conditions.

2.A Improve and Maintain the Existing Infrastructure -- Improve the condition of roadway systems (pavement, bridges, tunnels).

2.F Improve and Maintain the Existing Infrastructure -- Improve the condition of pedestrian and bicycle facilities.

Page 368 of 514 2023-2026



Highway Preservation

National Highway System

I-695: Bridge Replacement on Putty Hill Avenue

(Funding in Thousands)

National Highway Performance Program (National Highway System, Interstate Maintenance, Bridge (on-System))

Phase	FY 2023 Federal Funds	FY 2023 Matching Funds	FY 2024 Federal Funds	FY 2024 Matching Funds	FY 2025 Federal Funds	FY 2025 Matching Funds	FY 2026 Federal Funds	FY 2026 Matching Funds	Total Four-Year Funding Request
CON	\$4,411	\$284	\$4,385	\$271	\$0	\$0	\$0	\$0	\$9,351
OTH	\$0	\$0	\$0	\$0	\$0	\$0	\$0	\$0	\$0
ENG	\$0	\$0	\$0	\$0	\$0	\$0	\$0	\$0	\$0
PL	\$0	\$0	\$0	\$0	\$0	\$0	\$0	\$0	\$0
ROW	\$95	\$0	\$0	\$0	\$0	\$0	\$0	\$0	\$95
Subtotal	\$4,506	\$284	\$4,385	\$271	\$0	\$0	\$0	\$0	\$9,446
			, 1						
Total	\$4,506	\$284	\$4,385	\$271	\$0	\$0	\$0	\$0	\$9,446

Page 369 of 514 2023-2026



Highway Preservation

National Highway System

I-695: Reconstruction of Interchange at I-70

TIP ID 63-2201-12 **Year of Operation** 2027

Agency SHA - Baltimore County Project Type Road reconstruction

Project Category Highway Preservation Functional Class Interstate

Conformity Status Not Exempt Physical Data TBD

CIP or CTP ID(s) BA0062 **Est. Total Cost** \$203,168,000

Description:

This project will reconstruct the interchange at I-695 and I-70 and replace the existing bridges within the interchange. The ultimate configuration will be determined through the design build process. This project primarily uses federal funding due to toll credits.

A 5% overhead increase has been added to federal funding flows for each project phase.

Justification:

This project will address capacity, safety and operation of the I-695/I-70 interchange.

Connection to Long-Range Transportation Planning Goals:

- 1.C Improve System Safety -- Eliminate hazardous or substandard conditions.
- 2.A Improve and Maintain the Existing Infrastructure -- Improve the condition of roadway systems (pavement, bridges, tunnels).

4. Increase Mobility

Page 370 of 514 2023-2026

SHA - Baltimore County

2023 - 2026 Transportation Improvement Program

Highway Preservation

National Highway System

I-695: Reconstruction of Interchange at I-70

(Funding in Thousands)

National Highway Freight Program

Phase	FY 2023 Federal Funds	FY 2023 Matching Funds	FY 2024 Federal Funds	FY 2024 Matching Funds	FY 2025 Federal Funds	FY 2025 Matching Funds	FY 2026 Federal Funds	FY 2026 Matching Funds	Total Four-Year Funding Request
CON	\$0	\$0	\$0	\$0	\$14,963	\$750	\$14,963	\$750	\$31,426
OTH	\$0	\$0	\$0	\$0	\$0	\$0	\$0	\$0	\$0
ENG	\$0	\$0	\$0	\$0	\$0	\$0	\$0	\$0	\$0
PL	\$0	\$0	\$0	\$0	\$0	\$0	\$0	\$0	\$0
ROW	\$0	\$0	\$0	\$0	\$0	\$0	\$0	\$0	\$0
Subtotal	\$0	\$0	\$0	\$0	\$14,963	\$750	\$14,963	\$750	\$31,426

Page 371 of 514 2023-2026



Highway Preservation

National Highway System

I-695: Reconstruction of Interchange at I-70

(Funding in Thousands)

National Highway Performance Program (National Highway System, Interstate Maintenance, Bridge (on-System))

Phase	FY 2023 Federal Funds	FY 2023 Matching Funds	FY 2024 Federal Funds	FY 2024 Matching Funds	FY 2025 Federal Funds	FY 2025 Matching Funds	FY 2026 Federal Funds	FY 2026 Matching Funds	Total Four-Year Funding Request
CON	\$0	\$0	\$72,359	\$3,627	\$53,685	\$2,691	\$14,723	\$738	\$147,823
OTH	\$0	\$0	\$0	\$0	\$0	\$0	\$0	\$0	\$0
ENG	\$857	\$91	\$0	\$0	\$0	\$0	\$0	\$0	\$948
PL	\$0	\$0	\$0	\$0	\$0	\$0	\$0	\$0	\$0
ROW	\$0	\$0	\$0	\$0	\$0	\$0	\$0	\$0	\$0
Subtotal	\$857	\$91	\$72,359	\$3,627	\$53,685	\$2,691	\$14,723	\$738	\$148,771
Total	\$857	\$91	\$72,359	\$3,627	\$68,648	\$3,441	\$29,686	\$1,488	\$180,197

Page 372 of 514 2023-2026



Highway Preservation

National Highway System

I-95/I-695 Interchange Bridge Deck Replacement

TIP ID 63-2202-13 **Year of Operation** 2024

Agency SHA - Baltimore County Project Type Bridge repair/deck replacement

Project Category Highway Preservation Functional Class Interstate

Conformity Status Exempt Physical Data Varies

CIP or CTP ID(s) BA3532 **Est. Total Cost** \$32,598,000

Description:

This project includes replacing bridge decks with latex modified concrete deck overlays on 10 bridges within the I-95/I-695 Interchange. The following structures are included: SB I-95 over I-95 Ramp I, SB I-95 over I-695, I-95 Ramp G over I-695, NB I-95 over I-695, I-95 Ramp C over I-695, SB I-95 over I-695 Ramp C, NB I-95 over I-695 Ramp C over I-95 Ramp G, SB I-95 & Ramp D over Sulphur Spring Road and NB I-95 & Ramp H over Sulphur Spring Road. No widening is associated with any of the deck replacements. MDOT SHA to use toll credits to increase federal funding to 95%.

A 5% overhead increase has been added to federal funding flows for each project phase.

Justification:

This project will address concrete bridge decks before they reach a deteriorated state and upgrade existing parapets to meet current safety criteria.

ville Froductick Ave Productick Ave Productick Ave | 106 | 107 | 108 | 108 | 108 | 108 | 108 | 108 | 108 | 108 | 108 | 108 | 108 | 108 | 108 | 108 | 108 | 108 | 108 | 108 | 108 | 108 | 108 | 108 | 108 | 108 | 108 | 108 | 108 | 108 | 108 | 108 | 108 | 108 | 108 | 108 | 108 | 108 | 108 | 108 | 108 | 108 | 108 | 108 | 108 | 108 | 108 | 108 | 108 | 108 | 108 | 108 | 108 | 108 | 108 | 108 | 108 | 108 | 108 | 108 | 108 | 108 | 108 | 108 | 108 | 108 | 108 | 108 | 108 | 108 | 108 | 108 | 108 | 108 | 108 | 108 | 108 | 108 | 108 | 108 | 108 | 108 | 108 | 108 | 108 | 108 | 108 | 108 | 108 | 108 | 108 | 108 | 108 | 108 | 108 | 108 | 108 | 108 | 108 | 108 | 108 | 108 | 108 | 108 | 108 | 108 | 108 | 108 | 108 | 108 | 108 | 108 | 108 | 108 | 108 | 108 | 108 | 108 | 108 | 108 | 108 | 108 | 108 | 108 | 108 | 108 | 108 | 108 | 108 | 108 | 108 | 108 | 108 | 108 | 108 | 108 | 108 | 108 | 108 | 108 | 108 | 108 | 108 | 108 | 108 | 108 | 108 | 108 | 108 | 108 | 108 | 108 | 108 | 108 | 108 | 108 | 108 | 108 | 108 | 108 | 108 | 108 | 108 | 108 | 108 | 108 | 108 | 108 | 108 | 108 | 108 | 108 | 108 | 108 | 108 | 108 | 108 | 108 | 108 | 108 | 108 | 108 | 108 | 108 | 108 | 108 | 108 | 108 | 108 | 108 | 108 | 108 | 108 | 108 | 108 | 108 | 108 | 108 | 108 | 108 | 108 | 108 | 108 | 108 | 108 | 108 | 108 | 108 | 108 | 108 | 108 | 108 | 108 | 108 | 108 | 108 | 108 | 108 | 108 | 108 | 108 | 108 | 108 | 108 | 108 | 108 | 108 | 108 | 108 | 108 | 108 | 108 | 108 | 108 | 108 | 108 | 108 | 108 | 108 | 108 | 108 | 108 | 108 | 108 | 108 | 108 | 108 | 108 | 108 | 108 | 108 | 108 | 108 | 108 | 108 | 108 | 108 | 108 | 108 | 108 | 108 | 108 | 108 | 108 | 108 | 108 | 108 | 108 | 108 | 108 | 108 | 108 | 108 | 108 | 108 | 108 | 108 | 108 | 108 | 108 | 108 | 108 | 108 | 108 | 108 | 108 | 108 | 108 | 108 | 108 | 108 | 108 | 108 | 108 | 108 | 108 | 108 | 108 | 108 | 108 | 108 | 108 | 108 | 108 | 108 | 108 | 108 | 108 | 108 | 108 | 108 | 108 | 108 | 108 | 108 | 108 | 108 | 108 | 108 | 108 | 108 | 108 | 108 | 108 | 108 | 108 | 108 | 108 | 108 | 108 | 108 | 108

Connection to Long-Range Transportation Planning Goals:

2.A Improve and Maintain the Existing Infrastructure -- Improve the condition of roadway systems (pavement, bridges, tunnels).

Page 373 of 514 2023-2026



Highway Preservation

National Highway System

I-95/I-695 Interchange Bridge Deck Replacement

(Funding in Thousands)

National Highway Performance Program (National Highway System, Interstate Maintenance, Bridge (on-System))

Phase	FY 2023 Federal Funds	FY 2023 Matching Funds	FY 2024 Federal Funds	FY 2024 Matching Funds	FY 2025 Federal Funds	FY 2025 Matching Funds	FY 2026 Federal Funds	FY 2026 Matching Funds	Total Four-Year Funding Request
CON	\$5,558	\$257	\$8,152	\$388	\$8,674	\$417	\$7,601	\$381	\$31,428
ОТН	\$0	\$0	\$0	\$0	\$0	\$0	\$0	\$0	\$0
ENG	\$393	\$20	\$393	\$20	\$329	\$16	\$0	\$0	\$1,171
PL	\$0	\$0	\$0	\$0	\$0	\$0	\$0	\$0	\$0
ROW	\$0	\$0	\$0	\$0	\$0	\$0	\$0	\$0	\$0
Subtotal	\$5,951	\$277	\$8,545	\$408	\$9,003	\$433	\$7,601	\$381	\$32,599
Total	\$5,951	\$277	\$8,545	\$408	\$9,003	\$433	\$7,601	\$381	\$32,599

Page 374 of 514 2023-2026

Highway Preservation

MD 91: Bridge Replacements over North Branch of Patapsco River and MD Midland Railroad

TIP ID 64-2201-13 **Year of Operation** 2024

Agency SHA - Carroll County Project Type Bridge repair/deck replacement

Project Category Highway Preservation Functional Class Other Principal Arterial

Conformity Status Exempt Physical Data 2 to 2 lanes

CIP or CTP ID(s) CL1721 **Est. Total Cost** \$11,347,000

Description:

This project replaces bridge no. 06020 over the North Branch Patapsco River and bridge no. 06047 over the Maryland Midland Railroad. The bridges will carry two 12' lanes with 8' bicycle compatible shoulders.

A 5% overhead increase has been added to federal funding flows for each project phase.

Justification:

The existing bridges, constructed in 1965, are currently in fair condition but are at risk of becoming poor-rated in the near future.

Production of the Paint Relation Relati

Connection to Long-Range Transportation Planning Goals:

1.E Improve System Safety -- Improve safety conditions for pedestrians and bicyclists.

2.A Improve and Maintain the Existing Infrastructure -- Improve the condition of roadway systems (pavement, bridges, tunnels).

Page 375 of 514 2023-2026



Highway Preservation

MD 91: Bridge Replacements over North Branch of Patapsco River and MD Midland Railroad

(Funding in Thousands)

Surface Transportation Block Grant Program

Phase	FY 2023 Federal Funds	FY 2023 Matching Funds	FY 2024 Federal Funds	FY 2024 Matching Funds	FY 2025 Federal Funds	FY 2025 Matching Funds	FY 2026 Federal Funds	FY 2026 Matching Funds	Total Four-Year Funding Request
CON	\$3,990	\$200	\$5,985	\$300	\$0	\$0	\$0	\$0	\$10,475
OTH	\$0	\$0	\$0	\$0	\$0	\$0	\$0	\$0	\$0
ENG	\$525	\$0	\$0	\$0	\$0	\$0	\$0	\$0	\$525
PL	\$0	\$0	\$0	\$0	\$0	\$0	\$0	\$0	\$0
ROW	\$0	\$0	\$0	\$0	\$0	\$0	\$0	\$0	\$0
Subtotal	\$4,515	\$200	\$5,985	\$300	\$0	\$0	\$0	\$0	\$11,000

Page 376 of 514 2023-2026



MD 91: Bridge Replacements over North Branch of Patapsco River and MD Midland Railroad

(Funding in Thousands)

Other

Phase	FY 2023 Federal Funds	FY 2023 Matching Funds	FY 2024 Federal Funds	FY 2024 Matching Funds	FY 2025 Federal Funds	FY 2025 Matching Funds	FY 2026 Federal Funds	FY 2026 Matching Funds	Total Four-Year Funding Request
CON	\$0	\$0	\$0	\$0	\$0	\$0	\$0	\$0	\$0
OTH	\$0	\$0	\$0	\$0	\$0	\$0	\$0	\$0	\$0
ENG	\$0	\$0	\$0	\$0	\$0	\$0	\$0	\$0	\$0
PL	\$0	\$0	\$0	\$0	\$0	\$0	\$0	\$0	\$0
ROW	\$0	\$24	\$0	\$24	\$0	\$16	\$0	\$0	\$64
Subtotal	\$0	\$24	\$0	\$24	\$0	\$16	\$0	\$0	\$64
Total	\$4,515	\$224	\$5,985	\$324	\$0	\$16	\$0	\$0	\$11,064

Page 377 of 514 2023-2026



MD 24: South of Stirrup Run Culvert to Deer Creek Bridge, Section G

TIP ID 65-1601-12 Year of Operation TBD

Agency SHA - Harford County Project Type Road reconstruction

Project Category Highway Preservation Functional Class Major Collector

Conformity Status Exempt Physical Data 1.8 Miles

CIP or CTP ID(s) HA3342 Est. Total Cost \$8,400,000

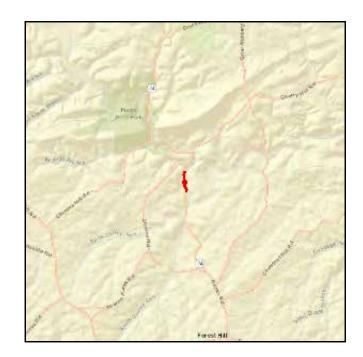
Description:

MD 24 will be resurfaced and reconstructed including slope repair and guardrail replacement. This is the southern section (Section G) of MD 24, Rocks Road, from 900' south of Sharon Road to 1,700' north of Ferncliff Lane. The estimated total cost includes estimated funding to complete construction of this project. A schedule and funding for construction have yet to be determined.

A 5% overhead increase has been added to federal funding flows for each project phase.

Justification:

The purpose of this project is to improve road safety by remediating the slope supporting MD 24, repairing the pavement, improving roadway drainage and addressing roadside safety concerns.



Connection to Long-Range Transportation Planning Goals:

- 1.C Improve System Safety -- Eliminate hazardous or substandard conditions.
- 2.A Improve and Maintain the Existing Infrastructure -- Improve the condition of roadway systems (pavement, bridges, tunnels).

Page 378 of 514 2023-2026

Highway Preservation

MD 24: South of Stirrup Run Culvert to Deer Creek Bridge, Section G

(Funding in Thousands)

Surface Transportation Block Grant Program

Phase	FY 2023 Federal Funds	FY 2023 Matching Funds	FY 2024 Federal Funds	FY 2024 Matching Funds	FY 2025 Federal Funds	FY 2025 Matching Funds	FY 2026 Federal Funds	FY 2026 Matching Funds	Total Four-Year Funding Request
CON	\$0	\$0	\$0	\$0	\$0	\$0	\$0	\$0	\$0
OTH	\$0	\$0	\$0	\$0	\$0	\$0	\$0	\$0	\$0
ENG	\$429	\$0	\$0	\$0	\$0	\$0	\$0	\$0	\$429
PL	\$0	\$0	\$0	\$0	\$0	\$0	\$0	\$0	\$0
ROW	\$0	\$0	\$0	\$0	\$0	\$0	\$0	\$0	\$0
Subtotal	\$429	\$0	\$0	\$0	\$0	\$0	\$0	\$0	\$429
			1						
Total	\$429	\$0	\$0	\$0	\$0	\$0	\$0	\$0	\$429

Page 379 of 514 2023-2026



Highway Preservation

National Highway System

US 1: Bridge Replacements at Tollgate Road and Winters Run

TIP ID 65-2101-13 **Year of Operation** 2026

Agency SHA - Harford County Project Type Bridge repair/deck replacement

Project Category Highway Preservation Functional Class Other Principal Arterial

Conformity Status Exempt Physical Data Tollgate Road: 3 to 3 lanes; Winters Run: 2 to 2 lanes

CIP or CTP ID(s) HA1051 **Est. Total Cost** \$16,233,000

Description:

The project will replace bridge no. 12066 over Tollgate Road and bridge no. 12065 over Winters Run along US 1 in Bel Air. The bridge over Tollgate Road will maintain three 12' lanes with a 10' 6" shoulder on each side of the roadway. The bridge over Winters Run will maintain two 12' lanes with a 10' shoulder on one side of the roadway and a 19' 6" shoulder on the other side.

A 5% overhead increase has been added to federal funding flows for each project phase.

Justification:

The existing bridges, built in 1963, are rated in poor condition.

Vale Rd Bel Air Fallston Poligate policy and property a

Connection to Long-Range Transportation Planning Goals:

1.C Improve System Safety -- Eliminate hazardous or substandard conditions.

2.A Improve and Maintain the Existing Infrastructure -- Improve the condition of roadway systems (pavement, bridges, tunnels).

Page 380 of 514 2023-2026



Highway Preservation

National Highway System

US 1: Bridge Replacements at Tollgate Road and Winters Run

(Funding in Thousands)

National Highway Performance Program (National Highway System, Interstate Maintenance, Bridge (on-System))

Phase	FY 2023 Federal Funds	FY 2023 Matching Funds	FY 2024 Federal Funds	FY 2024 Matching Funds	FY 2025 Federal Funds	FY 2025 Matching Funds	FY 2026 Federal Funds	FY 2026 Matching Funds	
CON	\$811	\$41	\$4,345	\$217	\$5,398	\$270	\$2,415	\$121	\$13,618
OTH	\$0	\$0	\$0	\$0	\$0	\$0	\$0	\$0	\$0
ENG	\$842	\$201	\$0	\$0	\$0	\$0	\$0	\$0	\$1,043
PL	\$0	\$0	\$0	\$0	\$0	\$0	\$0	\$0	\$0
ROW	\$0	\$0	\$0	\$0	\$0	\$0	\$0	\$0	\$0
Subtotal	\$1,653	\$242	\$4,345	\$217	\$5,398	\$270	\$2,415	\$121	\$14,661
			, 1						
Total	\$1,653	\$242	\$4,345	\$217	\$5,398	\$270	\$2,415	\$121	\$14,661

Page 381 of 514 2023-2026



Highway Capacity
National Highway System

MD 32: Linden Church Road to I-70, Capacity & Safety Improvements

TIP ID 66-1703-41 **Year of Operation** 2022

Agency SHA - Howard County Project Type Roadway widening

Project Category Highway Capacity Functional Class Other Principal Arterial

Conformity Status Not Exempt Physical Data 2 to 4 Lanes, 6.6 Miles

CIP or CTP ID(s) HO7561 **Est. Total Cost** \$126,381,000

Description:

This project will widen MD 32 in both directions from a two-lane to a four-lane divided roadway, from just north of the Linden Church Road interchange to just south of the I-70 interchange. The project also includes replacement of the Triadelphia Road bridge over MD 32. This is phase 2 of a design build project on MD 32 from MD 108 to I-70 which had TIP ID #66-1405-41 in previous TIPs. Phase 1, MD 108 to Linden Church Road (TIP ID #66-1602-41) is complete and opened to traffic in 2019. Phase 2 roadway improvements are anticipated to be completed in fall 2022. The remaining funds in FY 2023 and FY 2024 will complete utility relocation and right-of-way acquisition.

A 5% overhead increase has been added to federal funding flows for each project phase. **Justification:**

The project will address congestion and safety problems experienced as a result of increasing traffic volumes on the existing two lane roadway.

Colored Dayton Dayton State of the state

Connection to Long-Range Transportation Planning Goals:

- 1.C Improve System Safety -- Eliminate hazardous or substandard conditions.
- 4. Increase Mobility
- 7.D Promote Prosperity and Economic Opportunity -- Invest within local- and state-designated growth areas.

Page 382 of 514 2023-2026



Highway Capacity
National Highway System

MD 32: Linden Church Road to I-70, Capacity & Safety Improvements

(Funding in Thousands)

National Highway Performance Program (National Highway System, Interstate Maintenance, Bridge (on-System))

Phase	FY 2023 Federal Funds	FY 2023 Matching Funds	FY 2024 Federal Funds	FY 2024 Matching Funds	FY 2025 Federal Funds	FY 2025 Matching Funds	FY 2026 Federal Funds	FY 2026 Matching Funds	Total Four-Year Funding Request
CON	\$1,413	\$815	\$0	\$9	\$0	\$0	\$0	\$0	\$2,237
OTH	\$0	\$0	\$0	\$0	\$0	\$0	\$0	\$0	\$0
ENG	\$0	\$0	\$0	\$0	\$0	\$0	\$0	\$0	\$0
PL	\$0	\$0	\$0	\$0	\$0	\$0	\$0	\$0	\$0
ROW	\$159	\$13	\$112	\$0	\$0	\$0	\$0	\$0	\$284
Subtotal	\$1,572	\$828	\$112	\$9	\$0	\$0	\$0	\$0	\$2,521
Total	\$1,572	\$828	\$112	\$9	\$0	\$0	\$0	\$0	\$2,521

Page 383 of 514 2023-2026

APPENDIX A

COMMITTEE AND STAFF ROSTER

METROPOLITAN PLANNING ORGANIZATION STAFF

BALTIMORE METROPOLITAN COUNCIL

Mike Kelly Executive Director

Todd Lang Director, Transportation Planning

Regina Aris
Assistant Director & Manager of Policy Development

Keith Kucharek TIP Project Manager

CONTRIBUTORS OF INFORMATION

AGENCY	CONTACT PERSON
ANNAPOLIS	Kwaku Duah, Deputy Director, Department of Transportation
ANNE ARUNDEL COUNTY	Sam Snead, Director of Transportation
BALTIMORE CITY	Graham Young, Complete Streets Manager
BALTIMORE COUNTY	Angelica Daniel, Chief, Bureau of Transportation
CARROLL COUNTY	Chris Letnaunchyn, Chief, Bureau of Engineering
HARFORD COUNTY	Alex Rawls, Senior Transportation Planner
HOWARD COUNTY	David Cookson, Planning Manager
QUEEN ANNE'S COUNTY	Steve Cohoon, Public Facilities Planner
MARYLAND DEPARTMENT OF TRANSPORTATION	
Office of Planning and Capital Programming	Dan Janousek, Regional Planner
Maryland Transit Administration (Commuter Rail and Transit)	Erika Falk, Capital Program Analyst, Capital Programming Kisha Joiner, Acting Manager of Capital Programming
State Highway Administration	 Tara Penders, Assistant Division Chief, Regional and Intermodal Planning Division (RIPD) Lisa Sirota, Regional Planner, RIPD Pete Regan, Regional Planner, RIPD
Maryland Transportation Authority	Carl Chamberlin, Planning & Community Relations Manager

BALTIMORE REGIONAL TRANSPORTATION BOARD

AGENCY	MEMBER	EMPOWERED REPRESENTATIVE
CITY OF ANNAPOLIS	Hon. Gavin Buckley Mayor	Eric Leshinsky, Chief Comprehensive Planning
ANNE ARUNDEL COUNTY	Hon. Steuart Pittman (Vice-Chair) County Executive	Sam Snead, Transportation Officer Office of Transportation Planning
CITY OF BALTIMORE	Hon. Brandon Scott Mayor	Theo Ngongang, Deputy Director, Chief of Policy Department of Transportation
BALTIMORE COUNTY	Hon. John Olszewski, Jr. County Executive	D'Andrea Walker, Acting Deputy Director Department of Public Works and Transportation
CARROLL COUNTY	Hon. Stephen Wantz County Commissioner	Lynda Eisenberg, Director Department of Planning
HARFORD COUNTY	Hon. Barry Glassman (Chair) County Executive	Alex Rawls, Senior Transportation Planner Department of Planning & Zoning
HOWARD COUNTY	Hon. Calvin Ball (Vice Chair) County Executive	Bruce Gartner, Administrator Office of Transportation
QUEEN ANNE'S COUNTY	Hon. Stephen Wilson County Commissioner	Steve Cohoon, Public Facilities Planner Department of Public Works
MARYLAND DEPARTMENT OF TRANSPORTATION	Hon. James F. Ports, Jr. Acting Secretary	Heather Murphy, Director Office of Planning and Capital Programming
REPRESENTATIVE FOR ELIGIBLE PUBLIC TRANSIT OPERATORS	Kwaku Duah Acting Director, Annapolis DOT	
MARYLAND DEPARTMENT OF THE ENVIRONMENT (non-voting)	Hon. Horatio Tablada Secretary	Roger Thunell, Director Air & Radiation Management Administration
MARYLAND DEPARTMENT OF PLANNING (non-voting)	Hon. Rob McCord Secretary	Bihui Xu, Manager Transportation Planning
MARYLAND TRANSIT ADMINISTRATION (non-voting)	Ms. Holly Arnold Administrator	Elizabeth Gordon, Director Planning, Programming and Programming

TECHNICAL COMMITTEE

AGENCY CONTACT PERSON

ANNE ARUNDEL COUNTY Brian Ulrich, Transportation Planner

BALTIMORE CITY Graham Young, Complete Streets Manager

BALTIMORE COUNTY Angelica Daniel, Bureau Chief of Transportation

CARROLL COUNTY Mary Lane, Transportation Planner

HARFORD COUNTY

Joel Gallihue, Chief of Long-Range Planning

HOWARD COUNTY David Cookson, Planning Manager

QUEEN ANNE'S COUNTY

Steve Cohoon, Public Facilities Planner

CITY OF ANNAPOLIS Kwaku Duah, Deputy Director, Department of Transportation

MARYLAND DEPARTMENT OF TRANSPORTATION

Office of Planning and Capital Programming Dan Janousek, Regional Planner

Maryland Transit Administration Jade Clayton, Manager of Project Development

State Highway Administration Lisa Minnick Sirota, Regional Planner, RIPD

Peter Regan, Regional Planner, RIPD

Maryland Transportation Authority Carl Chamberlin, Planning & Community Relations Manager

MARYLAND DEPARTMENT OF THE ENVIRONMENT Catherine Salarano, Natural Resources Planner

MARYLAND DEPARTMENT OF PLANNING Ken Choi, Manager of Geospatial & Data Analysis

APPENDIX B

DOCUMENTATION OF PROJECT PRIORITIZATION, FINANCIAL REASONABLENESS AND FLEXIBLE FUNDING

Criteria for prioritizing projects in the TIP

Project sponsors must consider a range of criteria when submitting projects for consideration in the TIP. Sponsors ascertain the ability of projects to meet the following criteria which supports long-range plan goals. Additionally, capacity projects must come from the region's approved long-range transportation plan.

- 1. Preserves the regional transportation system.
- 2. Implements emission reduction measures.
- 3. Reduces congestion and prevents congestion where it does not yet occur.
- 4. Is consistent with all applicable short-range and long-term comprehensive land use plans.
- 5. Implements FAST Act Transportation Alternatives activities, including historic resource preservation where related to transportation facilities.
- 6. Provides or enhances accessibility and/or intermodal connectivity among major destinations important to the regional economy.
- 7. Provides for connectivity of transportation facilities within the metropolitan area with transportation facilities outside the metropolitan area.
- 8. Enhances social, energy and environmental efforts.
- 9. Facilitates the use of transit and/or alternatives to the single occupant vehicle.
- 10. Implements transportation system management strategies so as to meet transportation needs by using existing facilities more efficiently.
- 11. Improves pedestrian safety and access for transportation.
- 12. Improves bicycle safety and access for transportation.
- 13. Permits timely advancement and continuity of transportation projects.
- 14. Enhances transportation safety.

FY 2023 – 2026 Transportation Improvement Program Prioritization

Criteria for prioritizing projects in the TIP TIP project name	1	2	3	4	5	6	7	8	9	10	11	12	13	14
Anne Arundel County Projects		•	•	•	•	•	•	•	•	•				
Hanover Road Corridor Improvement			Х	Χ										Χ
Furnace Avenue Bridge over Deep Run	Х			Х										Χ
Harwood Road Bridge over Stocketts Run	Х			Х										Χ
Magothy Bridge Road Bridge over Magothy River	Х			Х										Х
O'Connor Road Bridge over Deep Run	Х			Х										Χ
McKendree Road Culvert over Lyons Creek	Х			Х										Χ
Polling House Road Bridge over Rock Branch	Х			Х										Χ
Hanover Road Bridge over Deep Run	Х			Х										Χ
Conway Road Bridge over Little Patuxent River	Х			Х										Χ
Jacobs Road Bridge over Severn Run	Х			Х										Χ
Parole Transportation Center	Х	Х		Х	Х	Х	Х	Х	Х					
Baltimore City Projects	•	•	•	•	•	•	•	•	•	•				
Northern Parkway at Falls Road Traffic Safety and Bike Facility Improvements	Х			Х				Х				Х		Χ
Frederick Avenue ADA Upgrades (Brunswick to S. Pulaski)	Х			Χ				Х		Х	Х			Χ
Citywide Traffic Signals, Intelligent Transportation System and Safety Improvements	Х	Х	Х	Х				Х		Х				Х
Transportation Management Center Upgrade	Χ			Χ				Х		Х				

- 1. Preserves the regional transportation system
- 2. Implements emission reduction measures
- 3. Reduces congestion and prevents congestion in new areas
- 4. Consistent with applicable short- and long-term comprehensive plans
- 5. Implements Transportation Alternatives activities
- Provides accessibility and/or intermodal connectivity among major destinations
- 7. Provides for connectivity of facilities within the region to facilities outside the region

- 8. Enhances social, energy and environmental efforts
- 9. Facilitates transit and/or alternatives to the single occupant vehicle
- 10. Implements transportation system management strategies
- 11. Improves pedestrian safety and access
- 12. Improves bicycle safety and access
- 13. Permits timely advancement and continuity of projects
- 14. Enhances transportation safety

Criteria for prioritizing projects in the TIP TIP project name	1	2	3	4	5	6	7	8	9	10	11	12	13	14
Communications Upgrade - Wireless	Х									Х				
Greenway Middle Branch Phase 2	Х	Х		Х	Х	Х		Х	Х		Х	Х		Х
Perring Parkway Ramp over Herring Run	Х			Х										Х
Sisson Street Bridge over CSX Railroad	Х			Х							Χ			Х
Belair Road Complete Streets	Х	Х		Х	Х	Х		Х	Х		Χ	Х		Х
Orleans Street Bridge over I-83 and City Streets	Х			Х										Х
Remington Avenue Bridge over Stony Run	Х			Х							Х			Х
Radecke Avenue and Sinclair Lane over Moore's Run	Х			Х							Х			Х
I-83 Concrete Deck Mill and Resurface	Х			Х										Х
Moravia Road Ramp Bridge over Pulaski Highway	Χ			Χ										Х
Monroe Street Ramp over CSX and Russell Street over CSX	Х			Х							Х			Х
25 th Street Rehabilitation from Greenmount Ave to Kirk Ave	Х	Х		Х	Х	Х		Х	Х		Х	Х		Х
41st Street over I-83, MTA Light Rail Tracks, and Jones Falls	Х			Х							Х			Х
Citywide Asset Management	Х			Х						Х				
Brehms Lane over Herring Run	Х			Х							Х			Х
Fremont Ave Rehabilitation from Lafayette Ave to Presstman St	Х			Х	Х						Х			Х
Hanover Street over CSX	Χ			Χ							Χ			Х
Howard Street over I-83, CSX, Amtrak, and Jones Falls	Χ			Χ							Χ			Х
Madison St. Rehabilitation from N Milton Ave to Edison Highway	Х			Χ	Х						Х			Х

- 1. Preserves the regional transportation system
- 2. Implements emission reduction measures
- 3. Reduces congestion and prevents congestion in new areas
- 4. Consistent with applicable short- and long-term comprehensive plans
- 5. Implements Transportation Alternatives activities
- Provides accessibility and/or intermodal connectivity among major destinations
- 7. Provides for connectivity of facilities within the region to facilities outside the region

- 8. Enhances social, energy and environmental efforts
- 9. Facilitates transit and/or alternatives to the single occupant vehicle
- 10. Implements transportation system management strategies
- 11. Improves pedestrian safety and access
- 12. Improves bicycle safety and access
- 13. Permits timely advancement and continuity of projects
- 14. Enhances transportation safety

Criteria for prioritizing projects in the TIP TIP project name	1	2	3	4	5	6	7	8	9	10	11	12	13	14
Park Heights Ave from West Rogers Ave to Strathmore Ave	Х			Х	Х						Х			Х
Patapsco Ave from Magnolia Ave to the Patapsco River Bridge	Х	Х		Х	Х	Х		Х	Х		Х	Χ		Х
Pennington Ave Rehabilitation from Birch St to E Ordnance Rd	Х			Х	Х						Х			Х
Waterview Avenue over Ramp to 295	Х			Х							Х			Х
Harford Road Bridge over CSX	Х			Х							Х			Х
Russell Street Pavement Rehabilitation from Russell Street Viaduct to City Line	Χ			Х	Х						Х			Х
East-West Bus Corridor	Х	Х	Х	Х	Х	Х		Х	Х	Х	Х			Х
Pavement Management System	Х			Х						Х				Х
Capital Project Delivery Services				Х									Х	
Baltimore County Projects														
Dogwood Road Bridge No. B-0072 over Dogwood Run	Х			Х										Х
Mohrs Lane Bridge No. B-0143 over CSX Railroad	Х			Х							Х			Х
Hammonds Ferry Road Bridge No. B-0100 over CSX Railroad	Х			Х							Х			Х
Piney Grove Road Bridge No. B-0140 over CSX Railroad	Х			Х										Х
Peninsula Expressway Bridge No. B-0119 over CSX Railroad	Х			Х										Х
Golden Ring Road Bridge No. B-0110 over Stemmers Run	Χ			Х										Х
Rossville Blvd. Bridge No. B-0132 over Amtrak & Orems Rd.	Χ			Х							Χ			Х
Baltimore County Bridge Inspection Program	Х			Х										Х
Carroll County Projects		•	•	•	•	•		•		•	•	•	•	

- 1. Preserves the regional transportation system
- 2. Implements emission reduction measures
- 3. Reduces congestion and prevents congestion in new areas
- 4. Consistent with applicable short- and long-term comprehensive plans
- 5. Implements Transportation Alternatives activities
- Provides accessibility and/or intermodal connectivity among major destinations
- 7. Provides for connectivity of facilities within the region to facilities outside the region

- 8. Enhances social, energy and environmental efforts
- 9. Facilitates transit and/or alternatives to the single occupant vehicle
- 10. Implements transportation system management strategies
- 11. Improves pedestrian safety and access
- 12. Improves bicycle safety and access
- 13. Permits timely advancement and continuity of projects
- 14. Enhances transportation safety

Criteria for prioritizing projects in the TIP TIP project name	1	2	3	4	5	6	7	8	9	10	11	12	13	14
Stone Chapel Road over Little Pipe Creek	Х			Х										Х
Gaither Road Bridge over South Branch of the Patapsco River	Х			Х										Х
McKinstrys Mill Road Bridge over Sam's Creek	Х			Х										Х
Hughes Shop Road Bridge over Bear Branch	Х			Х										Х
Old Kays Mill Road Culvert over Beaver Run	Х			Х										Х
Brown Road Culvert over Roaring Run	Χ			Х										Х
McKinstrys Mill Road over Little Pipe Creek	Χ			Х										Х
Patapsco Road Bridge over East Branch Patapsco River	Χ			Х										Х
Upper Beckleysville Road Bridge over Murphy Run	Х			Х										Х
Carroll County Bridge Inspection Program	Х			Х										Х
Harford County Projects				•	•		•	•	•	•				
Abingdon Road Bridge #169 over CSX Railroad	Х			Х							Х			Х
Glenville Road Bridge #30 over Mill Brook	Χ			Х										Х
Grier Nursery Road Bridge #43 over Deer Creek	Χ			Х										Х
Hookers Mill Road Bridge #13 over Bynum Run	Х			Х							Х			Х
Madonna Road Bridge #113 over Deer Creek	Χ			Х										Х
St. Clair Bridge Road Bridge #100 over Deer Creek	Х			Х										Х
Stafford Road Bridge #162 over Buck Branch	Х			Х										Х
Trappe Church Road Bridge #161 over Hollands Branch	Х			Х										Х

- 1. Preserves the regional transportation system
- 2. Implements emission reduction measures
- 3. Reduces congestion and prevents congestion in new areas
- 4. Consistent with applicable short- and long-term comprehensive plans
- 5. Implements Transportation Alternatives activities
- 6. Provides accessibility and/or intermodal connectivity among major destinations
- 7. Provides for connectivity of facilities within the region to facilities outside the region

- 8. Enhances social, energy and environmental efforts
- 9. Facilitates transit and/or alternatives to the single occupant vehicle
- 10. Implements transportation system management strategies
- 11. Improves pedestrian safety and access
- 12. Improves bicycle safety and access
- 13. Permits timely advancement and continuity of projects
- 14. Enhances transportation safety

Criteria for prioritizing projects in the TIP TIP project name	1	2	3	4	5	6	7	8	9	10	11	12	13	14
Moores Road Bridge #78 over a tributary to Gunpowder Falls	Х			Х										Χ
Hess Road Bridge #81 over Yellow Branch	Х			Х										Х
Harford County Bridge Inspection Program	Х			Х										Х
Howard County Projects						•	•				•		•	
Snowden River Parkway: Broken Land Parkway to Oakland Mills Road	Х		Х	Х	Х	Х		Х	Х		Х	Х		Х
US 29/Broken Land Parkway Interchange and North South Connector Road	Х		Х	Х		Х					Х			Х
Howard County Bridge Repairs and Deck Replacement	Х			Х										Х
Replacement of Bridge No. HO-040 on Union Chapel Road over Cattail Creek	Х			Х										Х
Maryland Transportation Authority Projects														
I-95 Fort McHenry Tunnel: Port Covington Access	Х		Х	Х		Х	Х							Х
I-895/Baltimore Harbor Tunnel Toll Plaza and Interchange Improvements	Х	Х	Х	Х						Х				Х
I-95 Express Toll Lane Northbound Extension	Х		Х	Х			Х			Х				Х
I-95 Southbound Part-Time Shoulder Usage	Х		Х	Х			Х			Х				Х
Maryland Port Administration Projects		_						_						
Dundalk Marine Terminal Resiliency and Flood Mitigation Improvements				Х				Х						
Howard Street Tunnel	Х			Х		Х	Х							Х
Maryland Transit Administration Projects														
Urban Transit Systems – Capital Assistance	Х	Х		Х		Х		Х	Х					Х

- 1. Preserves the regional transportation system
- 2. Implements emission reduction measures
- 3. Reduces congestion and prevents congestion in new areas
- 4. Consistent with applicable short- and long-term comprehensive plans
- 5. Implements Transportation Alternatives activities
- Provides accessibility and/or intermodal connectivity among major destinations
- 7. Provides for connectivity of facilities within the region to facilities outside the region

- 8. Enhances social, energy and environmental efforts
- 9. Facilitates transit and/or alternatives to the single occupant vehicle
- 10. Implements transportation system management strategies
- 11. Improves pedestrian safety and access
- 12. Improves bicycle safety and access
- 13. Permits timely advancement and continuity of projects
- 14. Enhances transportation safety

Criteria for prioritizing projects in the TIP TIP project name	1	2	3	4	5	6	7	8	9	10	11	12	13	14
Bus and Paratransit Vehicle Overhaul and Replacement	Х	Х		Х		Х		Х	Χ					Х
Rural Transit Systems – Capital Assistance	Х	Х		Х		Х		Х	Χ					Х
Small Urban Transit Systems – Capital Assistance	Х	Х		Х		Х		Х	Х					Х
Ridesharing – Baltimore Region		Х	Х	Х				Х	Х					
Small Urban Transit Systems – Operating Assistance		Х		Χ		Х		Х	Χ					
Kirk Bus Facility Replacement – Phase 1 & 2	Х	Х		Х				Х	Х					Х
Bus and Rail Preventive Maintenance	Х			Χ		Х			Χ					Х
Seniors and Individuals with Disabilities	Х			Х		Х		Х	Х					Х
Urban Transit Systems – Operating Assistance		Х		Х		Х		Х	Х					
Agencywide System Preservation and Improvement	Х			Х		Х		Х	Х					Х
Bus System Preservation and Improvement	Х			Х		Х		Х	Х					Х
Metro and Light Rail Rolling Stock Overhauls and Replacement	Х	Х		Х		Х		Х	Х					Х
Metro and Light Rail System Preservation and Improvement	Х			Х		Х		Х	Х					Х
Eastern Bus Facility	Х	Х		Х				Х	Х					Х
Zero Emission Infrastructure and Rolling Stock	Х	Х		Х				Х	Х					Х
Rural Transit Systems – Operating Assistance		Х		Х		Х		Х	Х					
MARC Rolling Stock Overhauls and Replacement	Х	Х		Х		Х	Х	Х	Х					Х
MARC Improvements	Х	Х		Х	Х	Х	Х	Х	Х					Х
MARC Facilities	Х			Х		Х	Х	Х	Х					Х

- 1. Preserves the regional transportation system
- 2. Implements emission reduction measures
- 3. Reduces congestion and prevents congestion in new areas
- 4. Consistent with applicable short- and long-term comprehensive plans
- 5. Implements Transportation Alternatives activities
- Provides accessibility and/or intermodal connectivity among major destinations
- 7. Provides for connectivity of facilities within the region to facilities outside the region

- 8. Enhances social, energy and environmental efforts
- 9. Facilitates transit and/or alternatives to the single occupant vehicle
- 10. Implements transportation system management strategies
- 11. Improves pedestrian safety and access
- 12. Improves bicycle safety and access
- 13. Permits timely advancement and continuity of projects
- 14. Enhances transportation safety

Criteria for prioritizing projects in the TIP TIP project name	1	2	3	4	5	6	7	8	9	10	11	12	13	14
Office of the Secretary Projects														
State Safety Oversight				Х										Х
Baltimore-Washington Superconducting Maglev (SCMAGLEV) Project	Х	Х	Х	Х		Х	Х	Х	Х					Х
SHA Projects – Regional														
Areawide Transportation Alternatives Projects	Х	Х	Х	Х	Х	Х	Х	Х	Χ		Х	Х		Х
Areawide Environmental Projects	Х	Х		Х	Х			Х			Х	Х		
Areawide Congestion Management	Х	Х	Х	Х				Х		Х				Х
Areawide Bridge Replacement and Rehabilitation	Х			Х										Х
Areawide Resurfacing and Rehabilitation	Х			Х							Х			Х
Areawide Safety and Spot Improvements	Х		Х	Х							Х	Х		Х
Areawide Urban Reconstruction	Х		Х	Х							Х	Х		Х
Morgan State University Transportation Research Program				Х				Х					Х	
SHA Projects – Anne Arundel County														
MD 175: Sellner Road/Race Road to McCarron Court	Х		Х	Х	Х	Х					Х	Х		Х
MD 2: US 50 to Arnold Road	Х		Х	Х	Х	Х					Х	Х		Х
MD 3: Waugh Chapel Road/Riedel Road to MD 32/I-97	Х		Х	Х	Х	Х					Х	Х		Х
MD 214: MD 468 to Camp Letts Road	Х		Х	Х	Х	Х					Х	Х		Х
MD 170: Norcross Lane to Wieker Road	Х		Х	Х	Х	Х					Х	Х		Х
MD 173: Bridge Replacement over Rock Creek	Х			Х								Х		Х

- 1. Preserves the regional transportation system
- 2. Implements emission reduction measures
- 3. Reduces congestion and prevents congestion in new areas
- 4. Consistent with applicable short- and long-term comprehensive plans
- 5. Implements Transportation Alternatives activities
- Provides accessibility and/or intermodal connectivity among major destinations
- 7. Provides for connectivity of facilities within the region to facilities outside the region

- 8. Enhances social, energy and environmental efforts
- 9. Facilitates transit and/or alternatives to the single occupant vehicle
- 10. Implements transportation system management strategies
- 11. Improves pedestrian safety and access
- 12. Improves bicycle safety and access
- 13. Permits timely advancement and continuity of projects
- 14. Enhances transportation safety

Criteria for prioritizing projects in the TIP TIP project name	1	2	3	4	5	6	7	8	9	10	11	12	13	14
SHA Projects – Baltimore County					•							•	•	
I-795: Dolfield Boulevard Interchange	Х		Х	Х										Х
I-695: US 40 to MD 144	Х		Х	Х										Χ
I-695: I-70 to MD 43	Χ		Х	Х						Х				Х
I-83: Bridge Replacement over Padonia Road	Х			Х										Χ
US 1: Bridge Replacement over CSX	Χ			Х							Χ			Х
US 40: Bridge Replacements over Little & Big Gunpowder Falls	Χ			Х										Х
MD 151/MD 151B: Bridge Replacements	Χ			Х										Х
I-695: Bridge Replacement on Putty Hill Avenue	Χ			Х							Χ	Х		Х
I-695: Reconstruction of Interchange at I-70	Χ		Х	Х										Х
I-95/I-695 Interchange Bridge Deck Replacement	Х			Χ										Х
SHA Projects – Carroll County	III					I	I		III			ı	ı	
MD 91: Bridge Replacements over North Branch of Patapsco River and MD Midland Railroad	Х			Х								Х		Х
SHA Projects – Harford County														
MD 24: South of Stirrup Run Culvert to Deer Creek Bridge, Section G	Х			Х										Х
US 1: Bridge Replacement at Tollgate Road and Winters Run	Χ			Χ								Х		Х
SHA Projects – Howard County														
MD 32: Linden Church Road to I-70, Capacity & Safety Improvements	Х		Х	Х										Х

- 1. Preserves the regional transportation system
- 2. Implements emission reduction measures
- 3. Reduces congestion and prevents congestion in new areas
- 4. Consistent with applicable short- and long-term comprehensive plans
- 5. Implements Transportation Alternatives activities
- Provides accessibility and/or intermodal connectivity among major destinations
- 7. Provides for connectivity of facilities within the region to facilities outside the region

- 8. Enhances social, energy and environmental efforts
- 9. Facilitates transit and/or alternatives to the single occupant vehicle
- 10. Implements transportation system management strategies
- 11. Improves pedestrian safety and access
- 12. Improves bicycle safety and access
- 13. Permits timely advancement and continuity of projects
- 14. Enhances transportation safety

Agency	TIP ID	Project Name	TIP Evaluation Criteria Note: TIP projects generally comply with the TIP evaluation criterion: "Consistent with applicable short- and long-term comprehensive plans."	LRTP Goals	LRTP Performance Measures / Targets To conserve space, a list of adopted performance measures and targets follows this table.
Anne Arundel County	11-1801-42	Hanover Road Corridor Improvements	Reduces congestion and prevents congestion in new areas	Increase Mobility ¹ Promote Prosperity and Economic Opportunity ²	System Performance – Congestion
Anne Arundel County	11-1103-13	Furnace Avenue Bridge over Deep Run	Preserves the regional transportation system A. Enhances transportation safety	Improve and Maintain Existing Infrastructure Improve System Safety	Bridge Condition
Anne Arundel County	11-1208-13	Harwood Road Bridge over Stocketts Run	Preserves the regional transportation system A. Enhances transportation safety	Improve and Maintain Existing Infrastructure Improve System Safety	Bridge Condition
Anne Arundel County	11-1402-13	Magothy Bridge Road Bridge over Magothy River	Preserves the regional transportation system 14. Enhances transportation safety	Improve and Maintain Existing Infrastructure Improve System Safety	Bridge Condition
Anne Arundel County	11-1403-13	O'Connor Road Bridge over Deep Run	Preserves the regional transportation system A. Enhances transportation safety	Improve and Maintain Existing Infrastructure Improve System Safety	Bridge Condition
Anne Arundel County	11-1601-19	McKendree Road Culvert over Lyons Creek	Preserves the regional transportation system A. Enhances transportation safety	Improve and Maintain Existing Infrastructure Improve System Safety	Bridge Condition
Anne Arundel County	11-1602-13	Polling House Road Bridge over Rock Branch	Preserves the regional transportation system A. Enhances transportation safety	Improve and Maintain Existing Infrastructure Improve System Safety	Bridge Condition
Anne Arundel County	11-2105-13	Hanover Road Bridge over Deep Run	Preserves the regional transportation system A. Enhances transportation safety	Improve and Maintain Existing Infrastructure Improve System Safety	Bridge Condition
Anne Arundel County	11-2106-13	Conway Road Bridge over Little Patuxent River	Preserves the regional transportation system A. Enhances transportation safety	Improve and Maintain Existing Infrastructure Improve System Safety	Bridge Condition

¹ Increase Mobility: Help people and freight to move reliably and efficiently.
² Promote Prosperity and Economic Opportunity: Support the revitalization of communities, the development of activity centers, and the movement of goods and services.

Λ Λ l - l	44 0407 40	Jacoba Dand	4. Dream see the regional transport their	Incompany and Maintein	Dridge Condition
Anne Arundel County	11-2107-13	Jacobs Road Bridge over Severn	Preserves the regional transportation system	Improve and Maintain Existing Infrastructure	Bridge Condition
County		Run	14. Enhances transportation safety	Improve System Safety	
Anne Arundel County	11-2101-66	Parole Transportation	Implements emission reduction measures	Conserve and Enhance the Environment ³	System Performance – Congestion System Performance – Emissions
		Center	6. Provides accessibility and/or intermodal connectivity among major destinations	Improve Accessibility ⁴ Improve and Maintain	Transit Asset Management
			8. Enhances social, energy and	Existing Infrastructure	
			environmental efforts	Promote Prosperity and	
			Facilitates transit and/or alternatives to the single occupant vehicle	Economic Opportunity	
Baltimore City	12-2301-39	Northern Parkway	Preserves the regional transportation	Improve System Safety	Highway Safety
		at Falls Road Traffic Safety and	system	Improve Accessibility	System Performance – Congestion
		Bike Facility	Consistent with applicable short- and long-term comprehensive plans	Increase Mobility	System Performance – Emissions
		Improvements	8. Enhances social, energy and		
			environmental efforts		
			12. Improves bicycle safety & access		
			14. Enhances transportation safety		
Baltimore City	12-2303-25	Frederick Avenue	Preserves the regional transportation	Improve System Safety	Highway Safety
		ADA Upgrades	system	Improve Accessibility	System Performance – Congestion
		(Brunswick to S. Pulaski)	Consistent with applicable short- and long-term comprehensive plans	Increase Mobility	System Performance – Emissions
		8. Enhances social, energy and environmental efforts			
			Implements transportation system management strategies		
			11. Improves pedestrian safety & access		
			14. Enhances transportation safety		

³ Conserve and Enhance the Environment: Pass on to future generations the healthiest natural and human environments possible. ⁴ Improve Accessibility: Help people of all ages and abilities to access specific destinations.

Baltimore City	12-1218-07	Citywide Traffic	2. Implements emission reduction	Conserve and Enhance	Highway Safety
Daitimore Oity	12 1210 07	Signals, Intelligent	measures	the Environment	Transit Safety
		Transportation System and Safety	Reduces congestion and prevents congestion in new areas	Improve and Maintain Existing Infrastructure	System Performance – Congestion System Performance – Emissions
		Improvements	Enhances social, energy and environmental efforts	Improve System Safety Increase Mobility	System Performance – Reliability
			10. Implements transportation system management strategies		
			14. Enhances transportation safety		
Baltimore City	12-1701-04	Transportation Management Center Upgrade	Preserves the regional transportation system B. Enhances social, energy, or environmental efforts In Implements transportation system	Increase Mobility Improve System Security ⁵	System Performance – Congestion System Performance – Reliability
			management strategies		
Baltimore City	12-2102-03	Greenway Middle Branch Phase 2	Implements emission reduction measures Provides accessibility and/or intermodal connectivity among major destinations	Conserve and Enhance the Environment Improve Accessibility Improve and Maintain	Highway Safety System Performance – Congestion System Performance – Emissions
			Enhances social, energy and environmental efforts	Existing Infrastructure Improve System Safety	
			11. Improves pedestrian safety & access12. Improves bicycle safety & access		
Baltimore City	12-2304-07	Communications Upgrades – Wireless	Preserves the regional transportation system Enhances social, energy, or environmental efforts	Increase Mobility Improve System Security	System Performance – Congestion System Performance – Reliability
			10. Implements transportation system management strategies		
Baltimore City	12-1215-13	Perring Parkway Ramp over Herring	Preserves the regional transportation system	Improve and Maintain Existing Infrastructure	Bridge Condition
		Run	14. Enhances transportation safety	Improve System Safety	
Baltimore City	12-1216-13	Sisson Street	Preserves the regional transportation	Improve and Maintain	Highway Safety
		Bridge over CSX Railroad	system	Existing Infrastructure	Bridge Condition
		Kambau	11. Improves pedestrian safety & access14. Enhances transportation safety	Improve System Safety	
			14. Liliances transportation safety		

_

⁵ Improve System Security: Provide a secure traveling environment for everyone; improve the region's ability to respond to natural and man-made disasters.

Relating TIF	Projects t	o Long-Range T	ransportation Plan (LRTP) Goal	s and Performance	Measures
Baltimore City	12-1404-11	Belair Road Complete Streets	2. Implements emission reduction measures 8. Enhances social, energy and environmental efforts 9. Facilitates transit and/or alternatives to the single occupant vehicle 11. Improves pedestrian safety & access 12. Improves bicycle safety & access	Conserve and Enhance the Environment Improve and Maintain Existing Infrastructure Improve Accessibility Improve System Safety	Highway Safety Pavement Condition System Performance – Congestion
Baltimore City	12-1601-13	Orleans Street Bridge over I-83 and City Streets	Preserves the regional transportation system In Improves pedestrian safety & access A. Enhances transportation safety	Improve and Maintain Existing Infrastructure Improve System Safety	Highway Safety Bridge Condition
Baltimore City	12-1602-13	Remington Avenue Bridge over Stony Run	Preserves the regional transportation system In Improves pedestrian safety & access	Improve and Maintain Existing Infrastructure Improve System Safety	Highway Safety Bridge Condition
Baltimore City	12-1603-13	Radecke Avenue and Sinclair Lane over Moores Run	Preserves the regional transportation system In Improves pedestrian safety & access A. Enhances transportation safety	Improve and Maintain Existing Infrastructure Improve System Safety	Highway Safety Bridge Condition
Baltimore City	12-1604-13	I-83 Concrete Deck Mill and Resurface	Preserves the regional transportation system A. Enhances transportation safety	Improve and Maintain Existing Infrastructure Improve System Safety	Bridge Condition
Baltimore City	12-1605-13	Moravia Road Ramp Bridge over Pulaski Highway	Preserves the regional transportation system A. Enhances transportation safety	Improve and Maintain Existing Infrastructure Improve System Safety	Bridge Condition
Baltimore City	12-1801-13	Monroe Street Ramp over CSX and Russell Street over CSX	Preserves the regional transportation system A. Enhances transportation safety	Improve and Maintain Existing Infrastructure Improve System Safety	Bridge Condition

Relating TII Baltimore City	12-2001-11	25 th Street	Preserves the regional transportation	Conserve and Enhance	Highway Safety
Baltimore Oity	12-2001-11	Rehabilitation from Greenmount Avenue to Kirk Avenue	system 2. Implements emission reduction measures 8. Enhances social, energy and environmental efforts 11. Improves pedestrian safety & access 12. Improves bicycle safety & access	the Environment Improve Accessibility Improve and Maintain Existing Infrastructure Improve System Safety	Pavement Condition System Performance – Congestion System Performance – Emissions
Baltimore City	12-2002-13	41st Street over I- 83, MTA Light Rail Tracks, and Jones Falls	Preserves the regional transportation system Inproves pedestrian safety & access A. Enhances transportation safety	Improve and Maintain Existing Infrastructure Improve System Safety	Highway Safety Bridge Condition
Baltimore City	12-2003-19	Citywide Asset Management	Preserves the regional transportation system In Implements transportation system management strategies	Promote Informed Decision Making ⁶	No performance measures specifically addressing implementation of a performance-based management program
Baltimore City	12-2005-13	Brehms Lane over Herring Run	Preserves the regional transportation system In Improves pedestrian safety & access A. Enhances transportation safety	Improve and Maintain Existing Infrastructure Improve System Safety	Highway Safety Bridge Condition
Baltimore City	12-2007-11	Fremont Avenue Rehabilitation from Lafayette Avenue to Presstman Street	Preserves the regional transportation system Implements Transportation Alternatives activities Improves pedestrian safety & access A. Enhances transportation safety	Improve and Maintain Existing Infrastructure Improve System Safety	Highway Safety Pavement Condition
Baltimore City	12-2008-13	Hanover Street over CSX	Preserves the regional transportation system Inproves pedestrian safety & access A. Enhances transportation safety	Improve and Maintain Existing Infrastructure Improve System Safety	Highway Safety Bridge Condition
Baltimore City	12-2009-13	Howard Street over I-83, CSX, Amtrak and Jones Falls	Preserves the regional transportation system Inproves pedestrian safety & access 14. Enhances transportation safety	Improve and Maintain Existing Infrastructure Improve System Safety	Highway Safety Bridge Condition

_

⁶ Promote Informed Decision Making: Ensure that adopted transportation policies and performance measures guide the regional decision making process.

Baltimore City	12-2010-11	Madison Street	Preserves the regional transportation	Improve and Maintain	Highway Safety
Daiminole Oity	12-2010-11	Rehabilitation from	system	Existing Infrastructure	Pavement Condition
		North Milton Avenue to Edison Highway	Implements Transportation Alternatives activities	Improve System Safety	T avoing it contained
		g	11. Improves pedestrian safety & access		
			14. Enhances transportation safety		
Baltimore City	12-2011-11	Park Heights Avenue from West Rogers Avenue to	Preserves the regional transportation system Implements Transportation Alternatives	Improve and Maintain Existing Infrastructure Improve System Safety	Highway Safety Pavement Condition
		Strathmore Avenue	activities	Improve System Salety	
			11. Improves pedestrian safety & access		
			14. Enhances transportation safety		
Baltimore City 12-2012-11	12-2012-11	Patapsco Avenue from Magnolia Avenue to the	Implements emission reduction measures	Conserve and Enhance the Environment	Highway Safety Pavement Condition
		Patapsco River Bridge	Provides accessibility and/or intermodal connectivity among major destinations	Improve Accessibility Improve and Maintain Existing Infrastructure Improve System Safety	System Performance – Congestion System Performance – Emissions
			Enhances social, energy and environmental efforts		System Fenomiance – Emissions
			11. Improves pedestrian safety & access		
			12. Improves bicycle safety & access		
Baltimore City	12-2013-11	Pennington Avenue Rehabilitation from Birch Street to East Ordnance Road	Preserves the regional transportation system Implements Transportation Alternatives	Improve Accessibility Improve and Maintain Existing Infrastructure	Highway Safety Pavement Condition
		Ordnance Road	activities	Improve System Safety	
			11. Improves pedestrian safety & access		
		100	14. Enhances transportation safety		
Baltimore City 12-2015-13	2-2015-13 Waterview Avenue over Ramp to 295	Preserves the regional transportation system	Improve and Maintain Existing Infrastructure	Highway Safety Bridge Condition	
			11. Improves pedestrian safety & access14. Enhances transportation safety	Improve System Safety	
Baltimore City	12-2106-13	Harford Road	Preserves the regional transportation	Improve and Maintain	Highway Safety
		Bridge over CSX	system	Existing Infrastructure Improve System Safety	Bridge Condition
			11. Improves pedestrian safety & access14. Enhances transportation safety	improve System Safety	

Baltimore City 12-2302-11	2-11 Russell Street Pavement	Preserves the regional transportation vertex	Improve and Maintain Existing Infrastructure	Highway Safety	
		Rehabilitation from Russell Street	system 4. Consistent with applicable short- and long-term comprehensive plans	Improve System Safety	Pavement Condition
		Viaduct to City Line	5. Implements Transportation Alternatives activities		
			11. Improves pedestrian safety & access		
			14. Enhances transportation safety		
Baltimore City	12-2201-64	East-West Bus Corridor	Preserves the regional transportation system Implements Transportation Alternatives	Improve Accessibility Improve System Safety Increase Mobility	System Performance – Congestion System Performance – Emissions Transit Safety
			activities 6. Provides accessibility and/or intermodal connectivity among major destinations 9. Facilitates transit and/or alternatives to the single occupant vehicle 14. Enhances transportation safety	Promote Prosperity and Economic Activity	Transit Galoty
Baltimore City	12-1206-99	Pavement Management System	Preserves the regional transportation system Consistent with applicable short- and long-term comprehensive plans Inplements transportation system management strategies A. Enhances transportation safety	Improve System Safety Improve and Maintain Existing Infrastructure	Highway Safety Pavement Condition
Baltimore City	12-1901-99	Capital Project Delivery Services	13. Permits timely advancement and continuity of projects	Promote Informed Decision making	No performance measures specifically addressing project delivery
Baltimore County	13-0001-13	Dogwood Road Bridge No. B-0072 Over Dogwood Run	Preserves the regional transportation system A. Enhances transportation safety	Improve and Maintain Existing Infrastructure Improve System Safety	Bridge Condition
Baltimore County	13-0803-13	Mohrs Lane Bridge No. B-0143 over CSX Railroad	Preserves the regional transportation system In Improves pedestrian safety & access A. Enhances transportation safety	Improve and Maintain Existing Infrastructure Improve System Safety	Highway Safety Bridge Condition

Relating TII Baltimore	13-1012-13	Hammonds Ferry	Preserves the regional transportation	Improve and Maintain	
County	13-1012-13	Road Bridge No. B-	system	Existing Infrastructure	Highway Safety Bridge Condition
		0100 over CSX	11. Improves pedestrian safety & access	Improve System Safety	Bridge Condition
		Railroad	14. Enhances transportation safety		
Baltimore	13-1107-13	Piney Grove Road	Preserves the regional transportation	Improve and Maintain	Bridge Condition
County		Bridge No. B-0140 over CSX Railroad	system	Existing Infrastructure	
			14. Enhances transportation safety	Improve System Safety	
Baltimore County	13-1108-13	Peninsula Expressway Bridge	Preserves the regional transportation system	Improve and Maintain Existing Infrastructure	Bridge Condition
County		No. B-0119 over	14. Enhances transportation safety	Improve System Safety	
		CSX Railroad	14. Elitances transportation safety	improve System Salety	
Baltimore	13-1208-13	Golden Ring Road	Preserves the regional transportation	Improve and Maintain	Bridge Condition
County		Bridge No. B-0110 over Stemmers	system	Existing Infrastructure	
		Run	14. Enhances transportation safety	Improve System Safety	
Baltimore	13-1701-13	Rossville Boulevard	Preserves the regional transportation	Improve and Maintain	Highway Safety
County		Bridge No. B-0132 over Amtrak &	system	Existing Infrastructure	Bridge Condition
		Orems Road	11. Improves pedestrian safety & access	Improve System Safety	
			14. Enhances transportation safety		
Baltimore County	13-8901-14	Bridge Inspection Program	Preserves the regional transportation system	Improve and Maintain Existing Infrastructure	Bridge Condition
County		i rogiam	14. Enhances transportation safety	Improve System Safety	
			, ,	Promote Informed	
				Decision Making	
Carroll County	14-1103-13	Stone Chapel Road	Preserves the regional transportation	Improve and Maintain	Bridge Condition
		Bridge over Little Pipe Creek	system 14. Enhances transportation safety	Existing Infrastructure Improve System Safety	
0 "0 '	4.4.4000.40	•	·	-	5.1. 6. 10.
Carroll County	14-1602-13	Gaither Road Bridge over South	Preserves the regional transportation system	Improve and Maintain Existing Infrastructure	Bridge Condition
		Branch Patapsco	14. Enhances transportation safety	Improve System Safety	
		River	·		
Carroll County	14-1603-13	McKinstrys Mill Road Bridge over	Preserves the regional transportation system	Improve and Maintain Existing Infrastructure	Bridge Condition
		Sam's Creek	14. Enhances transportation safety	Improve System Safety	
Carroll County	14-1802-13	Hughes Shop Road	Preserves the regional transportation	Improve and Maintain	Bridge Condition
Carroll County	14-1002-13	Bridge over Bear	system	Existing Infrastructure	Bridge Coridition
		Branch	14. Enhances transportation safety	Improve System Safety	

Relating TIF	Projects t	o Long-Range T	ransportation Plan (LRTP) Goal	s and Performance	Measures
Carroll County	14-2101-13	Old Kays Mill Road Culvert over Beaver Run	Preserves the regional transportation system A. Enhances transportation safety	Improve and Maintain Existing Infrastructure Improve System Safety	Bridge Condition
Carroll County	14-2102-13	Brown Road Culvert over Roaring Run	Preserves the regional transportation system A. Enhances transportation safety	Improve and Maintain Existing Infrastructure Improve System Safety	Bridge Condition
Carroll County	14-2103-13	McKinstrys Mill Road over Little Pipe Creek	Preserves the regional transportation system Hances transportation safety	Improve and Maintain Existing Infrastructure Improve System Safety	Bridge Condition
Carroll County	14-2201-13	Patapsco Road Bridge over East Branch Patapsco River	Preserves the regional transportation system Hances transportation safety	Improve and Maintain Existing Infrastructure Improve System Safety	Bridge Condition
Carroll County	14-2202-13	Upper Beckleysville Road Bridge over Murphy Run	Preserves the regional transportation system Hances transportation safety	Improve and Maintain Existing Infrastructure Improve System Safety	Bridge Condition
Carroll County	14-9401-14	Bridge Inspection Program	Preserves the regional transportation system Hances transportation safety	Improve and Maintain Existing Infrastructure Improve System Safety Promote Informed Decision Making	Bridge Condition
Harford County	15-1001-13	Abingdon Road Bridge #169 over CSX Railroad	Preserves the regional transportation system In Improves pedestrian safety & access 14. Enhances transportation safety	Improve and Maintain Existing Infrastructure Improve System Safety	Highway Safety Bridge Condition
Harford County	15-1601-13	Glenville Road Bridge #30 over Mill Brook	Preserves the regional transportation system A. Enhances transportation safety	Improve and Maintain Existing Infrastructure Improve System Safety	Bridge Condition
Harford County	15-2001-13	Grier Nursery Road Bridge #43 over Deer Creek	Preserves the regional transportation system A. Enhances transportation safety	Improve and Maintain Existing Infrastructure Improve System Safety	Bridge Condition
Harford County	15-2002-13	Hookers Mill Road Bridge #13 over Bynum Run	Preserves the regional transportation system In Improves pedestrian safety & access Hendances transportation safety	Improve and Maintain Existing Infrastructure Improve System Safety	Highway Safety Bridge Condition

Harford County	15-2101-13	Madonna Road	Preserves the regional transportation	Improve and Maintain	Bridge Condition
Tianora County	10-2101-13	Bridge #113 over	system	Existing Infrastructure	Druge Condition
	Deer Creek	14. Enhances transportation safety	Improve System Safety		
Harford County	15-2102-13	St. Clair Bridge	Preserves the regional transportation	Improve and Maintain	Bridge Condition
		Road Bridge #100 over Deer Creek	system	Existing Infrastructure	
		over Deer Creek	14. Enhances transportation safety	Improve System Safety	
Harford County	15-2103-13	Stafford Road	1. Preserves the regional transportation	Improve and Maintain	Bridge Condition
		Bridge #162 over Buck Branch	system	Existing Infrastructure	
		Duck Branch	14. Enhances transportation safety	Improve System Safety	
Harford County	15-2104-13	Trappe Church Road Bridge #161	Preserves the regional transportation vectors	Improve and Maintain	Bridge Condition
		over Hollands	system 14. Enhances transportation safety	Existing Infrastructure Improve System Safety	
		Branch	14. Enhances transportation safety	Improve System Salety	
Harford County 15-2201-13	15-2201-13	Moores Road	Preserves the regional transportation	Improve and Maintain	Bridge Condition
		Bridge #78 over Tributary to	system	Existing Infrastructure	
		Gunpowder Falls	14. Enhances transportation safety	Improve System Safety	
Harford County	15-2202-13		Preserves the regional transportation	Improve and Maintain	Bridge Condition
		#81 over Yellow	system	Existing Infrastructure	
		Branch	14. Enhances transportation safety	Improve System Safety	
Harford County	15-9411-14	Bridge Inspection	Preserves the regional transportation	Improve and Maintain	Bridge Condition
		Program	system	Existing Infrastructure	
			14. Enhances transportation safety	Improve System Safety	
				Promote Informed Decision Making	
Howard County	16-1410-41	Snowden River	3. Reduces congestion and prevents	Improve Accessibility	Highway Safety
		Parkway: Broken	congestion in new areas	Improve and Maintain	Pavement Condition
		Land Parkway to Oakland Mills Road	6. Provides accessibility and/or intermodal connectivity among major destinations	Existing Infrastructure	System Performance – Congestion
			11. Improves pedestrian safety & access	Increase Mobility	
			12. Improves bicycle safety & access	Improve System Safety	
			12. Improves bioyole salety & access	Promote Prosperity and Economic Opportunity	

Howard Courts	16 1001 40	LIC 20/Drokon Land	2 Daduces congestion and provents	Improve Acceptability	Highway Cafaty
Howard County	16-1901-42	US 29/Broken Land Parkway Interchange and North South Connector Road	 3. Reduces congestion and prevents congestion in new areas 6. Provides accessibility and/or intermodal connectivity among major destinations 11. Improves pedestrian safety & access 14. Enhances transportation safety 	Improve Accessibility Improve and Maintain Existing Infrastructure Increase Mobility Improve System Safety Improve System Security Promote Prosperity and Economic Opportunity	Highway Safety Pavement Condition System Performance – Congestion
Howard County	16-0436-13	Bridge Repairs and Deck Replacement	Preserves the regional transportation system A. Enhances transportation safety	Improve and Maintain Existing Infrastructure Improve System Safety	Bridge Condition
Howard County	16-2201-13	Replacement of Bridge No. HO-040 on Union Chapel Road over Cattail Creek	Preserves the regional transportation system A. Enhances transportation safety	Improve and Maintain Existing Infrastructure Improve System Safety	Bridge Condition
Maryland Transportation Authority	22-1901-45	I-95 Fort McHenry Tunnel: Port Covington Access	3. Reduces congestion and prevents congestion in new areas 6. Provides accessibility and/or intermodal connectivity among major destinations 7. Provides for connectivity of facilities within the region to facilities outside the region	Improve Accessibility Improve and Maintain Existing Infrastructure Increase Mobility Promote Prosperity and Economic Opportunity	Pavement Condition Bridge Condition System Performance – Congestion System Performance – Reliability
Maryland Transportation Authority	22-2201-19	I-895/Baltimore Harbor Tunnel Toll Plaza and Interchange Improvement	Preserves the regional transportation system Implements emission reduction measures Reduces congestion and prevents congestion in new areas Implements transportation system management strategies A. Enhances transportation safety	Improve System Safety Improve and Maintain Existing Infrastructure Conserve and Enhance the Environment	Highway Safety System Performance – Congestion System Performance – Emissions System Performance – Reliability System Performance – Freight

			ransportation Plan (LRTP) Goals		Ī
Maryland Transportation Authority	25-1801-41	I-95 Express Toll Lanes Northbound Extension	 3. Reduces congestion and prevents congestion in new areas 7. Provides for connectivity of facilities within the region to facilities outside the region 10. Implements transportation system management strategies 14. Enhances transportation safety 	Improve and Maintain Existing Infrastructure Increase Mobility Improve System Safety Improve System Security	Highway Safety Pavement Condition Bridge Condition System Performance – Congestion System Performance – Reliability System Performance – Freight
Maryland Transportation Authority	25-2101-41	I-95 Southbound Part-Time Shoulder Usage	3. Reduces congestion and prevents congestion in new areas 7. Provides for connectivity of facilities within the region to facilities outside the region 10. Implements transportation system management strategies 14. Enhances transportation safety	Improve and Maintain Existing Infrastructure Increase Mobility Improve System Safety Improve System Security	Highway Safety Pavement Condition Bridge Condition System Performance – Congestion System Performance – Reliability System Performance – Freight
Maryland Port Administration	30-2101-82	Dundalk Marine Terminal Resiliency and Flood Mitigation Improvements	4. Consistent with applicable short- and long-term comprehensive plans 8. Enhances social, energy, and environmental efforts	Conserve and Enhance the Environment Improve System Security	System Performance – Freight
Maryland Port Administration	32-2101-83	Howard Street Tunnel	Preserves the regional transportation infrastructure Provides accessibility and/or intermodal connectivity among major destination Provides for connectivity of facilities within the region to facilities outside the region 14. Enhances transportation safety	Improve and Maintain Existing Infrastructure Promote Prosperity and Economic Opportunity	System Performance – Congestion System Performance – Freight
Maryland Port Administration	30-2301-83	Port of Baltimore Rail Capacity Modernization Project	Implements emission reduction measures Enhances social, energy, and environmental efforts	Improve and Maintain Existing Infrastructure Conserve and Enhance the Environment	System Performance – Freight

MTA - Transit	40-1602-05	Urban Transit Systems – Capital Assistance	Preserves the regional transportation system Implements emission reduction measures Enhances social, energy, and environmental efforts Facilitates transit and/or alternatives to the single-occupant vehicle	Conserve and Enhance the Environment Improve Accessibility Improve and Maintain Existing Infrastructure Improve System Safety	System Performance – Congestion System Performance – Emissions Transit Asset Management Transit Safety
MTA - Transit	40-1802-05	Bus and Paratransit Vehicle Overhaul and Replacement	Preserves the regional transportation system Implements emission reduction measures Enhances social, energy, and environmental efforts Facilitates transit and/or alternatives to the single-occupant vehicle	Conserve and Enhance the Environment Improve Accessibility Improve and Maintain Existing Infrastructure Improve System Safety	System Performance – Congestion System Performance – Emissions Transit Asset Management Transit Safety
MTA - Transit	40-9501-05	Rural Transit Systems – Capital Assistance	Preserves the regional transportation system Implements emission reduction measures Enhances social, energy, and environmental efforts Facilitates transit and/or alternatives to the single-occupant vehicle	Conserve and Enhance the Environment Improve Accessibility Improve and Maintain Existing Infrastructure Improve System Safety	System Performance – Congestion System Performance – Emissions Transit Asset Management Transit Safety
MTA - Transit	40-9502-05	Small Urban Transit Systems – Capital Assistance	Preserves the regional transportation system Implements emission reduction measures Enhances social, energy, and environmental efforts Facilitates transit and/or alternatives to the single-occupant vehicle	Conserve and Enhance the Environment Improve Accessibility Improve and Maintain Existing Infrastructure Improve System Safety	System Performance – Congestion System Performance – Emissions Transit Asset Management Transit Safety

MTA - Transit	40-9901-01	Ridesharing – Baltimore Region	Implements emission reduction measures	Conserve and Enhance the Environment	System Performance – Congestion System Performance – Emissions
			Reduces congestion and prevents congestion in new areas	Improve Accessibility	
			8. Enhances social, energy, and environmental efforts		
			9. Facilitates transit and/or alternatives to the single-occupant vehicle		
MTA - Transit	40-0104-61	Small Urban Transit Systems –	Implements emission reduction measures	Conserve and Enhance the Environment	System Performance – Congestion System Performance – Emissions
		Operating Assistance	8. Enhances social, energy, and environmental efforts	Improve Accessibility	Transit Safety
			9. Facilitates transit and/or alternatives to the single-occupant vehicle		
MTA - Transit 40-1203-65	40-1203-65	Kirk Bus Facility Replacement - Phase 1 & 2	Preserves the regional transportation system	Conserve and Enhance the Environment	System Performance – Congestion System Performance – Emissions
			Implements emission reduction measures	Improve and Maintain Existing Infrastructure	Transit Asset Management
			8. Enhances social, energy, and environmental efforts		
			9. Facilitates transit and/or alternatives to the single occupant vehicle		
MTA - Transit	40-1204-64	Bus and Rail Preventive	Preserves the regional transportation system	Conserve and Enhance the Environment	System Performance – Congestion System Performance – Emissions
		Maintenance	6. Provides accessibility and/or intermodal connectivity among major destinations	Improve and Maintain Existing Infrastructure	Transit Asset Management Transit Safety
			Facilitates transit and/or alternatives to the single-occupant vehicle	Improve System Safety	Transit Salety
			the single-occupant vehicle	Improve System Security	
MTA - Transit 40-1502-69	Seniors and Individuals with	6. Provides accessibility and/or intermodal connectivity among major destinations	Improve Accessibility	System Performance – Congestion System Performance – Emissions	
		Disabilities	8. Enhances social, energy, and environmental efforts		
			Facilitates transit and/or alternatives to the single-occupant vehicle		

MTA - Transit	40-1603-61	Urban Transit Systems – Operating Assistance	Implements emission reduction measures Enhances social, energy, and environmental efforts Facilitates transit and/or alternatives to	Conserve and Enhance the Environment Improve Accessibility	System Performance – Congestion System Performance – Emissions Transit Safety
MTA - Transit	40-1801-64	Agencywide System Preservation and Improvement	1. Preserves the regional transportation system 8. Enhances social, energy, and environmental efforts 9. Facilitates transit and/or alternatives to the single-occupant vehicle 14. Enhances transportation safety	Improve and Maintain Existing Infrastructure Improve System Safety	System Performance – Congestion System Performance – Emissions Transit Asset Management Transit Safety
MTA - Transit	40-1803-64	Bus System Preservation and Improvement	Preserves the regional transportation system Enhances social, energy, and environmental efforts Facilitates transit and/or alternatives to the single-occupant vehicle A. Enhances transportation safety	Improve and Maintain Existing Infrastructure Improve System Safety	System Performance – Congestion System Performance – Emissions Transit Asset Management Transit Safety
MTA - Transit	40-1804-63	Metro and Light Rail Rolling Stock Overhauls and Replacement	Preserves the regional transportation system Implements emission reduction measures Enhances social, energy, and environmental efforts Facilitates transit and/or alternatives to the single-occupant vehicle	Conserve and Enhance the Environment Improve Accessibility Improve and Maintain Existing Infrastructure Improve System Safety Improve System Security	System Performance – Congestion System Performance – Emissions Transit Asset Management Transit Safety
MTA - Transit	40-1805-64	Metro and Light Rail System Preservation and Improvement	Preserves the regional transportation system Enhances social, energy, and environmental efforts Facilitates transit and/or alternatives to the single-occupant vehicle Enhances transportation safety	Improve and Maintain Existing Infrastructure Improve System Safety	System Performance – Congestion System Performance – Emissions Transit Asset Management Transit Safety

MTA - Transit	40-9204-61	Rural Transit	2. Implements emission reduction	Conserve and Enhance	System Performance – Congestion
		Systems -	measures	the Environment	System Performance – Emissions
		Operating Assistance	8. Enhances social, energy, and environmental efforts	Improve Accessibility	Transit Safety
			9. Facilitates transit and/or alternatives to the single-occupant vehicle		
MTA - Transit	40-2301-65	Eastern Bus Facility	Preserves the regional transportation system	Improve and Maintain Existing Infrastructure	System Performance – Emissions Transit Asset Management
			Implements emission reduction measures	Conserve and Enhance the Environment	3
			Consistent with applicable short- and long-term comprehensive plans		
			8. Enhances social, energy, and environmental efforts		
			9. Facilitates transit and/or alternatives to the single-occupant vehicle		
			14. Enhances transportation safety		
MTA - Transit	40-2302-63	Zero Emission Infrastructure and Rolling Stock	Preserves the regional transportation system	Conserve and Enhance the Environment	System Performance – Emissions Transit Asset Management
			Implements emission reduction measures		
			Consistent with applicable short- and long-term comprehensive plans		
			8. Enhances social, energy, and environmental efforts		
			9. Facilitates transit and/or alternatives to the single-occupant vehicle		
			14. Enhances transportation safety		
MTA - 70-1501-53 Commuter Rail	Stock Overhauls	Preserves the regional transportation system	Conserve and Enhance the Environment	System Performance – Congestion System Performance – Emissions	
		and Replacement	6. Provides accessibility and/or intermodal connectivity among major destinations	Improve and Maintain Existing Infrastructure	Transit Asset Management Transit Safety
		7. Provides for connectivity of facilities within the region to facilities outside the region	Improve System Safety Improve System Security		
			Facilitates transit and/or alternatives to the single occupant vehicle	Coounty	

MTA -	70-1502-54	MARC	1. Preserves the regional transportation	Conserve and Enhance	System Performance – Congestion
Commuter Rail		Improvements	system 6. Provides accessibility and/or intermodal connectivity among major destinations 7. Provides for connectivity of facilities within the region to facilities outside the region 9. Facilitates transit and/or alternatives to the single-occupant vehicle	the Environment Improve Accessibility Improve and Maintain Existing Infrastructure Improve System Safety Improve System Security	System Performance – Emissions Transit Asset Management Transit Safety
MTA - Commuter Rail	70-1503-55	MARC Facilities	Preserves the regional transportation system Provides accessibility and/or intermodal connectivity among major destinations Provides for connectivity of facilities within the region to facilities outside the region Facilitates transit and/or alternatives to the single-occupant vehicle	Conserve and Enhance the Environment Improve Accessibility Improve and Maintain Existing Infrastructure Improve System Safety Improve System Security	System Performance – Congestion System Performance – Emissions Transit Asset Management Transit Safety
Office of the Secretary	90-1401-39	State Safety Oversight	14. Enhances transportation safety	Improve System Safety	Transit Safety
Office of the Secretary	90-1901-99	Baltimore- Washington Superconducting Maglev (SCMAGLEV) project	Implements emission reduction measures Provides accessibility and/or intermodal connectivity among major destinations Provides for connectivity of facilities within the region to facilities outside the region Facilitates transit and/or alternatives to the single-occupant vehicle	Conserve and Enhance the Environment Improve Accessibility Improve System Safety Increase Mobility Promote Prosperity and Economic Opportunity	System Performance – Congestion System Performance – Emissions Transit Safety
SHA: Areawide	60-9903-29	Areawide Transportation Alternatives Projects	Preserves the regional transportation system Implements Transportation Alternatives activities Renances social, energy, and environmental efforts Improves pedestrian safety & access 12. Improves bicycle safety and access	Conserve and Enhance the Environment Improve Accessibility Improve and Maintain Existing Infrastructure Improve System Safety	Highway Safety Pavement Condition System Performance – Congestion System Performance – Emissions

SHA: Areawide	60-9506-38	Areawide Environmental	Implements emission reduction measures	Conserve and Enhance the Environment	Highway Safety System Performance – Congestion
		Projects	5. Implements Transportation Alternatives activities	Improve Accessibility Improve and Maintain	System Performance – Emissions
			8. Enhances social, energy, and environmental efforts	Existing Infrastructure Improve System Safety	
			11. Improves pedestrian safety & access		
			12. Improves bicycle safety & access		
SHA: Areawide	60-9504-04	Areawide Congestion	Implements emission reduction measures	Conserve and Enhance the Environment	Highway Safety System Performance – Congestion
		Management	8. Enhances social, energy, and environmental efforts	Improve System Safety Increase Mobility	System Performance – Emissions System Performance – Reliability
			Implements transportation system management strategies	Promote Informed Decision Making	System Performance – Freight
			14. Enhances transportation safety		
SHA: Areawide	60-9310-13	Areawide Bridge Replacement And Rehabilitation	Preserves the regional transportation	Improve and Maintain	Highway Safety
			system 14. Enhances transportation safety	Existing Infrastructure Improve System Safety	Bridge Condition
SHA: Areawide	60-9501-11	Areawide	Preserves the regional transportation	Improve Accessibility	Highway Safety
0 / 0	00 0001 11	Resurfacing And Rehabilitation	system	Improve and Maintain	Pavement Condition
			11. Improves pedestrian safety & access	Existing Infrastructure	
			14. Enhances transportation safety	Improve System Safety	
SHA: Areawide	60-9508-19	Areawide Safety	Preserves the regional transportation	Improve Accessibility	Highway Safety
		And Spot Improvements	system	Improve and Maintain	Pavement Condition
		improvements	11. Improves pedestrian safety & access	Existing Infrastructure	Bridge Condition
			12. Improves bicycle safety & access	Improve System Safety	System Performance – Congestion
			14. Enhances transportation safety		System Performance – Emissions
SHA: Areawide	60-9511-19	Areawide Urban	Preserves the regional transportation	Improve Accessibility	Highway Safety
		Reconstruction	system	Improve and Maintain	Pavement Condition
			11. Improves pedestrian safety & access	Existing Infrastructure	Bridge Condition
			12. Improves bicycle safety & access14. Enhances transportation safety	Improve System Safety	

Relating TIF	Projects t	o Long-Range T	ransportation Plan (LRTP) Goals	s and Performance	Measures
SHA: Areawide	60-0702-99	Morgan State University Transportation Research Program	8. Enhances social, energy, and environmental efforts 13. Permits timely advancement and continuity of projects	Foster Participation and Cooperation Among Stakeholders ⁷ Promote Informed Decision Making	No performance measures specifically addressing transportation research programs
SHA: Anne Arundel County	61-1701-41	MD 175: Sellner Road/Race Road to McCarron Court	 3. Reduces congestion and prevents congestion in new areas 6. Provides accessibility and/or intermodal connectivity among major destinations 11. Improves pedestrian safety & access 12. Improves bicycle safety and access 	Improve and Maintain Existing Infrastructure Improve System Safety Increase Mobility Promote Prosperity and Economic Opportunity	Highway Safety Pavement Condition System Performance – Congestion System Performance – Reliability
SHA: Anne Arundel County	61-2301-41	MD 2: US 50 to Arnold Road	 3. Reduces congestion and prevents congestion in new areas 6. Provides accessibility and/or intermodal connectivity among major destinations 11. Improves pedestrian safety & access 12. Improves bicycle safety & access 	Improve and Maintain Existing Infrastructure ⁸ Improve System Safety ⁹ Increase Mobility	Highway Safety Pavement Condition System Performance – Congestion
SHA: Anne Arundel County	61-2302-41	MD 3: Waugh Chapel Road/Riedel Road to MD 32/I-97	 3. Reduces congestion and prevents congestion in new areas 6. Provides accessibility and/or intermodal connectivity among major destinations 11. Improves pedestrian safety & access 12. Improves bicycle safety & access 	Improve and Maintain Existing Infrastructure Improve System Safety Increase Mobility	Highway Safety Pavement Condition System Performance – Congestion
SHA: Anne Arundel County	61-2303-41	MD 170: Norcross Lane to Wieker Road	 3. Reduces congestion and prevents congestion in new areas 6. Provides accessibility and/or intermodal connectivity among major destinations 11. Improves pedestrian safety & access 12. Improves bicycle safety & access 	Improve and Maintain Existing Infrastructure Improve System Safety Increase Mobility	Highway Safety Pavement Condition System Performance – Congestion

Foster Participation and Cooperation Among Stakeholders: Enable all interested and affected parties to participate and cooperate to find workable solutions.
 Improve and Maintain Existing Infrastructure: Improve the conditions of existing transportation facilities; systematically maintain and replace transportation assets as needed.
 Improve System Safety: Make conditions safer for pedestrians, bicyclists, transit riders and operators, and motorists.

Relating TIF	Projects t	o Long-Range T	ransportation Plan (LRTP) Goals	s and Performance	Measures
SHA: Anne Arundel County	61-2304-41	MD 214: MD 468 to east of Loch Haven Road	 Reduces congestion and prevents congestion in new areas Provides accessibility and/or intermodal connectivity among major destinations Improves pedestrian safety & access Improves bicycle safety & access 	Improve and Maintain Existing Infrastructure Improve System Safety Increase Mobility	Highway Safety Pavement Condition System Performance – Congestion
SHA: Anne Arundel County	61-2101-13	MD 173: Bridge Replacement over Rock Creek	Preserves the regional transportation system Regional transportation system Regional transportation system Regional transportation system Regional transportation systems	Improve and Maintain Existing Infrastructure Improve System Safety	Bridge Condition
SHA: Baltimore County	63-0803-46	I-795: Dolfield Boulevard Interchange	Preserves the regional transportation system Reduces congestion and prevents congestion in new areas Hances transportation safety	Improve and Maintain Existing Infrastructure Improve System Safety	Highway Safety Pavement Condition System Performance – Congestion System Performance – Reliability
SHA: Baltimore County	63-1601-41	I-695: US 40 to MD 144	Preserves the regional transportation system Reduces congestion and prevents congestion in new areas Hances transportation safety	Improve and Maintain Existing Infrastructure Improve System Safety Increase Mobility	Highway Safety Pavement Condition System Performance – Congestion System Performance – Reliability System Performance – Freight
SHA: Baltimore County	63-1802-41	I-695: I-70 to MD 43	Preserves the regional transportation system Reduces congestion and prevents congestion in new areas In Implements transportation system management strategies Henhances transportation safety	Increase Mobility Improve System Safety	Highway Safety Pavement Condition System Performance – Congestion System Performance – Reliability System Performance – Freight
SHA: Baltimore County	63-1701-13	I-83: Bridge Replacement over Padonia Road	Preserves the regional transportation system A. Enhances transportation safety	Improve and Maintain Existing Infrastructure Improve System Safety	Bridge Condition
SHA: Baltimore County	63-1704-13	US 1: Bridge Replacement over CSX	Preserves the regional transportation system Inproves pedestrian safety & access A. Enhances transportation safety	Improve and Maintain Existing Infrastructure Improve System Safety	Highway Safety Bridge Condition

Relating TIF	Projects t	o Long-Range T	ransportation Plan (LRTP) Goal	s and Performance	Measures
SHA: Baltimore County	63-1706-13	US 40: Bridge Replacements over Little & Big Gunpowder Falls	Preserves the regional transportation system Hances transportation safety	Improve and Maintain Existing Infrastructure Improve System Safety	Bridge Condition
SHA: Baltimore County	63-2001-13	MD 151/MD 151B: Bridge Replacements	Preserves the regional transportation system Hances transportation safety	Improve and Maintain Existing Infrastructure Improve System Safety Promote Prosperity and Economic Opportunity	Bridge Condition
SHA: Baltimore County	63-2002-13	I-695: Bridge Replacement on Putty Hill Avenue	Preserves the regional transportation system Inproves pedestrian safety & access 14. Enhances transportation safety	Improve and Maintain Existing Infrastructure Improve System Safety	Highway Safety Bridge Condition
SHA: Baltimore County	63-2201-12	I-695: Reconstruction of Interchange at I-70	Preserves the regional transportation system Reduces congestion and prevents congestion in new areas Hances transportation safety	Improve and Maintain Existing Infrastructure Improve System Safety Increase Mobility	Highway Safety Bridge Condition Pavement Condition System Performance – Congestion System Performance – Reliability System Performance – Freight
SHA: Baltimore Count	63-2202-13	I-95/I-695 Interchange Bridge Deck Replacement	Preserves the regional transportation system A. Enhances transportation safety	Improve and Maintain Existing Infrastructure Improve System Safety	Bridge Condition
SHA: Carroll County	64-2301-13	MD 91: Bridge Replacements over North Branch of Patapsco River and MD Midland Railroad	Preserves the regional transportation system Inproves pedestrian safety & access le. Improves bicycle safety & access	Improve Accessibility Improve and Maintain Existing Infrastructure Improve System Safety	Bridge Condition
SHA: Harford County	65-1601-12	MD 24: South of Stirrup Run Culvert to Deer Creek Bridge, Section G	Preserves the regional transportation system Hances transportation safety	Improve and Maintain Existing Infrastructure Improve System Safety	Highway Safety Pavement Condition
SHA: Harford County	65-2101-13	US 1: Bridge Replacements at Tollgate Road and Winters Run	Preserves the regional transportation system Hances transportation safety	Improve and Maintain Existing Infrastructure Improve System Safety	Bridge Condition

Relating TIF	Relating TIP Projects to Long-Range Transportation Plan (LRTP) Goals and Performance Measures								
SHA: Howard County	66-1703-41	MD 32: Linden Church Road to I- 70, Capacity & Safety Improvements	Preserves the regional transportation system Reduces congestion and prevents congestion in new areas Henhances transportation safety	Increase Mobility Improve System Safety Promote Prosperity and Economic Opportunity	Highway Safety Bridge Condition Pavement Condition System Performance – Congestion System Performance – Reliability				

Long-Range Transportation Plan F	Performance Measures and Targets
Highway Safety	Number of fatalities
	Rate of fatalities per 100 million vehicle miles traveled (VMT)
	Number of serious injuries
	Rate of serious injuries per 100 million VMT
	Number of non-motorized fatalities + non-motorized serious injuries – pedestrian and bicycle
Pavement Condition	% of pavement on the interstate National Highway System (NHS) in good condition
	% of pavement on the interstate NHS in poor condition
	% of pavement on the non-interstate NHS in good condition
	% of pavement on the non-interstate NHS in poor condition
Bridge Condition	% of NHS bridges by deck area classified as in good condition
	% of NHS bridges by deck area classified as in poor condition
System Performance – Congestion	Annual hours of peak-hour excessive delay (PHED) per capita
	% of non-SOV (single-occupancy vehicle) travel
System Performance – Emissions	• Total emissions reductions: 2-year and 4-year cumulative reported emission reductions of each criteria pollutant and applicable precursors (PM2.5, PM10, CO, VOC, and NOx) for which the area is designated nonattainment or maintenance [Note: the BRTB region is in nonattainment only with respect to ozone]
System Performance – Travel Time Reliability	% of person-miles traveled on the interstate system that are reliable
	% of person-miles traveled on the non-interstate NHS that are reliable
System Performance – Freight	• % of interstate system mileage providing for reliable truck travel times (Truck Travel Time Reliability Index – TTTR)

Long-Range Transportation Plan Performance Measures and Targets						
Transit Asset Management	• % of non-revenue service vehicles that have either met or exceeded their Useful Life Benchmarks (ULBs)					
	• % of revenue vehicles within an asset class that have either met or exceeded their ULBs					
• Infrastructure (rail fixed-guideway, track, signals, systems): % of track segments with performance rest						
• % of facilities within an asset class rated below condition 3 on the Transit Economic Requirements M scale. Condition 3 on the TERM scale is Adequate.						
Transit Safety	Number of reportable fatalities and rate per total vehicle revenue miles					
Number of reportable injuries and rate per total vehicle revenue miles						
Number of reportable safety events and rate per total vehicle revenue miles						
	Mean distance between major mechanical failures					

Boyd K. Rutherford Lt. Governor Gregory Slater Secretary Covernor Governor

July 19, 2022

Baltimore Metropolitan Council 1500 Whetstone Way, Suite 300 Transportation Planning Baltimore MD 21230 Mr. Todd Lang Director

Dear Mr. Lang:

The Baltimore Regional Transportation Board's (BRTB) Fiscal Year 2023-2026 Transportation submitting the accompanying documentation to demonstrate the financial capacity and financial reasonableness for the funding of those projects that MDOT has identified in the BRTB's TIP. The attached documentation includes a statement of the Submission of Projects, the Operating Improvement Program (TIP) contains all of the Maryland Department of Transportation (MDOT) projects that MDOT plans to implement in the Baltimore Region. MDOT is and Capital Program Summary from MDOT's Consolidated Transportation Program.

At this time, it is expected that all of the programmed projects have funding available for implementation. The statement of Submission of Projects also addresses the fiscal reasonableness of the program and flexibility in the use of federal funds. Should you need any further information, please contact me at 410-865-1284 or via email at tbyrne@mdot.maryland.gov.

Sincerely,

Office of Planning and Capital Programming Regional Planning Iyson Byrne Manager

Enclosures

7201 Carporate Center Dirve, Hanover, Maryland 21076 | 410.8651000 | Maryland Relay TY 410.859,7227 | Indot.maryland.gov.

MARYLAND DEPARTMENT OF TRANSPORTATION

Baltimore Region Transportation Improvement Program FY 2023-2026 Submission of Projects for inclusion in the July 2022

Fiscal Reasonableness of the MDOT Program

into the BRTB FY 2023-2026 Transportation Improvement Program come from the legislatively approved MDOT Consolidated Transportation Program. The accompanying table demonstrates Transportation's (MDOT) Operating and Capital Program. All MDOT projects incorporated The following table entitled "DEPARTMENT OF TRANSPORTATION OPERATING AND CAPITAL PROGRAM SUMMARY" provides a summary of the Maryland Department of that the MDOT program is fiscally reasonable, since programmed outlays do not exceed projected available revenues for the program period.

Exercising Flexibility in the use of Federal Funds

The MDOT, in its submission to the Baltimore Region TIP, is exercising the funding flexibility This structure assures that intermodal opportunities are considered during all phases of project and Jobs Act). MDOT is responsible for a mix of transportation facilities throughout the state provisions possible under the federal Bipartisan Infrastructure Law (Infrastructure Investment that includes highways, transit, port, aviation, as well as bicycle and pedestrian trail projects. development. All MDOT activities are funded from the Maryland Transportation Trust Fund (TTF), which is a addressing intermodal transportation needs. Therefore, there are no administrative barriers to programming TTF money on whatever mode of transportation project best meets a particular combines revenue from transportation user fees, licensing and registration fees, motor fuel taxes, bond proceeds, and federal grants into a source that permits maximum flexibility in need. MDOT's organizational structure and TTF enable the consideration of all possible dedicated source of funding that can only be used for transportation purposes. This fund applications of federal funding categories.

DEPARTMENT OF TRANSPORTATION OPERATING AND CAPITAL PROGRAM SUMMARY BY FISCAL YEAR (\$ MILLIONS)

-	CURRENT YEAR	BUDGET YEAR —		Planning Ye	HACE		SIX - YEAR
	2022 2023		2024	2025	2026	2027	TOTAL
CAPITAL PROGRAM							
The Secretary's Office AD	54.6	48.1	25.7	16.1	11.3	11.1	166.9
Motor Vehicle Administration	37.8	34.0	21.8	9.7	9.6	8.9	121.7
Maryland Aviation Administration D	181.4	221.9	248.9	141.3	59.8	43.1	896.4
Maryland Port Administration	176.4	330.7	260.1	213.5	95.2	98.1	1,174.0
Maryland Transit Administration D	1,281.4	802.7	712.6	565.5	603.5	636.5	4,602.3
Washington Metropolitan Area Transit ACD	532.3	458.8	462.9	465.3	470.6	475.2	2,865.1
State Highway Administration B	1,319.8	1,352.6	1,265.5	1,246.4	1,338.2	1,346.7	7,869.3
TOTAL CAPITAL	3,583.7	3,248.8	2,997.6	2,657.7	2,588.3	2,619.6	17,695.7
Special Funds	1,677.9	1,349.6	1,420.8	1,318.6	1,336.5	1,398.2	8,501.7
Federal Funds	1,380.3	1,309.9	984.4	887.6	919.3	925.4	6,407.0
Other Funds F	525.5	589.3	592.4	451.5	332.5	295.9	2,787.0
OPERATING PROGRAM							
The Secretary's Office A	100.6	101.8	103.7	105.7	107.7	109.7	629.2
Motor Vehicle Administration	207.1	211.0	215.1	219.2	223.4	227.6	1,303.4
Maryland Aviation Administration	199.4	207.6	211.5	215.6	219.7	223.8	1,277.6
Maryland Port Administration	50.2	50.0	51.0	51.9	52.9	53.9	309.9
Maryland Transit Administration	945.9	971.3	989.8	1,008.6	1,067.8	1,097.3	6,080.7
Washington Metropolitan Area Transit	438.1	437.6	450.7	464.3	478.2	492.5	2,761.4
State Highway Administration	305.2	327.1	333.4	339.7	346.2	352.8	2,004.4
TOTAL OPERATING	2,246.5	2,306.4	2,355.2	2,405.0	2,495.9	2,557.6	14,366.6
Special Funds	2,019.0	1,886.7	2,194.1	2,298.8	2,389.7	2,451.4	13,239.7
Federal Funds	227.5	419.7	161.1	106.2	106.2	106.2	1,126.9
	22100	419.7	101.1	100.2	100.2	100.2	1,120.9

_	CURRENT YEAR						SIX - YEAR
_	2022	2023 2024		2025	2026	2027	TOTAL
DEBT SERVICE REQUIREMENTS							
Special Funds	451.3	480.5	435.9	450.7	444.5	478.8	2,741.7
Federal Funds	×	× .			× .	×1	
Other Funds		-				-	-
DEPARTMENTAL TOTAL	6,281.5	6,035.7	5,788.7	5,513.4	5,528.7	5,656.0	34,804.0
Special Funds	4,148.2	3,716.8	4,050.8	4,068.1	4,170.7	4,328.4	24,483.1
Federal Funds	1,607.8	1,729.6	1,145.5	993.8	1,025.5	1,031.6	7,533.9
Other Funds	525.5	589.3	592.4	451.5	332.5	295.9	2,787.0

A. WMATA capital and operating grants in the Secretary's Office budget are shown for informational purposes.

⁸ Includes County and Municipality transfer funds from the federal government.

Capital Program WMATA Grants line federal funds received by WMATA directly.

^{0- &}quot;Other" funds are included in the totals for TSO, MAA, MTA, and WMATA.

E. Debt Service for County Bonds is not included in FY 24-27.

Funds not received through the Trust Fund. Includes from Passenger and Facility Charges (PFC), Maryland Transportation Authority (MdTA) funds, Certificates of Participation (COPs), County F- participation and federal funds received by WMATA directly.

SUMMARY OF FEDERAL AID OBLIGATIONS (\$ MILLIONS)

The following listing estimates the annual levels of funds anticipated from individual federal aid categories necessary to support the FY 2022 - FY 2027 CTP/STIP:

	2022	2023	2024	2025	2026 - 2027	TOTAL
Maryland Transit Administration						
New Starts, Fixed Gudeway, Modernization and Bus	280.4	258.4	169.7	173.1	356.7	1,238.5
Elderly and Persons with Disabilites	3.9	4.0	4.1	4.2	8.6	24.7
Rural Area Formula	7.2	7.4	7.5	7.7	15.8	45.6
Subtotal (MTA)	291.6	269.8	181.3	185.0	381.1	1,308.8
State Highway Administration						
Statewide Planning & Research	21.2	20.6	20.0	20.2	48.0	130.0
Surface Transportation Program	261.5	185.1	187.1	201.1	348.0	1,182.8
Transportation Alternative Program	11.0	11.4	11.4	11.5	22.8	68.1
Special Federal Appropriations	10.0	0.0	0.0	0.0	0.0	10.0
Highway Safety Improvement Program	59.0	39.5	39.2	24.9	72.0	234.6
National Highway Peformance Program	310.7	392.6	388.8	332.7	616.6	2,041.4
NHPP Exempt Program	8.6	0.0	0.0	0.0	0.0	8.6
Congestion Mitigation/Air Quality	49.8	52.8	53.8	50.8	98.0	305.2
Subtotal (SHA)	731.8	702.0	700.3	641.2	1,205.4	3,980.7
Grand Total	1,023.4	971.8	881.6	826.2	1,586.5	5,289.5

Financially Constrained Long Range Plan Baltimore Metropolitan Area Maryland Department of Transportation Year 2017 to 2045 Update Prepared by August 2017

DOCUMENTATION OF ASSUMPTIONS

Date: August 2017

Subject: Methodology and Assumptions used to derive the

2017 - 2045 Constrained Long-range Transportation Plan

Total Program Revenues/Expenditures (operating and capital):

- FY 1981 to FY 2016 figures are actual expenditures from historical records, FY 2017 to FY 2022 are from the FY 2017 Transportation Trust Fund Financial Plan and Consolidated Transportation Plan (CTP),
- The federal funds received directly by WMATA are not included in this exercise.

.

FY 2023 to FY 2045 projections of state funds use a historical annual average growth rate of 5.3%. Federal fund projections for the same period are based on an average growth rate of 3.0% for Highway and Transit program funds.

Operating Expenditures:

- FY 1981 to FY 2016 figures are actual expenditures from historical records. Expenditures for FY 2017 to FY 2022 are the operating budget projections contained in the current Trust Fund Forecast.
- FY 2023 to FY 2045 projections are derived by inflating the previous year with an estimate for the percentage change in CPI-U plus 2%. The Consumer Price Index is a generally accepted measure of inflation. The projected annual change in index figures is based on information received from two economic forecasting firms. Two percent (2%) is added to the forecasted rate to account for the additional operating costs associated with new capital expansions. .

Capital - Systems Preservation:

- Department records were used to determine the split between systems preservation and expansion for FY 1981 to FY 2016. Amounts for FY 2017 to FY 2022 represent the current version of the capital program.
- For the period FY 2023 FY 2045, an annual growth rate of 2.0% is assumed for systems preservation projects, not to exceed 70% of the total program.

Capital - Expansion:

systems preservation expenditures from the total program expenditures for each year. Expenditures for capital expansion were derived by subtracting both operating and

Baltimore Area - Percentage of Capital Expansion:

- Total capital figures from FY 1981 to present were split into surface and non-surface. Surface included highway (SHA) and transit (MTA, MARC, and WMATA) costs. Non-surface included the Maryland Port, Aviation, and Motor Vehicle Administrations and the Secretary's Office expenses.
- The surface / non-surface data and the system preservation / expansion data were combined, analyzed, and evaluated to produce estimates of the percentage of Maryland expansion associated with surface transportation for the various time periods.
- of MARC and that portion of SHA that pertained to the region (Anne Arundel, Baltimore, Surface capital in the Baltimore Region was derived by adding the expenditures for all of MTA (excluding LOTS and non-Baltimore region Park and Ride expenditures), one-half Carroll, Harford, and Howard counties). .
- expansion. These figures, when used with the above-mentioned projections, produce the estimates shown for Baltimore as a percent of Total Surface Expansion and as a percent These Baltimore specific figures were used to derive estimates of Baltimore surface of Total Maryland Expansion.

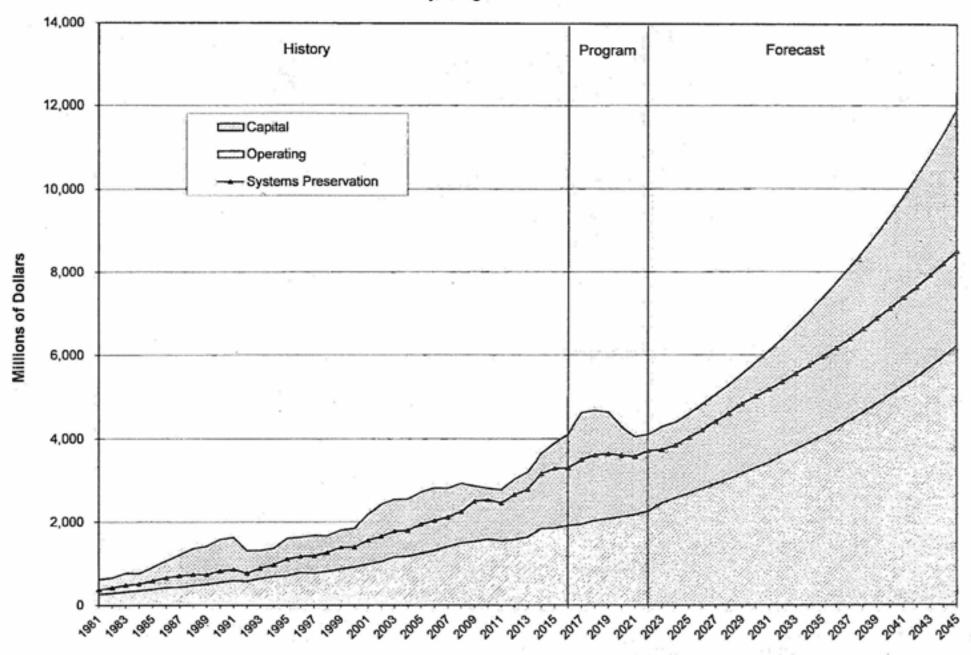
MDOT : Office of Funance 18-Aug-17

BALTIMORE METROPOLITAN AREA Percentage of Capital Expansion

B6.4% Surface Private Percentage Funds 475 23 467 23 24 483 24 24 24 24 24 24 24 24 24 25 25 1,1224 25 1,105 25 1,224 25 1,224 25 1,224 25 2,112 26 2,112 26 2,112 26 2,126 27 2,106 27 2,106 27 2,924 27 30,116 571		Surface Enhancement % of Maryland Enhancement:	sement %		Baltimore Enhancement % of Surface Enhancement:	ndement %	
Statewide Sturtace Expansion Funds F		1981 - 2016	86.4%		1981 - 2016	40.3%	
Statewide Eparts Burface Eparts Private Funds Total Surface Funds Private Funds Total Surface Funds Private Funds Total Surface Funds Private Funds <th></th> <th>TOTAL SECTION SECTION</th> <th>□</th> <th></th> <th></th> <th>⇔</th> <th></th>		TOTAL SECTION SECTION	□			⇔	
1,123	Flacel	Statewide Expansion Funds	Surface Percentage	Private Funds	Total Surface Available	Baltimore Percentage	Total Balto. Expansion Funds
1,123	2014	477					155
1,123 1,123 480 483 483 483 483 483 483 483 483	2016	803		-			192
1,123 483 400 687 687 687 688 688 688 688 688	2016	808					282
1,071 483 23 498 201 483 23 498 201 497 550 467 23 498 201 603 621 23 498 201 603 621 23 616 208 676 684 24 218 208 676 684 24 608 245 772 615 24 608 245 772 616 24 720 290 805 24 608 245 409 1,146 790 24 614 326 1,146 790 24 614 409 1,146 790 24 614 409 1,146 1,224 26 1,372 653 1,487 2,687 2,65 1,372 653 1,487 1,624 2,136 1,017 2,444 2,122 <td< td=""><td>2017</td><td>1,123</td><td></td><td></td><td></td><td></td><td>06</td></td<>	2017	1,123					06
1,006 476 23 498 201 483 23 498 201 483 23 490 197 650 467 23 490 197 650 467 23 616 201 671 483 23 616 200 673 652 23 616 200 674 483 23 616 200 675 652 23 616 200 676 684 24 608 245 677 615 24 608 245 676 686 24 720 258 1,148 990 24 614 36 1,416 1,224 26 1,372 653 1,416 1,249 26 1,372 653 1,721 1,624 26 1,249 726 2,444 2,112 26 2,33	2018	1,071					06
483 483 483 483 480 475 23 498 201 640 467 23 490 197 670 467 23 490 197 671 483 23 616 208 672 521 23 676 245 673 652 23 676 245 674 521 23 676 245 675 684 24 608 245 676 696 24 608 245 677 696 24 608 246 1,746 790 24 614 328 1,416 1,224 25 1,015 409 1,224 26 1,512 665 1,348 1,244 2,135 26 1,789 726 2,444 2,112 2,26 1,799 7,74 2,444 2,12	2019	1,005					107
483 483 400 400 550 475 23 498 201 640 467 23 490 197 640 467 23 490 197 640 467 23 490 197 640 467 23 616 208 676 584 24 608 245 676 584 24 608 245 676 584 24 608 245 677 686 24 608 245 676 686 24 720 280 1,146 780 24 720 280 1,146 1,224 25 1,130 409 1,249 2,24 26 1,130 409 1,146 1,24 26 1,249 609 1,146 1,148 26 1,249 720 2,444 2,142 <td>2020</td> <td>687</td> <td></td> <td></td> <td></td> <td></td> <td>80</td>	2020	687					80
400 475 23 498 201 550 475 23 498 201 640 467 23 490 197 651 467 23 490 197 652 521 23 616 208 639 521 23 676 232 676 584 24 608 245 676 584 24 608 245 676 584 24 608 245 676 584 24 608 245 676 584 24 608 245 676 584 24 608 245 676 586 24 720 286 1,487 1,249 25 1,249 409 1,487 1,624 26 1,789 726 2,444 2,122 2,23 2,34 1,015 2,889 2,497	2021	483					83
550 475 23 498 201 640 467 23 490 197 651 487 23 490 197 603 621 23 616 208 603 621 23 676 208 676 682 24 608 245 712 615 24 608 245 676 686 24 608 248 71,28 616 24 618 268 1,416 7,90 24 618 268 1,416 7,20 28 1,016 409 1,427 1,105 26 1,249 409 1,249 2,02 28 1,249 409 1,347 26 1,249 409 1,347 26 1,249 721 2,444 2,112 26 1,344 2,144 2,444 2,142 2,72	2022	400					69
640 467 23 490 197 671 483 23 516 208 603 621 23 616 208 609 652 23 676 232 676 684 24 608 245 772 615 24 608 245 914 790 24 614 258 1,030 890 24 814 328 1,146 790 24 814 328 1,146 790 24 814 328 1,146 990 24 814 328 1,279 1,106 25 1,130 456 1,279 1,249 26 1,249 609 1,724 26 1,372 665 2,444 2,112 26 2,138 861 2,444 2,102 27 2,234 1,017 2,889 2,487	2023	550	475	23	498	201	201
671 483 23 516 208 603 621 23 614 219 603 652 23 676 245 676 584 24 608 245 712 615 24 608 245 805 696 24 608 258 1,030 690 24 614 328 1,146 990 24 614 328 1,146 990 24 614 328 1,146 990 24 614 328 1,249 1,249 24 609 409 1,249 1,249 25 1,249 409 1,879 1,624 26 1,249 726 2,242 1,773 26 1,789 726 2,444 2,112 2,667 2,136 861 2,889 2,924 27 2,233 1,101 3,383 <td>2024</td> <td>640</td> <td>467</td> <td>23</td> <td>490</td> <td>197</td> <td>197</td>	2024	640	467	23	490	197	197
603 521 23 544 219 639 584 24 608 245 676 584 24 608 245 676 584 24 608 245 772 615 24 608 245 805 24 639 258 258 1,030 890 24 814 328 1,146 990 24 814 328 1,279 1,105 24 814 368 1,279 1,224 25 1,249 503 1,879 1,224 26 1,249 503 1,879 1,224 26 1,249 503 1,879 1,249 26 1,249 726 2,052 1,773 26 1,249 726 2,444 2,112 26 2,334 939 2,889 2,497 2,305 27 2,324 1,101	2026	671	483	23	516	208	208
639 562 23 575 232 676 584 24 608 245 676 584 24 608 245 676 615 24 608 245 805 616 24 608 245 806 24 608 245 1,030 890 24 814 328 1,146 990 24 814 328 1,146 990 24 814 368 1,146 990 24 814 368 1,416 1,224 25 1,015 455 1,416 1,248 26 1,349 721 2,659 1,347 26 1,349 721 2,242 1,773 26 1,349 721 2,444 2,142 27 2,331 939 2,867 2,497 27 2,544 1,101 3,383 2,924 </td <td>2026</td> <td>603</td> <td>521</td> <td>23</td> <td>544</td> <td>219</td> <td>219</td>	2026	603	521	23	544	219	219
676 584 24 608 245 712 615 24 639 258 805 686 24 720 280 914 780 24 814 328 1,030 890 24 814 328 1,146 990 24 914 368 1,416 990 25 1,015 456 1,279 1,105 25 1,249 456 1,416 1,224 26 1,372 609 1,879 1,824 26 1,372 663 2,242 1,773 26 1,372 665 2,244 2,112 26 2,136 861 2,244 2,112 26 2,136 861 2,889 2,497 2,733 1,017 3,383 2,924 27 2,733 1,101 34,848 30,116 571 30,687 12,363	2027	638	562	23	675	232	232
712 615 24 639 258 805 696 24 720 290 914 790 24 814 328 1,030 890 24 814 328 1,146 990 24 814 328 1,279 1,105 25 1,015 456 1,279 1,224 25 1,249 503 1,271 1,487 25 1,249 503 1,721 1,487 26 1,372 609 1,721 1,487 26 1,372 609 1,879 1,624 26 1,372 609 2,242 1,739 26 1,964 791 2,444 2,112 26 2,138 861 2,444 2,112 26 2,138 861 2,889 2,497 2,738 1,017 3,383 2,924 2,73 1,101 34,848 <t< td=""><td>2028</td><td>878</td><td>584</td><td>24</td><td>808</td><td>245</td><td>245</td></t<>	2028	878	584	24	808	245	245
805 686 24 720 280 914 790 24 814 328 1,030 890 24 814 328 1,146 990 25 1,015 409 1,279 1,105 25 1,249 603 1,271 1,487 25 1,249 603 1,879 1,347 25 1,512 609 1,879 1,650 1,650 665 665 1,879 1,650 1,726 726 726 2,044 2,112 26 1,650 665 2,444 2,112 26 2,136 861 2,889 2,497 27 2,524 1,017 2,889 2,924 27 2,733 1,101 3,383 2,924 27 2,733 1,101 34,848 30,116 671 30,687 12,363	2029	712	615	24	639	258	258
914 790 24 814 328 1,030 890 24 914 368 1,148 990 25 1,015 409 1,279 1,105 25 1,249 503 1,416 1,224 25 1,249 503 1,721 1,487 25 1,512 609 1,721 1,487 25 1,512 609 1,879 1,624 26 1,560 665 2,052 1,773 26 1,799 726 2,444 2,112 26 2,138 861 2,489 2,497 27 2,524 1,017 2,889 2,497 27 2,524 1,017 3,383 2,924 27 2,961 1,189 34,848 30,116 671 30,687 12,363	2030	805	969	24	720	290	290
1,030 890 24 914 368 1,146 990 25 1,015 409 1,446 1,224 26 1,249 603 1,416 1,224 26 1,249 603 1,472 1,487 25 1,512 609 1,721 1,487 25 1,512 609 1,879 1,624 26 1,789 725 2,052 1,773 26 1,789 725 2,444 2,112 26 2,138 861 2,444 2,112 26 2,138 861 2,867 2,305 26 2,331 939 2,899 2,497 27 2,524 1,017 3,383 2,924 27 2,951 1,169 34,848 30,116 571 30,687 12,363	2031	914	790	24	814	328	328
1,146 990 25 1,016 409 1,276 1,105 26 1,130 465 1,416 1,224 26 1,249 503 1,559 1,347 25 1,249 503 1,879 1,624 26 1,650 665 2,052 1,773 26 1,650 665 2,242 1,773 26 1,964 791 2,444 2,112 26 2,138 861 2,667 2,305 26 2,138 861 2,889 2,497 27 2,524 1,017 2,889 2,497 27 2,733 1,101 3,383 2,924 27 2,733 1,101 34,848 30,116 571 30,687 12,363 41,503 30,687 12,363	2032	1,030	890	24	914	368	368
1,279 1,106 26 1,130 456 1,416 1,224 26 1,249 503 1,559 1,347 26 1,249 503 1,721 1,487 26 1,512 609 1,879 1,624 26 1,650 666 2,052 1,773 26 1,799 726 2,242 1,936 26 2,138 861 2,444 2,112 26 2,138 861 2,867 2,305 26 2,138 861 2,889 2,497 27 2,524 1,017 3,131 2,706 27 2,524 1,101 3,383 2,924 27 2,654 1,189 34,848 30,116 671 30,687 12,363	2033	1,148	066	25	1,015	409	409
1,416 1,224 26 1,249 503 1,559 1,347 26 1,372 563 1,721 1,487 26 1,512 609 2,052 1,73 26 1,799 726 2,242 1,936 26 1,964 791 2,444 2,112 26 1,964 791 2,667 2,305 26 2,138 861 2,889 2,497 27 2,524 1,017 3,383 2,297 27 2,733 1,101 3,383 2,924 27 2,733 1,101 34,848 30,116 571 30,687 12,363	2034	1,279	1,105	25	1,130	455	455
1,559 1,347 25 1,372 553 1,721 1,487 25 1,512 609 1,879 1,624 26 1,650 665 2,052 1,773 26 1,799 725 2,242 1,936 26 1,799 726 2,444 2,112 26 2,138 861 2,867 2,305 26 2,138 861 2,889 2,497 27 2,524 1,017 3,383 2,924 27 2,733 1,101 3,383 2,924 27 2,733 1,101 34,848 30,116 571 30,687 12,363	2036	1,416	1,224	25	1,249	603	503
1,721 1,487 25 1,512 609 1,879 1,624 26 1,789 726 2,052 1,773 26 1,789 726 2,242 1,938 26 1,789 726 2,444 2,112 26 2,138 861 2,889 2,497 27 2,524 1,017 3,131 2,706 27 2,733 1,101 3,383 2,924 27 2,733 1,101 34,848 30,116 571 30,687 12,363	2036	1,559	1,347	25	1,372	553	553
1,879 1,624 26 1,650 665 2,052 1,773 26 1,799 725 2,444 2,112 26 2,138 861 2,444 2,112 26 2,138 861 2,867 2,305 26 2,331 861 2,889 2,497 27 2,524 1,017 3,131 2,706 27 2,733 1,101 3,383 2,924 27 2,951 1,189 41,503 30,116 571 30,687 12,363	2037	1,721	1,487	25	1,512	609	609
2,052 1,773 26 1,799 726 2,242 1,936 26 1,964 791 2,444 2,112 26 2,138 861 2,667 2,305 26 2,331 939 2,889 2,497 27 2,524 1,017 3,131 2,706 27 2,733 1,101 3,383 2,924 27 2,733 1,101 34,848 30,116 571 30,687 12,363	2038	1,879	1,624	26	1,650	888	888
2,242 1,936 26 1,964 791 2,444 2,112 26 2,138 861 2,867 2,305 26 2,138 861 2,889 2,497 27 2,524 1,017 3,131 2,706 27 2,733 1,101 3,383 2,924 27 2,733 1,101 34,848 30,116 571 30,687 12,363	2039	2,062	1,773	26	1,799	725	725
2,444 2,112 26 2,138 861 2,867 2,305 26 2,331 939 2,889 2,497 27 2,524 1,017 3,131 2,706 27 2,733 1,101 3,383 2,924 27 2,951 1,189 34,848 30,116 571 30,687 12,363	2040	2,242	1,938	26	1,964	791	791
2,667 2,305 26 2,331 939 2,889 2,497 27 2,524 1,017 3,131 2,706 27 2,733 1,101 3,383 2,924 27 2,951 1,189 34,848 30,116 571 30,687 12,363	2041	2,444	2,112	26	2,138	861	861
2,889 2,497 27 2,524 1,017 3,131 2,706 27 2,733 1,101 3,383 2,924 27 2,951 1,189 34,848 30,116 571 30,687 12,363	2042	2,667	2,305	26	2,331	939	939
3,131 2,706 27 2,733 1,101 3,383 2,924 27 2,951 1,189 34,848 30,116 571 30,687 12,363 41,503	2043	2,889	2,497	27	2,524	1,017	1,017
3,383 2,924 27 2,951 1,189 34,848 30,116 571 30,687 12,363 41,503	2044	3,131	2,708	27	2,733	1,101	1,101
34,848 30,116 571 30,687 12,363	2045	3,383	2,924	27	2,961	1,189	1,189
41,503	Total	34,848	30,118	571	30,687	12,363	12,363
	Total	41,503					13,511

MDOT - Office of Finance 18-Aug-17

MDOT Operating & Capital Expenditures - Statewide History, Program & Forecast





County Executive Steuart L. Pittman

Office of Transportation Anne Arundel County Maryland 2664 Riva Road, 3¹⁰ Floor – MS-6600 Annapolis, MD 21401 410-222-7440

Samuel D. Snead Director of Transportation

March 21, 2022

Mr. Todd Lang, Director of Transportation Planning Baltimore Metropolitan Council 1500 Whetstone Way Suite 300 Baltimore, Maryland 21230

Dear Mr. Lang

Please accept this letter as documentation for the financial capacity and financial reasonableness indicated for funding by Anne Arundel County for the 2023-2026 Transportation Improvement Program (TIP)

and capital funds for the Federal transportation related programs in Anne Arundel County. Traditionally, the source Anne Arundel County, subject to appropriation by the County Council, provides the necessary matching operating funds provide matching funds to Federal and State funds, which support the Federal Aid Bridge Program. Anne The General Revenue Arundel County funds provide resources to plan and construct highways, sidewalks, and other various of these funds are an appropriation from the General Revenue of Anne Arundel County. transportation facilities.

that the Anne Arundel County 2023-2026 TIP projects are financially reasonable at the current time of the letter. If earmarks or allocations by mode of the Maryland Department of Transportation. Given these facts, it is our belief Budgets. Matching funds are appropriated in anticipation of Federal and/or State funds provided through direct Documentation and approval of the local funds are contained in Anne Arundel County's Operating and Capital you have any questions, please contact me at (410) 222-3294

Sincorel

Samuel Snead, Director

Pete Baron, Director, Government Relations Brian Ulrich, Planning Administrator Crystal McGill-Belk, Transportation Administrator

3

CITY OF BALTIMORE BRANDON SCOTT, Mayor



DEPARTMENT OF TRANSPORTATION Steve Sharkey, Director 417 E. Fayette Street, 5th Floor Baltimore, Maryland 21202

April 5, 2022

Mr. Todd R. Lang
Transportation Planning Director
Baltimore Metropolitan Council
1500 Whetstone Way, Suite 300
Baltimore, Maryland 21230

Dear Mr. Lang,

This letter provides the "Statement of Financial Reasonableness" for Baltimore Transportation Program (TIP) funding request for FY 2023 to FY 2026

of which are contained in the FY 2023-2026 Baltimore City TIP. Prior appropriations combined with projected Highway User Revenue, MDOT County Transportation Revenue Bond funds, and The FY 2023-2028 Six-year Capital Improvement Program was approved by the Baltimore City Planning Commission on March 17, 2022. The Board of Finance review and approval is projected to occur on April 25, 2022. The capital budget for FY 2023-2028 provides sufficient local matching funds for federal-funded transportation-related projects, as well as for local projects, all private or grant funds will be sufficient to cover Baltimore City's matching share for federal aid requested through the Baltimore Metropolitan Council

Corren Johnson@baltimorecity.gov should you have any questions or concerns regarding the Director, Deputy Johnson, Corren contact 2 information provided herein. free feel Please

Respectfully,

Steve Sharkey

Seenen Danker

Director

Bimal Devkota, Chief of Transportation Engineering & Construction, BCDOT Theo Ngongang, Deputy Director, BCDOT Corren Johnson, Deputy Director, BCDOT Adrea Turner, Chief of Staff, BCDOT Cc



D'Andrea L. Walker Acting Director of Transportation

JOHN A. OLSZEWSKI, JR. County Everative April 27, 2022

Mr. Todd Lang, Director Transportation Planning Baltimore Metropolitan Council 1500 Whetstone Way, Suite 300 Baltimore, MD 21230 Re: 2023-2026 Transportation Improvement Program Baltimore County Financial Commitment

Dear Mr. Todd Lang:

Baltimore County's portion of the 2023-2026 Transportation Improvement Program (TIP) constitute the local matching funds for the County's TIP projects. A summary of the approved is financially feasible. Baltimore County General Obligation Bonds and General Funds operating budget and sources of revenue can be found on the County's website at: https://www.baltimorecountymd.gov/departments/executive/budgetmossage/BudgetMossageBookFinalF Y23.pdf As stated on the website, the General Obligation Bonds are backed by the Debt Service category and General Funds are included in the Capital-Pay-As-You-Go category

Should you have any questions please contact Ms. Angeliea Daniel of our Transportation Bureau at telephone 410-887-3554 or via email at adamiel@baltimorecountymd.gov.

Sincerely,

D'Andrea L. Walker

D'Andrea L. Walker, Director Department of Public Works

Lynda D. Eisenberg, AICP Director Department of Planning

410-386-5145, fax 410-386-2836 Toll-free 1-888-302-8978 MD Relay service 7-1-1/800-735-2258



Carroll County Government 225 North Center Street Westminster, Maryland 21157 email: ccplanning@carrollcountymd.gov

March 21, 2022

Todd Lang, Director of Transportation Planning Baltimore Metropolitan Council Offices at McHenry Row 1500 Whetstone Way, Suite 300 Baltimore, MD 21230 Letter of Financial Commitment for the FY 2023-2026 Transportation Improvement Program (TIP)

Dear Mr. Lang,

Carroll County's list of projects for the FY 2023-2026 TIP comprises ten (10) projects to culvert projects, including the bridge inspection program, are included as capital projects in both the adopted FY 2022-2027 and current recommended FY 2023-2028 CIP. The additional three (3) are in the current recommended FY 2023-2028 CIP. The other remaining project, Babylon inspection program for County-owned and maintained structures. Six of the of the bridge and Road bridge over Silver Run, is an "Active Capital Project[s] with Prior Appropriation[s]". replace or rehabilitate County-maintained bridges, culverts and roads as well as a bridge

the TIP process. If you need additional information, please contact Christopher Letnaunchyn at It is my understanding that this letter satisfies the financial commitment requirement of (410) 386-2169 (eletnaunchyn@carrolleountymd.gov).

Sincerely,

Lynda D. Eisenberg, Director Department of Planning

Jeff Castonguay, Director, Department of Public Works
Doug Brown, Deputy Director, Department of Public Works
Chris Letnaunchyn, Chief, Bureau, Bureau of Engineering
Clare Stewart, Comprehensive Planner, Department of Planning

3

DEPARTMENT OF PLANNING
Planning for success in Carroll County



JENNY B. JARKOWSKI

April 7, 2022

Todd Lang
Director, Transportation Division
Baltimore Metropolitan Council
Offices @ McHenry Row
1500 Whetstone Way, Suite 300
Baltimore, Maryland 21230

RE: Harford County's 2023-2026 Transportation Improvement Program

Dear Mr. Lang:

This letter provides documentation to satisfy the "Statement of Financial Reasonableness" requirement of the FY 2023-2026 Transportation Improvement Program. Harford County's submittal for the Baltimore region's Transportation Improvement Program includes bridge rehabilitation and replacement projects. Please note that all transit projects will be submitted on behalf of Harford County by the Maryland Transit Administration.

Conformity Qualification

impact regional emissions or require a local carbon monoxide impact analysis. The bridge projects are preservation projects, consisting of structural and safety-related improvements. Most of the bridge projects improve the existing span and improve road alignment; two projects involve modifying single-lane bridges to allow for two-way traffic. Allowing vehicles to travel across these Harford County recommends that all projects qualify as air quality conformity projects and do not bridges from either side without waiting eliminates idling and reduces carbon monoxide emissions.

Priority Statement

year basis. If more than one project is submitted for funding in the same year, each project has the Harford County requests that the projects listed in the Transportation Improvement Program be prioritized by the year in which the funding is requested. The priority ranking will be on a year-tosame priority.

Todd Lang Baltimore Metropolitan Council April 5, 2022 Page 2

Financial Reasonableness

All projects in the Transportation Improvement Program require a match from Harford County. The Capital Budget under Highway Capital Projects. Other traditional funding sources for land acquisition, engineering and construction of Bridge Replacement and Restoration projects in the match for the projects comes from funds already approved in the Fiscal Year 2022 Harford County Harford County Capital Budget includes the Highway General Fund Revenue and Future County Bonds and/or Transportation Revenue Sharing funding sources. If you have any questions or need additional information, please contact Alex Rawls, (410) 638-3103, extension 1372.

Sincerely,

erny B. Jankowski,

Director of Planning and Zoning

AR/jef

000

Joel Gallihue, Long-Range Planning Chief, Department of Planning and Zoning Alex Rawls, Transportation Planner, Department of Planning and Zoning David Culver, Deputy Director, Department of Planning and Zoning The Honorable Barry Glassman, Harford County Executive Joseph J. Siemek, Director, Department of Public Works Gary Blazinsky, Administrator, Harford LINK



Howard County Office of Transportation

3430 Court House Drive Ellicott City, Maryland 21043 # 410-313-0702

Bruce Gartner, Administrator

bgartner/@howardcountymd.gov FAX 410-313-1655 TDD 410-313-2323

March 21, 2022

Mr. Todd Lang
Director of Transportation Planning
Baltimore Metropolitan Council Office @ MeHenry Row
1500 Whetstone way, Suite 300
Baltimore, MD 21230

Dear Mr. Lang.

This letter provides documentation to satisfy the financial reasonableness requirement of the Transportation Improvement Program (TIP) process.

Howard County's project submissions for the FY 2023-2026 TIP are for multiple Bridge Repair and Deck Replacement project and regionally significant projects throughout the county.

The Regionally Significant Projects include:

- Route 29 Broken Land Parkway interchange and North South Connector Road (CO-319)
- Snowden River Parkway widening from Broken Land Parkway to Oakland Mills Road (J-4222)

The County has committed adequate matching funds in the form of bonds and local revenues to match state and federal funding commitments, including projects Howard County will fund independently.

The anticipated availability of these local matching funds is documented in the:

- Howard County Spending Affordability Advisory Committee Report, Fiscal Year 2023
- Project Pages from Howard County Proposed Capital Budget for Fiscal Year 2023.
- CB70-2016 and CR105-2016, approving creation of a Development District in Downtown Columbia as a special taxing district for the development of public improvements.

The pages from the Howard County capital budget are from the proposed capital budget and as of March 21, 2023, the county is in the process of finalizing this document. We will monitor the capital budget projects related to our TIP submissions and if there are any material changes, we will provide an update to BMC. These documents will be provided via electronic mail correspondence for you review. If you have any questions, please contact David Cookson at (410) 313-3842 or (202) 812-1300.

Sincorely,



Bruce Gartner, Administrator

Amy Gowan, Planning Director Howard County Department of Planning and Zoning Tom Meunier, Director, Howard County Department of Public Works David Cookson, Planning Manager, Howard Office of Transportation Lonnie Robbins, Chief Administrative Officer Sameer Sidh, Chief of Staff

APPENDIX C

SELF-CERTIFICATION

BALTIMORE METROPOLITAN PLANNING ORGANIZATION

BALTIMORE REGIONAL TRANSPORTATION BOARD RESOLUTION #23-3

APPROVING THE SELF-CERTIFICATION REVIEW OF THE BALTIMORE REGIONAL TRANSPORTATION BOARD

Metropolitan Planning Organization (MPO) for the Baltimore region, encompassing the Baltimore Urbanized Area, and includes official representatives of the cities of Annapolis and Baltimore; the counties of Anne Arundel, Baltimore, Carroll, Harford, Howard, and Queen Anne's; and representatives of the Maryland Departments of Transportation, the Environment, Planning, the WHEREAS, the Baltimore Regional Transportation Board (BRTB) is the designated Maryland Transit Administration, as well as Annapolis Transit; and

WHEREAS, the Metropolitan Transportation Planning Final Rule was jointly issued by the Federal Highway Administration (FHWA) and the Federal Transit Administration (FTA) on May 27, 2016 and requires that the MPO shall annually certify to the FHWA and the FTA that the planning process is addressing the major issues facing the metropolitan area and is being conducted in accordance with all applicable requirements as listed below; and WHEREAS, §450.336 of the Metropolitan Planning Rule directs all Transportation Management Areas, meaning urbanized areas with a population of 200,000 or more, concurrent with the submittal of the proposed Transportation Improvement Program to the FHWA and the FTA as part of the Statewide Transportation Improvement Program approval, to certify that the metropolitan transportation planning process is being carried out by the State and the MPO in accordance with all applicable requirements (see Attachment 1) including:

- 23 U.S.C. 134, 49 U.S.C. Section 5303 and 23 U.S.C. 450 Subpart 336 (Metropolitan Planning);
- In nonattainment and maintenance areas, Sections 174 and 176 (c) and (d) of the Clean Air Act, as amended (42 U.S.C. 7504, 7506 (c) and (d)) and 40 CFR part 93 (Conformity Determination); 8
- Title VI of the Civil Rights Act of 1964, as amended (42 U.S.C. 2000d-1) and 49 CFR part 21 (Nondiscrimination-Civil Rights); 3
- national origin, sex, or age in employment or business opportunity (Nondiscrimination-49 U.S.C. Section 5332 prohibiting discrimination on the basis of race, color, creed, 7
- Section 1101(b) of the Fixing America's Surface Transportation Act, known as FAST, (Public Law 114:357) and 49 CFR part 26 regarding the involvement of disadvantaged business enterprises in U.S. DOT-funded projects (DBE); 100
- program on Federal and Federal aid highway construction contracts (Equal Employment 23 CFR part 230, regarding the implementation of an equal employment opportunity 6
- The provisions of the Americans with Disabilities Act of 1990 (42 U.S.C. 12101 et seq.) and 49 CFR parts 27, 37, and 38 (Nondiscrimination-ADA); 2

- The Older Americans Act, as amended (42 U.S.C. 6101) prohibiting discrimination on the basis of age in programs or activities receiving Federal financial assistance (Nondiscrimination-Aging), 8
- Section 324 of Title 23 U.S.C. regarding the prohibition of discrimination based on gender (Nondiscrimination-Gender); and 6
 - Section 504 of the Rehabilitation Act of 1973 (29 U.S.C. 794) and 49 CFR part 27 regarding discrimination against individuals with disabilities (Nondiscrimination-Disabilities); and 6

NOW, THEREFORE, BE IT RESOLVED the Baltimore Regional Transportation Board has reviewed and documented that the transportation planning process is addressing the major issues in the Baltimore metropolitan planning area and is being conducted in accordance with all the applicable federal requirements.

Metropolitan Planning Organization for the Baltimore region, approved the aforementioned resolution at its August 23, 2022 meeting. WE HEREBY CERTIFY that the Baltimore Regional Transportation Board,

8-23-22

Date

Sam Snead, Chair Baltimore Regional Transportation Board

Jim Ports, Secretary

Maryland Department of Transportation

r.

BALTIMORE REGIONAL TRANSPORTATION BOARD 2022 SELF CERTIFICATION OF THE REGIONAL PLANNING PROCESS

BACKGROUND

Baltimore Regional Transportation Board

Under the Fixing America's Surface Transportation Act, known as FAST, every urbanized area in the U.S. with a population greater than 50,000 is required to have a metropolitan planning organization (MPO). The functions of the MPO include:

- coordinating federal funding for transportation,
- conducting transportation planning in cooperation with the federal government, state agencies, and the operators of publicly owned transit services,
- ensuring that transportation expenditures are based on a continuing, cooperative, and comprehensive (3-C) planning process, and
 - providing reasonable opportunity for input from the public and interested parties

The Baltimore Regional Transportation Board (BRTB) is the federally designated MPO for the Baltimore region. The BRTB includes official representatives of the cities of Annapolis and the Maryland Departments of Transportation, the Environment, and Planning; the Maryland Transit Administration; and Annapolis Transit. The BRTB certifies that the Baltimore region metropolitan transportation planning process complies with applicable requirements, noted in the resolution, to Baltimore; the counties of Anne Arundel, Baltimore, Carroll, Harford, Howard, and Queen Anne's; meet the requirements of 23 USC 134 and 23 CFR 450.336. This is evidenced by the summaries

Transportation through the Federal Highway Administration (FHWA) Maryland Division Office, the Federal Transit Administration (FTA) Region 3 Office, the Maryland Department of Transportation Metropolitan planning in the Baltimore region is coordinated closely with the U.S. Department of (MDOT), member jurisdictions, locally operated transit service providers, and the public

Baltimore Metropolitan Council

transportation planners and engineers, traffic modelers, demographers, urban designers, GIS the BMC provides staff to assist the BRTB and its advisory committees. These staff include The Baltimore Metropolitan Council (BMC) serves as the host agency of the BRTB. In this capacity, specialists, and other planning professionals. The BMC staff develops the regional transportation plans and programs for the BRTB. The staff also supports transportation planning for the region by providing demographic and economic analyses, travel demand modeling, air quality modeling, environmental coordination, and GIS services. Another BMC staff responsibility is maintaining a database of building permits issued The Maryland Department of Transportation has a standing Memorandum of Understanding (MOU) with the BMC that delineates responsibilities in support of the regional transportation planning process. This agreement, initiated in 1992 with the re-designation of the BRTB and reauthorized in 2004 and amended in 2014 and 2020, stipulates that MDOT will apply for federal transportation planning grants from both FHWA and FTA to support the UPWP as well as provide a portion of the nonfederal matching funds required. The 2020 update to the MOU incorporates recent changes in federal transportation law and added Queen Anne's County as a voting member of the BRTB. In addition, MDOT formally represents all State-affiliated transportation modes and authorities on the BRTB.

coordinating regional emergency preparedness activities), Reservoir Watershed Protection These include the Baltimore Urban Area Homeland Security Work Group (responsible for The BMC also serves as the host agency for other important regional functions and programs. Committee, and Regional Cooperative Purchasing Committee.

BRTB Subcommittees and Advisory Groups

general public. The work of the committees also aids the BRTB as it works to ensure that transportation planning is integrated into the region's efforts to address economic development receive feedback and recommendations, and engage professionals in related fields and the Several committees, subcommittees, and groups advise the BRTB in specific technical and policy areas. Through these committees, the BRTB is able to learn more about specific areas of interest, and quality of life issues.

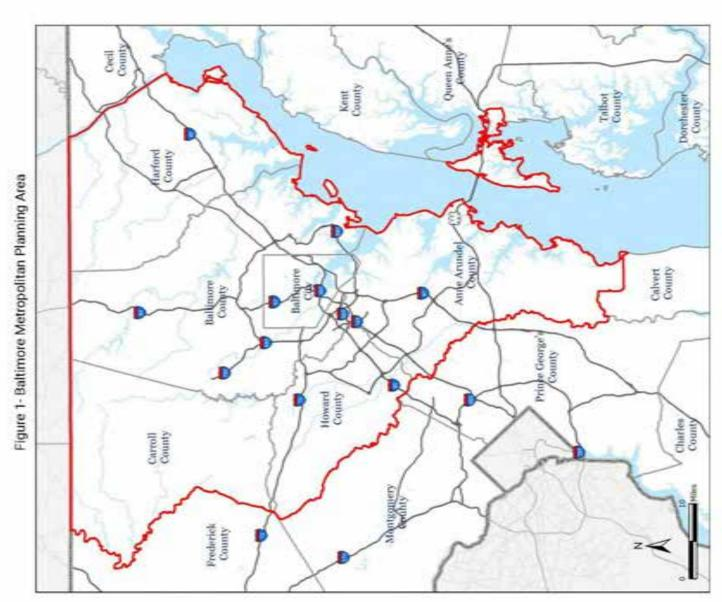
Current BRTB subcommittees and advisory groups include:

- Executive Committee
- Bicycle and Pedestrian Advisory Group
- Budget Subcommittee
- Congestion Management Process Committee
- Cooperative Forecasting Group
- Freight Movement Task Force
- Interagency Consultation Group
- Safety Committee
- Technical Committee
- Traffic Incident Management for the Baltimore Region
- Traffic Signal Subcommittee
- Transportation & Public Works Subcommittee

Baltimore Region Urbanized Area

On June 27, 2013 the BRTB adopted a new urbanized area boundary for the Baltimore region.

At a minimum, a Metropolitan Planning Area (MPA) must cover the urbanized area and contiguous geographic areas likely to become urbanized within the next 20 years. The Baltimore MPA consists of Baltimore City, all of Anne Arundel, Baltimore, Carroll, Harford, and Howard countles; and a portion of Queen Anne's County (see Figure 1 for the geographic location of each participating local jurisdiction).



The MPA is part of the 2010 U.S. Census Bureau's Baltimore – Columbia – Towson Metropolitan Statistical Area (MSA), containing the Baltimore Urbanized Area, the Aberdeen – Bel Air South – Bel Air North Urbanized Area, and the Westminster – Eldersburg Urbanized area. Also included within the Baltimore region are 13 smaller incorporated municipalities.

TRANSPORTATION PLANNING PROCESS

Federal Planning Factors
The FAST Act and federal regulations (23 CFR 450.306) stipulate that the metropolitan transportation planning process incorporate ten specific factors reflecting sound planning principles. These factors are to be explicitly considered, analyzed as appropriate, and reflected in each MPO's planning products (including the LRTP and TIP). These 10 factors are:

- Support the economic vitality of the metropolitan area, especially by enabling global competitiveness, productivity, and efficiency.
 - increase the safety of the transportation system for motorized and non-motorized users. cvi
- increase the security of the transportation system for motorized and non-motorized users 3
- increase accessibility and mobility of people and freight.

4

- ife, and promote consistency between transportation improvements and state and local Protect and enhance the environment, promote energy conservation, improve the quality of planned growth and economic development patterns.
- Enhance the integration and connectivity of the transportation system, across and between modes, for people and freight. ø
- Promote efficient system management and operation
- Emphasize preservation of the existing transportation system.

œ,

- Improve the resiliency and reliability of the transportation system and reduce or mitigate stormwater impacts of surface transportation; and
- Enhance travel and tourism.

Regional Transportation Goals

To address the federal planning factors and advance regional and local priorities, the BRTB established a set of regional goals for the surface transportation system. These goals were updated in FY 2022 to support the LRTP process:

- Improve Accessibility Identify and support multimodal options and systems that promote equity, are resilient and sustainable, and enable all individuals to reach their destinations safely and seamlessly.
- Increase Mobility Help people and freight to move reliably, equitably, efficiently, and
- Improve System Safety Reduce the number of crashes, injuries, and fatalities experienced by all users of the transportation system toward meeting Zero Deaths Maryland
- improve and Maintain the Existing Infrastructure Improve the conditions of existing transportation facilities; systematically maintain and replace transportation assets as
- Implement Environmentally Responsible Transportation Solutions Pass on to future generations the healthiest natural and human environment possible
- improve System Security Provide a secure traveling environment for everyone; improve the region's ability to respond to natural and human-caused disasters.
- Promote Prosperity and Economic Opportunity Support the vitality of communities and businesses, opportunities for workers, and the movement of goods and services within and

- Foster Participation and Cooperation among All Stakeholders Enable all interested and affected parties to participate and cooperate to find workable solutions .
- Promote Informed Decision Making Ensure that adopted transportation policies and performance measures guide the regional decision making process.

FHWA Performance Management Measures / National Goals

The Infrastructure Investment and Jobs Act's (IIJA) and previous legislation, known as Moving Ahead for Progress in the 21st Century, or MAP-21, placed a major emphasis on managing and measuring the performance of the surface transportation system. The ILJA maintains this commitment. The national Federal Aid Highway Program performance goals established by Congress for highway systems are:

- Safety Achieve a significant reduction in traffic fatalities and serious injuries on all public
- Infrastructure Condition Maintain the highway infrastructure asset system in a state of good repair
- Congestion Reduction Achieve a significant reduction in congestion on the National Highway System
- System Reliability Improve the efficiency of the surface transportation system
- Improve the national freight network, strengthen the ability of rural communities to access national and international trade markets, and support regional economic development And Economic Vitality Freight Movement
- Environmental Sustainability Enhance the performance of the transportation system while protecting/enhancing the natural environment
- Reduced Project Delivery Delays Reduce project costs, promote jobs and the economy, and expedite the movement of people and goods by accelerating project completion through eliminating delays in the project development and delivery process, including educing regulatory burdens and improving agencies' work practices

FTA Performance Management Measures / National Standards

MAP-21 also required the FTA to develop a National Transit Safety Plan and to issue minimum safety performance standards for public transportation vehicles used in revenue operations. The FAST Act continues this requirement. Each recipient of Section 5307 or Section 5311 funds is required to certify that it has a Transit Agency Safety Plan that conforms to the national plan. In addition, the FTA is required to develop standards for a Safety Certification Training Program, and each fund recipient must have a safety training program consistent with the national standards. The FTA also is required to establish a National Transit Asset Management (TAM) System. All recipients and sub-recipients of FTA funds must develop a TAM Plan. As part of the national TAM system, the FTA is required to define "Transit State of Good Repair" and establish standards for measuring the condition of the capital assets of fund recipients.

BRTB Performance Management Measures and Targets

coordinated with MDOT SHA and MDOT MTA to develop performance measures and targets. Consistent with the federal legislation's emphasis on performance-based planning, the BRTB

These will enable the BRTB to monitor and evaluate, over time, the performance of the region's transportation system relative to the regional goals. The BRTB coordinated with the State and public transportation providers to adopt regional performance targets. In some cases, the BRTB adopted the statewide targets, and in other cases the BRTB adopted different regional targets to reflect regional concerns, per the process described in federal regulations. The BRTB has adopted all 25 of the federally mandated performance measures and targets. These include:

- exceeded their Useful Life Benchmarks (ULBs), (2) percentage of revenue vehicles within asset class that have either met or exceeded their ULBs, (3) with respect to infrastructure (rail fixed-guideway, track, signals, systems): percentage of track segments Four transit asset management measures and targets (adopted in June 2017 and updated with performance restrictions, and (4) percentage of facilities within an asset class rated in February 2019); (1) percentage of non-revenue service vehicles that have either met or below condition 3 on the TERM scale
- reportable fatalities and the rate per total vehicle revenue miles (VRM) by mode, (2) the total number of reportable injuries and the rate per total VRM by mode, (3) the total number of reportable safety events and the rate per total VRM by mode, and (4) the mean distance Four transit safety measures and targets (adopted in January 2021); (1) the number of between major mechanical failures by mode
- 2022): (1) number of fatalities, (2) rate of fatalities per 100 million VMT, (3) number of Five highway safety measures and targets (adopted each January from 2018 through serious injuries, (4) rate of serious injuries per 100 million VMT, and (5) number of nonmotorized fatalities and serious injuries - pedestrian and bicycle .
- Two system performance measures and targets to assess traffic congestion (unified MDOT/BRTB targets for the urbanized area; adopted in May 2018 and updated in October 2020): (1) annual hours of peak-hour excessive delay per capita (PHED measure) and (2) percentage of non-SOV (single-occupancy vehicle) travel
- with CMAQ funding) (adopted in June 2018 and updated in October 2020); total 2-year and One measure and target to assess on-road mobile source emissions (applies to projects 4-year cumulative reported emissions reductions of each criteria pollutant and applicable region is in nonattainment with respect to 8-hour ozone. The applicable pollutants for precursors for which the area is designated nonattainment or maintenance. hour ozone are Volatile Organic Compounds and nitrogen oxides.
- poor condition, (3) percentage of NHS non-interstate pavement in good state/local, and (4) percentage of NHS non-interstate pavement in poor percentage of NHS interstate pavement in good condition, (2) percentage of NHS interstate Four measures and targets to assess pavernent condition (adopted in October 2018): (1) pavement in poor condition,
- percentage of NHS bridges by deck area classified as in good condition and (2) percentage Two measures and targets to assess bridge condition (adopted in October 2018): of NHS bridges by deck area classified as in poor condition

- Two measures and targets to assess performance of the NHS under the National Highway Performance Program (expressed as Level of Travel Time Reliability (LOTTR)) (adopted in October 2018): (1) percentage of person-miles traveled on the interstate system that are reliable (interstate Travel Time Reliability measure) and (2) percentage of person-miles traveled on the non-interstate NHS that are reliable (non-interstate NHS Travel Time
- October 2018): ratio of interstate system mileage indicating reliable truck travel times One measure and target to assess freight movement on the interstate system (adopted in (Truck Travel Time Reliability Index - TTTR)

Chapter 5 of Mazimize2045 provides additional information on these adopted performance measures and targets. BMC will continue to work with MDOT SHA and MDOT MTA to update performance targets in for gathering data for performance measures. All of the measures and targets will be used to guide the Maryland Department of Transportation and the BRTB in carrying out the requirements of the applicable accordance with federal requirements and to refine the processes FHWA and FTA laws and regulations.

AIR QUALITY CONFORMITY

section 134 of title 23, shall give its approval to any project, program or plan which does not conform to an implementation plan approved or promulgated under section 7410 of this title." The Intermodal Surface Transportation Efficiency Act of 1991 included provisions responsive to the connection. Provisions governing air quality-related transportation planning are incorporated in a According to 42 U.S.C. 7506 (c)(1): "No metropolitan planning organization designated under mandates of the CAA. Subsequent implementing regulations have maintained this strong number of metropolitan planning regulations. The region's air quality State Implementation Plan (SIP) is prepared by the Maryland Department of the Environment (MDE). The SIP must demonstrate how a state will attain and/or maintain national ambient air quality standards (NAAQS) established by the U.S. Environmental Protection Agency (EPA). The EPA sets the NAAQS for certain air pollutants, called "criteria pollutants," to protect public health. The EPA then determines the areas of the country that do not meet the NAAQS. For each MPO, "conformity" means that the programs and projects in its regional transportation plans will not cause new air quality violations, worsen existing violations, or delay imely attainment of the NAAQS.

2015 8-hour ozone NAAQS, On April 13, 2022, EPA posted a proposed rule in the Federal Register proposing to determine the Baltimore region failed to attain the 2015 ozone standard by the attainment date of August 3, 2021, with a design value of 72 ppb. The effect of falling to attain by The Baltimore region is currently designated by EPA as a "nonattainment" area for the 2008 and the attainment date is that the Baltimore region will be reclassified to "moderate" nonattainment upon the effective date of the final reclassification notice.

These include formal agreements to address air quality planning requirements, requirements for setting metropolitan planning area boundaries, interagency coordination, transportation plan For MPOs that are declared to be air quality nonattainment or maintenance areas, there are many special requirements in addition to the basic requirements for a metropolitan planning process.

content and updates, requirements for a congestion management process, public meeting requirements, and conformity determinations on the regional transportation plans and programs.

CONSULTATION WITH STAKEHOLDERS AND THE PUBLIC

The FAST Act requires MPOs to consult with state and local officials, transit operators, and the public when conducting transportation planning. As did its predecessor legislation, the FAST Act emphasizes the broadening of public participation to include stakeholders who have traditionally been involved in providing input to transportation decisions in ensuring full and effective participation by the public and other interested parties, the BRTB adheres to the following guiding principles:

- Public involvement is an important element of a high quality transportation planning process, not a simple "add on" to meet federal requirements.
- lives are critically affected by how they are able to get to work, home, school, stores, and Effective transportation planning must include the participation of those whose everyday
- It is essential to ask for public participation, not just wait for it. It is essential to respect and seriously consider input that is received, not just collect it.
- Informing and educating the public about transportation planning issues and the transportation planning process is key to obtaining good quality public input.
- Additional emphasis should be placed on involving persons and groups typically underrepresented in transportation planning or with special transportation needs, including lowincome, minority, elderly, and disabled populations

Other Examples of the BRTB's Commitment to Public Involvement

All meetings of the BRTB, its subcommittees and advisory groups are open to the public. The BMC website includes minutes of past BRTB and committee meetings; agendas for upcoming meetings; documents distributed for public review; and publications.

Other features of the public involvement program include:

- in early 2021, BMC signed a three year contract with publicingut.com to provide new ways for the public to engage in the process, including custom emails for each project, voicemail messaging, the opportunity to text comments or complete surveys, and more
- notification of new comment periods and events posted on BMC website (over 6,500 followers on social media; emails to nearly 5,000 interested parties and a mailing list of over 2,000 for B'more Involved)
- publication of B'more Involved e-newsletter, distributed to over 2,100 subscribers and cross posted on Facebook and Twitter
- in mid-2022, staff recruited over 50 people to serve on a virtual group called Transportation CORE (Community Outreach and Regional Engagement)

TITLE VI / ENVIRONMENTAL JUSTICE / LIMITED ENGLISH PROFICIENCY

engagement for stakeholder organizations, interested parties and citizens in order to conduct a cooperative, comprehensive and continuing (3C) transportation planning process. Moreover, as a sub-recipient of federal financial assistance via MDOT, the BRTB is required to be compliant with BRTB is required to convene its members and provide opportunities for Title VI of the Civil Rights Act of 1964 As an MPO, the

In particular, Title VI of the Civil Rights Act of 1964 provides that no person in the United States shall, on the grounds of race, color or national origin be excluded from participation in, be denied the benefits of, or be otherwise subjected to discrimination under any program or activity receiving federal financial assistance.

definition of the term "programs or activities" to include all programs or activities of federal aid recipients, sub-recipients, and contractors, whether such programs and activities are federally The Civil Rights Restoration Act of 1987 broadened the coverage of Title VI by expanding assisted or not in accordance with Title VI, the BRTB must submit a signed assurance to the United States Department of Transportation that it will not discriminate in the administration of its programs and activities. And it must document its compliance with Title VI in accordance with Federal Transit Administration (FTA) Circular C4702.1B: Title VI Requirements and Guidelines for Federal Transit Administration Recipients (2012). This circular placed a renewed emphasis on Title VI in the transportation planning process. On May 25, 2019, the Baltimore Regional Transportation Board approved, via BRTB Resolution #19-22, its Title VI Program. An annual report was presented on May 25, 2021 via BRTB Resolution #21- Documentation of the program details how the BRTB meets the requirements of the aforementioned authorities—in particular the requirements set forth in FTA Circular C4702.1—in the MPO planning process for the Baltimore region. Recent updates include:

- Over the past year, no Title VI complaints have been filed.
- Staff continue to work to increase knowledge and understanding of Title VI, environmental justice, and equity through an internal equity working group to share information, discuss emerging issues, and collaborate on ways in which we can apply an equity lens to the work of the BMC and BRTB. Staff also participate in a national MPO Equity Working Group.
- 26.2 percent for FY 2023. The mailing list of DBE firms is also being updated so that For the DBE program, staff have reviewed past participation and established the goal of qualified firms can receive RFP notices
- Management, in conjunction with the staff Equity Working Group, developed an RFP for a review of equity best practices and action steps staff and the BRTB can take to address The BRTB will also do a study on Fees, Fares, and Fines and equity in the region.

Environmental Justice

Environmental Justice seeks to ensure that the benefits and burdens of transportation investments are shared as equitably as possible among all affected communities.

Executive Order 12898, "Federal Actions to Address Environmental Justice in Minority and Low addresses this issue. This Executive Order and its accompanying memorandum reinforce the requirements of Title VI that focus federal attention on environmental and human health conditions in minority and low-income communities. Income Populations,"

Limited English Proficiency Plan

In accordance with "U.S. Department of Transportation Policy Guidance Concerning Recipients' Responsibilities to Limited English Proficiency Persons," BMC staff conducted a four-factor analysis to determine the "reasonable steps" the BRTB must take to ensure meaningful access to information and services it provides. Based on the current low levels of residents with LEP in the Baltimore region and their limited interaction with the BRTB, full translation of all BRTB Plans and Programs is not required at this time. However, in order to engage the diverse population in the region, the BRTB is committed to providing appropriate language assistance to the LEP population. The following information outlines key actions:

- Public Participation Plan, Limited English Proficiency Plan, Title VI Policy and Complaint BMC staff prepared an Executive Summary in Spanish for the following key documents: long-range transportation plan (draft and final), short-range transportation program (final), Form, and the "About the BRTB" brochure.
- the BRTB will provide limited oral language services to Spanish speaking LEP individuals.
- BMC staff will review the data on which this plan is based at least every four years.
- as a recipient of federal financial assistance, the BRTB has adopted a Title VI complaint procedure

In May 2019, the BRTB approved the 2019 Limited English Proficiency Plan for the Baltimore region (Resolution #19-23)

REGIONAL TRANSPORTATION PLANNING - REQUIRED DOCUMENTS

The FAST Act requires that MPOs produce three documents:

- Unified Planning Work Program (UPWP)
- Long-Range Transportation Plan (LRTP)
- Transportation Improvement Program (TIP), a short-range transportation program

Unified Planning Work Program - UPWP

The UPWP is the basis for the work scope for transportation planning in the Baltimore region. Every two years, the MPO begins developing the program in November and FHWA/FTA approves it by June. The BRTB approved the FY 2022 - 2023 UPWP in April 2021 and then updated the budget for FY 2023 in April 2022 The UPWP identifies the planning activities with supporting budget to be undertaken by the agencies participating in the BRTB's metropolitan planning process during the program year. The UPWP also serves as the project-level budget for planning tasks funded by the FHWA and FTA. In addition, the UPWP supports the BRTB's priorities. The total funding proposed for FY 2023 transportation planning activities for the Baltimore region, including several new focus areas to address regional issues and concerns, is \$9,111,000.

operators and other local agencies responsible for carrying out transportation and related planning The development of the UPWP is a joint responsibility of the BRTB and MDOT. The public transit activities also assist in the development and approval of the UPWP through their participation on the Technical Committee. Additionally, there is a voting transit representative on the BRTB The BRTB has been timely in its submittal of the draft and final report for approval. The BRTB produces monthly reports for each planning grant. These reports document staff salary, planning consultant, and other expenditures.

Transportation Plans – LRTP and TIP

The LRTP provides information on the region's transportation-related goals and policies as well as factors that will affect the operation of the socioeconomic, environmental, and other

transportation system over the next 20-25 years. The document includes a list of major federally funded capital projects planned for this period, their estimated year-of- expenditure costs, and the revenues reasonably expected to be available to fund the projects. The LRTP is updated every four The TIP is a 4-year listing of all federally funded transportation projects, generally updated every year. The TIP serves as the programming element of the LRTP, showing those projects with committed funds and established schedules. The TIP includes a listing of projects for which federal funds have been obligated in the preceding year. This list is compiled annually and oublished online Both the LRTP and the TIP are required by law to be fiscally constrained. In the case of the LRTP, this means projecting the amount of funding the region reasonably anticipates will be available over the next 20-25 years. The total estimated cost of the projects and programs in the LRTP construction) is being covered and (2) realistic implementation schedules based on when these cannot exceed the projected funding. For the TIP, this means providing (1) budgets showing committed funding for whichever project phase (planning, engineering, right of way acquisition, or committed funds will be available.

Long-Range Transportation Plan

Plan, in July 2019. Federal agency approval followed in August 2019. The Executive Summary is The BRTB adopted the current LRTP, titled Maximize2045: A Performance-Based Transportation available in Spanish. The next LRTP, Resilience 2050: Adapting to the Challenges of Tomorrow, is development and is anticipated to be presented to the BRTB in July 2023.

Regional Goals, Strategies, and Performance Measures/Targets

As part of the development of Maximize 2045, the BRTB adopted broad regional goals, specific implementation strategies, regional performance measures, and regional performance targets to system performance more effectively. This in turn will enable the BRTB to respond to trends comply with federal requirements. These efforts will enable the region to monitor and evaluate indicating specific areas that may merit additional attention. The BRTB adopted updated regional goals and strategies in November 2021 in preparation for the LRTP, Resilience 2050. The goals and strategies released for public comment were BRTB recorded a presentation summarizing the goals and strategies. BMC staff also presented the goals and strategies to six different BRTB subcommittees throughout September 2021. More similar to those from Maximize2045. The public comment period included multiple ways to comment by email, voicernail, text, fax and an online survey. BMC staff and the vice-chair of the than 165 comments were received from more than 30 participants. Staff reviewed all the comments, drafted responses, and drafted revisions to the goals and strategies. These revised goals and strategies were approved by the BRTB in November 2021. Key elements include: upcoming

- The Resilience 2050 goals retain the strategies intended to strengthen planning related to specifically with respect to system redundancy and evacuation routes, and (2) enhance two new planning factors added in the FAST Act: (1) improve resiliency and reliability,
- (e.g., autonomous and connected vehicles, smartphone apps) and shared mobility options Acknowledge the need to consider and promote, where applicable, emerging technologies

(e.g., ride hailing services, micro-transit services, ridesharing) in project planning and programming; and

mproving safety for transit and pedestrians, equity and environmental justice, promoting Revise and add implementation strategies to reflect public comments focusing eliable and timely transit service, and shifting to sustainable modes

Evaluation of Candidate Projects / Fiscal Constraint of Maximize 2045

BMC staff scored the candidate projects submitted by jurisdictions and modal agencies. This scoring applied BRTB-adopted evaluation criteria, based on regional goals and performance measures, to determine the relative technical merits of each candidate project. BMC staff provided the results to the Technical Committee and the BRTB to use as a tool in determining the best mix of major projects and programs to advance regional goals and address transportation needs. in addition, MDOT SHA, MDOT MTA, and the jurisdictions provided 2019 cost estimates for these anticipated revenues provided by MDOT. In this way, Maximize2045 was demonstrated to be projects. BMC staff applied an inflation factor, consistent with MDOT methodology, to these estimates to determine year of expenditure cost estimates. The Technical Committee and BRTB then determined the best mix of projects, ensuring that the YOE estimated costs did not exceed fiscally constrained, in accordance with federal requirements.

Project scoring and cost estimation for Resilience 2050 is in process.

Maximize 2045 Environmental Justice Analysis

analysis for Maximize2045. Staff analyzed these performance measures under two scenarios: (1) as projects in the Maximize2045 Preferred Alternative. Staff analyzed the impacts on EJ and non-Alternative Scenario, which included all projects from the Existing and Committed Scenario as well Based on information received at the September 2018 Environmental Justice workshop, BMC staff looked at additional performance measures related to accessibility and mobility as part of the EJ 2045 Existing and Committed Scenario, which included all projects that are already in progress or that have committed funds and schedules in the 2020-2023 time frame and (2) 2045 Preferred EJ Transportation Analysis Zones (TAZs) for the following measures by both auto and transit:

- average number of jobs accessible
- average number of shopping opportunities accessible
- average commute time
- average travel time for shopping purposes
- average travel time to closest hospital
- percent of population close to a supermarket
- percent of population close to a hospital
- percent of population close to a college or university

The EJ analysis of Maximize2045 showed that the surface transportation investments in the Preferred Alternative should not have disproportionate effects on EJ TAZs.

Maximize2045 Public Outreach and Engagement

Throughout the 2-year process to develop Maximize2045, the BRTB shared information through publishing flyers and e-newsletters as well as through providing links on the BMC website that people could use to follow Maximize2045 on Twitter and Facebook. In addition, the BRTB provided

the public with opportunities to comment on draft goals and implementation strategies, share ideas about critical future trends and possible future conditions, submit project ideas, attend public meetings, and give feedback throughout the process.

jurisdiction and an online virtual meeting to present information and accept input/comments. The BRTB also posted the draft Maximize2045 online along with a map of projects and advertised in day period from May 9 through June 18, 2019. Staff held public open house meetings in each 14 newspapers and online sites. The BRTB addressed public comments in preparing the final The BRTB made the draft Maximize2045 available to the public for review and comment for a 45 version of Maximize2045.

2023 Regional Long-Range Transportation Plan

The BRTB has approved a resolution to adopt the next long-range transportation plan by July 2023 The following activities were completed during FY 2022:

- BMC launched public facing websites for Resilience 2050 on the BMC website and on Public Input. Updates were made throughout the year.
- BMC held a public comment period for the regional goals and strategies (summarized above). The BRTB approved updated goals and strategies for Resilience 2050 in November
- approved the updated project scoring methodology in November 2021. Key updates include: BMC staff reviewed and recommended updates to the project evaluation criteria. The BRTB Shift the amount of points devoted to the existing goals, particularly for transit
 - Add scoring criteria for transit projects where it had previously been absent in the
- allocation for safety can be increased to 10 to reflect its importance as a regional Reduce the points allocated to economic prosperity from 10 to 5 so that the point areas of complete streets accessibility, safety, and security. o
- Clarify definitions and the allocation of points where they had previously been unclear. BMC staff also sought to make the scoring process less subjective by suggesting more quantitative methods focusing on how each project contributes to creating a complete transportation system.
 - Update the scoring criteria to integrate impacts to Environmental Justice
- BMC staff updated the project submittal form to reflect updates to the project scoring agencies and MDOT MTA submitted projects by the deadline, followed by BMC review and methodology. BMC staff held a call for projects from April 4, 2022 - June 15, 2022. Local mapping of candidate projects. .
- Group throughout FY 2022 to develop the data inputs necessary for their Round 10 forecasts. Jurisdictions submitted draft Round 10 forecasts in January 2022, followed by BMC staff presented a resolution on the Round 10 forecasts in July 2022, which was Round 10 Socioeconomic Forecast: BMC staff worked with the Cooperative Forecasting review of the forecasts in February, and development of model inputs in March and April.

- Financial Forecasts: In November 2021, BMC requested an updated financial forecast through 2050 due to the passage of the Infrastructure Investment and Jobs Act. BMC staff infrastructure and their process for predicting future revenues. Kimley-Horn is working to finalizing a tool to forecast local transportation revenues for Resilience 2050 and future continued to communicate with MDOT regarding the updated forecast throughout the remainder of FY 2022. BMC also worked with a consultant team at Kimley-Horn throughout FY 2022 on a local financial forecast. The local financial forecast seeks to identify funds used by local jurisdictions to support operation and system preservation of the roadway
- further public engagement surrounding the LRTP during the development of Resilience 2022 covering a variety of topics including the project scoring methodology, highway safety, freight, transit, and air quality. BMC staff will continue to publish white papers This was intended to break key LRTP topics into more digestible chunks and to encourage 2050. BMC staff created a Public Input website for the white papers in January 2022. In FY 2022, white papers were released and promoted monthly from February 2022 through June throughout the remainder of CY 2022 on topics including active transportation, BMC staff planned and launched a series of white papers covering a variety of LRTP topics demographic trends, and emerging technologies.
- BMC staff updated chapter text and appendices for Resilience 2050 that do not require a ist of candidate projects throughout FY 2022. This included chapters on goals & strategies, lederal requirements, performance based planning and programming, and an appendix effecting the recently updated (2020) Congestion Management Process

Upcoming activities in FY 2023 include:

- Mapping, scoring, and cost estimation for candidate projects in July and August 2022
- Drafting and presenting a proposed preferred alternative to the Technical Committee and BRTB, with approval in fall 2022. This will also include proposed set asides.
- Reviewing and finalizing the financial forecast in summer and fall of 2022
- Finalizing and laying out chapters for Resilience 2050.
- Releasing a draft of Resilience 2050 in spring 2023, followed by a public comment period, response to comments, and preparation of the final Resilience 2050 document.

FY 2022-2025 TIP

The BRTB and its Technical Committee reviewed the projects proposed for the 2023-2026 TIP. This included review by BMC staff for consistency with Maximize2045, MDOT's Consolidated fransportation Program (CTP), the local Transit Development Plans, and adopted local government comprehensive plans. The BRTB also worked with its subcommittees to review the proposed list of projects. Based on results of this review, the proposed projects were selected for

Projects identified in the TIP are funded using current/available revenue sources listed in the state's six-year CTP. The total amount programmed in the 2023-2026 TIP is approximately \$4.26 billion. Federal funds account for \$2.60 billion of this total, with local and state matching accounting for the remaining \$1.66 billion. BMC staff annually reviews the previous year's list of priority projects to determine those projects programmed in MDOT's CTP. Projects must support the LRTP goals before they can be included in the TIP. In addition, capacity projects must come from the approved LRTP and must have been considered in the congestion management process for the region.

FY 2023-2026 TIP Financial Considerations

CTP. The TIP also includes letters of financial reasonableness from agencies and jurisdictions stating that funding has been committed and will be available to apply to the listed projects. Schedules and budgets included in the TIP show the allocation of these current/available funding sources to cover the estimated year of expenditure costs of each phase of each project. In these ways, the TIP demonstrates fiscal constraint as required under the Infrastructure Investment and As noted, the 2023-2026 TIP uses current and available revenue sources listed in the 2022-2027

FY 2022-2025 TIP and Performance-Based Planning and Programming

As required by the IIJA, the 2023-2026 TIP includes a summary of the 25 federally mandated performance measures and targets as well as a discussion of the anticipated impact of investments in the TIP towards their achievement

FY 2023-2026 TIP Public Outreach and Engagement

The public review period for the draft FY 2023-2026 TIP and the associated draft Air Quality Conformity Determination took place from June 29 through August 1, 2022. Goals of this process were to inform the public and encourage feedback, share highlights of proposed TIP projects, and promote an interactive TIP map showing the locations of projects and featuring a tool the public could use to submit comments. Aside from online comment tools, methods through which the public could comment included email, mail, Text, voicemail, and Twitter. Due to the COVID-19 pandemic and the need to refrain from in-person meetings, BMC staff held a virtual public meeting on Tuesday, July 26 from 7:00 to 8:00 p.m. A recording of the virtual meeting was made available on the BMC website.

Air Quality Conformity - Maximize 2045 and FY 2023-2026 TIP

The conformity rule, as it applies to the Baltimore nonattainment area, requires the LRTP and TIP to conform to the motor vehicle emissions budgets established in the SIP. The applicable SIP for the Conformity Determination of the 2023-2026 TIP is the RFP SIP for 8-hour ozone (determined to be adequate in 2016)

the established analysis years of 2025, 2035, and 2045. Therefore, the BRTB, in its capacity as the Metropolitan Planning Organization for the Baltimore region, has concluded that Maximize 2045 and the FY 2023-2026 TIP are found to be in conformity with the requirements of the Clean Air Act The results of the conformity analysis for the Baltimore nonattainment area indicate that the projected mobile source emissions are below the applicable motor vehicle emission budgets for Amendments of 1990 and the relevant sections of the Final Transportation Conformity Regulations

DISADVANTAGED BUSINESS PROGRAM (DBE) / EQUAL EMPLOYMENT OPPORTUNITY

Disadvantaged Business Enterprise (DBE) Program

The BRTB actively seeks to ensure that the planning process gains input and includes participation by minority, disabled, and elderly representatives through committee representation and public participation. In addition, the BRTB seeks to ensure equity through its consultant contracting DBE participation requirements and through equal opportunity employment practices. The BRTB adopted DBE procedures to define clearly the standards for ensuring DBE participation. DBE

The BRTB-approved DBE participation target for FY 2023 is 26.2% (approved through Resolution #22-13). Specifically, the BRTB is using the goal of MDOT as the primary recipient of U.S. Department of Transportation funds located in the same or a substantially similar market as the On Wednesday, October 13, 2021, the BMC's Baltimore Regional Cooperative Purchasing Committee (BRCPC) co-hosted the 12th Annual Meet the Primes event. This virtual procurement outreach event connected small and minority owned businesses (MBE/SBE) to prime contract bidders. The event welcomed over 128 small and minority business participants and 61 exhibitors. Meet the Primes utilized virtual training and presentation sessions to provide information to attendees. Participants reviewed updates in the financial systems for solicitations, submitting bids and obtaining purchase orders for new and existing vendors, as well as hosted discussions for potential vendors to learn about the various business resources, including the BRCPC.

during pre-scheduled one-to-one introductory meetings. These meetings presented opportunities for attendees to present their products and services directly to the procurement officials, buyers Small business representatives also met with select government agencies and prime companies and decision makers who may be interested in their offerings.

Cooperative Purchasing Committee complies with the lead entity's minority business enterprise procedures and goals while still allowing for flexibility for entities that choose to participate in these contracts to increase these goals should their individual minority business enterprise goals Additionally, all cooperative contracting led by participating entities in the Baltimore Regional be higher than what is set by the lead entity.

Equal Employment Opportunity

Employment Opportunity policy, unchanged since the last update of the manual (from March 1, BMC's Equal Employment Opportunity policy is included as Policy Number 101 in the BMC Policy and Procedure Manual (PPM). The new PPM went into effect on July 1, 2016.

BMC will be based on qualifications, abilities, and performance. BMC does not discriminate in employment opportunities or practices on the basis of race, color, religion, sex, national origin, In order to provide equal employment opportunity to all individuals, employment decisions at age, disability, sexual orientation, or any other characteristic protected by law.

BMC will make reasonable accommodations for qualified individuals with known disabilities unless doing so would result in an undue hardship. This policy governs all aspects of employment, including selection, job assignment, compensation, discipline, termination, and access to benefits and training.

AMERICANS WITH DISABILITIES ACT

The BRTB and its subcommittees are fully committed to the spirit and intent of the ADA legislation. To facilitate participation by people with disabilities, the following guidelines and activities apply:

- all public meetings and formal events of the BRTB will be held in facilities that are accessible to persons with disabilities. Additional accommodations will be provided on an as-needed basis.
- all public notices of BRTB events state that accommodations for qualified individuals with disabilities will be provided on request. One-week notice is required for provisions of appropriate auxiliary aids and services.
- all documents available to the public will be provided in alternative formats for qualified individuals with disabilities, upon request
- the BMC website is accessible to, and usable by, individuals with vision impairments.
- the telephone number of the Maryland Relay Service will be included on all agendas and materials for public review of the BRTB.
- a list of resources for auxiliary aids and services has been developed and is maintained
- the new social engagement platform, PublicInput.com offers live transcription as well as transcription on saved recordings

and the best possible planning assumptions, is similar to those used by the MDOT MTA and the Locally Operated Transit Systems (LOTS) in developing fixed-route and on-demand transit services The planning process utilizes the most recent, applicable data from the U.S. Census Bureau to identify possible concentrations of disabled individuals. Such an approach, based on public input across the region.

Other ADA-related Activities

The BMC undertook an ADA Self-Evaluation and the associated Transition Plan. Recognizing the importance of the offices where employees work on a regular basis as well as where public Several areas were noted where improvements needed to be made to maintain a fully compliant space, these adjustments have been completed. The exterior was reviewed by the development meetings are held on a regular basis, the BMC completed a review of the interior of the offices. company and a significant upgrade was completed.

issues through participation in steering committees for bicycle and pedestrian plans and review creating accessible documents, developing effective surveys, using data to enhance services, and BRTB staff participates in trainings and offers assistance and advice on pedestrian accessibility of LRTP and TIP projects for pedestrian accommodations. Staff also completed a class in FY 2022 offered by the National Aging and Disability Transportation Center. Relevant modules covered meeting the needs of your community.

OLDER AMERICANS ACT

continues to monitor aging residents of the Baltimore region to ensure that this segment of the population is served by the transportation system as required by the Older Americans Act, as amended (42 U.S.C. 6101). Information on travel studies related to the needs of the elderly is The BRTB acknowledges that older adults are a growing percentage of the population and posted on the BMC web site: www.baltometro.org.

TRANSPORTATION SERVICES FOR DISABLED PEOPLE AND THE ELDERLY

The BRTB strives to provide transportation options for individuals with disabilities as stated by the Americans with Disabilities Act of 1990 (42 U.S.C. 1210 and 49 CFR parts 27, 37 and 38). There are a number of travel options for people with disabilities, the elderly, and/or others with special

Coordinated Public Transit – Human Services Transportation Plan

the BRTB collaborated with MDOT MTA in developing the Baltimore Area Coordinated Public Transit - Human Services Transportation Plan. The Plan was last updated in December 2019. An update is expected to be prepared later in 2022. This plan met the Fixing America's Surface the Enhanced Mobility of Seniors and Individuals with Disabilities (Section 5310), Job Access and MDOT Maryland Transit Administration (MDOT MTA) is the administrator for these programs, and Transportation (FAST) Act federal planning requirement that projects selected for funding under Reverse Commute (JARC), and Formula Grants for Rural Areas (Section 5311) programs. consults with the BRTB on program implementation. Coordinated Public Transit - Human Services Transportation Plan in December 2019 through Resolution #20-9. approved the Baltimore Area

While the FAST Act has expired and replaced by the Infrastructure Investment and Jobs Act in November 2021, some of the FAST Act funding is still in use within the current program cycles.

MDOTMTA

MobilityLink is a specialized, curb-to-curb shared ride service for service available to people, who station or board or ride a bus or train by themselves. MDOT MTA's Call-a-Ride Service offers program participants same day transportation options through a network of taxi and sedan providers. Under the Senior Rides Program, MDOT MTA awards grants to qualified applicants because of a disability are functionally unable to get to a bus stop, wait unassisted at a stop or statewide to encourage and facilitate the development of volunteer transportation services for low-income and moderate-income seniors.

Nonprofit Providers

Nonprofit providers operate throughout the region, mainly under two MDOT MTA-administered grant programs. Maryland Senior Rides Program offers grants to non-profit organizations to encourage and facilitate the development of volunteer transportation services for low-income to moderate income seniors. FTA's 5310 program, administered by MDOT MTA, provides formula funding to states to assist private nonprofit groups in meeting the transportation needs of older adults and people with disabilities when the transportation service provided is unavailable, insufficient, or inappropriate to meeting these needs.

Annapolis

Annapolis Transit offers low fare service to residents and visitors who are unable to use the regular fixed-route buses, subject to eligibility. The paratransit service area consists of any location within 3/4 of a mile of any fixed-route service operated by Annapolis Transit.

Anne Arundel County

hours. General Paratransit is available to eligible customers who have a disability that prevents them from making some or all of their trips on fixed route services, by offering a shared-ride, origin-to-destination service. The service is provided with lift-equipped vehicles, or it may be provided by an accessible taxi that has been scheduled through the Anne Arundel County Department of Aging Anne Arundel County, Complementary para-transit service is designed to be "comparable to" (similar to) fixed route bus service, operating in the same areas and during the same days and The Anne Arundel County Office of Transportation provides two types of free service throughout and Disabilities office as part of the Taxi Voucher program.

Baltimore City

general purpose, curb-to-curb taxi service for residents who are 60 years of age or older and persons with disabilities. Baltimore City Commission on Aging and Retirement Education (C.A.R.E.) provides free 24-hour,

Baltimore County

CountyRide is a fare-based demand-response transportation system for trips supporting adults 60 years of age or older, persons with disabilities and rural residents of all ages. Destinations include medical appointments, shopping and other general purpose trips.

Carroll County

Carroll County Trailblazer offers nine fare-based deviated fixed routes within Carroll County. All Trailblazer routes may be deviated up to % mile for riders, including visitors, with or without disabilities. Carroll Transit System, operated by Ride With Us, also offers a door-to-door demandresponse service to locations within Carroll County.

Harford County

fares for general transit and demand-response paratransit service to the persons over 60, and persons with disabilities who reside in the County and are unable to ride the general fixed-route In addition to the seven Harford Transit LINK fixed routes, Harford Transit also provides reduced

Regional Transportation Agency of Central Maryland (RTA)

RTA is managed by First Transit and overseen by the Howard County Office of Transportation. RTA operates fare-based fixed bus routes in Howard County, Anne Arundel County, Prince George's County and the City of Laurel. RTA Mobility offers curb-to-curb, shared ride transportation service for passengers who are unable to ride the fixed route transit system due to a disability or age. RTA Mobility provides two types of service: ADA and General Paratransit.

ieen Anne's County

Queen Anne's County Ride offers fare-based service operated by the Department of Aging with three weekday deviated fixed routes (also up to % mile), including service to Annapolis. Door-to-door, demand response services are also available to individuals with disabilities who are not served by or who cannot use the deviated fixed route bus services.

REHABILITATION ACT

Section 504 of the Rehabilitation Act of 1973 (29 USC 794 and 49 CFR part 27) addresses accessible features such as curb cuts, ramps, continuous sidewalks, and detectible warnings, particularly as they relate to the needs of children, the elderly, and people with physical disabilities. The activities and work done to comply with and promote understanding of the ADA also relates to the provisions of the Rehabilitation Act.

APPENDIX D

MDOT SHA AREAWIDE PROJECTS

KNOWN FY 2023 AREAWIDE PROJECTS AT TIME OF SUBMITTAL - BASED ON THE 2022-2027 CONSOLIDATED TRANSPORTATION PROGRAM

		FROGRAM	
Jurisdiction	Route	Termini	Description of Improvements
-	tation Alternatives Projec	ts (60-9903-29)	
Anne Arundel County	WB&A Trail	Patuxent River Bridge	Bicycle/pedestrian bridge
Baltimore City	Various	Inner Harbor	Crosswalks and bicycle wayfinding enhancements
Carroll County	Washington Road	Washington Lane to Kate Wagner Road	Safe Routes to School sidewalks
Harford County	Ma & Pa Connector Trail Segment 3	North Avenue to Blake's Venture Park	Trail construction
Howard County	Patuxent Branch Trail	Old Guilford Road to Vollmerhausen Road	Trail paving
Areawide Environm	ental Projects (60-9506-	38)	
Regional	Various	Various	Landscape installation
Regional	Various	Various	TMDL stream restoration
Areawide Congesti	on Management Projects	(60-9504-04)	1
Anne Arundel, Baltimore, and Howard Counties	US 1	Various	Installation of ITS and CAV capable field devices
Regional	N/A	N/A	Development of digital data platform for freight related real-time information
Regional	N/A	N/A	CHART Systems Network Engineering and System Connectivity
Regional	N/A	N/A	CHART Systems Development – operating software upgrades
Areawide Safety an	nd Spot Improvement (60-	-9508-19)	
Baltimore County	MD 30	At Mount Gilead Road	Geometric improvements
Baltimore County	MD 147	At Joppa Road	Geometric improvements
Carroll County	MD 27	Railroad Avenue/East Main Street Intersection, Westminster	Reconstruction of railroad crossing

Carroll County	MD 140	At Mayberry Road	Geometric improvements
Harford County	MD 24	At MD 755	Geometric improvements
Howard County	MD 103	US 29 to Long Gate Shopping Center Entrance	Geometric improvements
Howard County	US 1	At Guilford Road, Rowanberry Drive, Brewers Court, and Doctor Patel Drive	Pedestrian improvements to facilitate safe crossings
Howard County	I-95	Corridor-wide	Traffic barrier upgrades
Regional	Various	Various	Safety and operations improvements
Regional	Various	Various	Sidewalk/ADA upgrades
Areawide Bridge Re	eplacement and Rel	nabilitation Projects (60-9310-13)	
Baltimore County	I-70	Bridge 0323900	Deck replacement (eastbound) and overlay (westbound)
Howard County	MD 94	Bridge 1309400 over I-70	Bridge rehabilitation
Regional	Various	Various	Bridge cleaning and painting
Regional	Various	Various	Preservation and minor rehabilitation of fixed bridges, culverts, and retaining walls
Regional	Various	Various	Bridge inspection
Areawide Resurfac	ing and Rehabilitati	on Projects (60-9501-11)	
Anne Arundel County	MD 2	South River Bridge to MD 214	Safety and resurfacing
Baltimore County	I-70	Howard County Line to I-695	Safety and resurfacing
Baltimore County	MD 140	Stocksdale Avenue to East Pleasant Hill Road	Safety and resurfacing with Baltimore County waterline replacement
Carroll County	MD 851	Main Street to Warfield Road	Drainage improvements and roadway reconstruction
Regional	Various	Various	High friction surface treatment
Regional	Various	Various	Joint and crack sealing
Regional	Various	Various	Line striping

Regional	Various	Various	Patching and resurfacing
Regional	Various	Various	Sidewalk/ADA upgrades
Regional	Various	Various	Traffic barrier upgrades

APPENDIX E

PROJECTS BETWEEN FUNDING STAGES OR ON HOLD AND INFORMATIONAL PROJECTS

Projects Between Funding Stages or On Hold

Project Id	Project Title	Jurisdiction	Year of Operation last time in TIP	Project Category	Project Type
11-1802-19	Mountain Road Corridor Revitalization – Phase I	Anne Arundel County	TBD	Highway Preservation	Other
12-0207-11	Citywide Road Resurfacing – Federal Aid Program	Baltimore City	Ongoing	Highway Preservation	Road resurfacing/rehabilitation
12-1201-99	Baltimore City Locked Gate IAPA	Baltimore City	2021	Miscellaneous	Miscellaneous
12-1206-99	Pavement Management System	Baltimore City	2020	Miscellaneous	Miscellaneous
12-1413-56	Bayview MARC Intermodal Station	Baltimore City	2018	Commuter Rail	New rail facilities
12-1414-11	Citywide System Preservation	Baltimore City	Ongoing	Highway Preservation	Road resurfacing/rehabilitation
12-1419-13	Hanover Street Bridge Multimodal Corridor	Baltimore City	NA	Highway Preservation	Bridge repair/deck replacement
12-1606-12	Reconnecting Charles Street – Mt. Royal to Lanvale Street	Baltimore City	2018	Highway Preservation	Road reconstruction
12-1704-11	Curtis Avenue Corridor Improvements (Phase I and II)	Baltimore City	2025	Highway Preservation	Road resurfacing/rehabilitation
12-2006-99	Citywide Transportation Plan	Baltimore City	2021	Miscellaneous	Miscellaneous
13-1406-42	Security Boulevard Extension	Baltimore County	2018	Highway Capacity	New or extended roadways
14-1601-13	Babylon Road Bridge over Silver Run	Carroll County	2026	Highway Preservation	Bridge repair/deck replacement
15-1402-42	Bata Boulevard Access Road	Harford County	2023	Highway Capacity	New or extended roadways
16-1403-41	Dorsey Run Road: MD 175 to CSX Railroad Spur	Howard County	2024	Highway Capacity	Roadway Widening
16-1405-41	Guilford Road: US 1 to Dorsey Run Road	Howard County	2024	Highway Capacity	Roadway Widening
16-1407-46	MD 175 at Oakland Mills Road Interchange	Howard County	2023	Highway Capacity	New Interchange
16-1409-42	Skylark Boulevard extended to MD 216	Howard County	2017	Highway Capacity	New or extended roadways
16-2001-67	Bus Rapid Transit	Howard County	NA	Transit Capacity	Transit capacity expansion
16-2101-41	Marriottsville Road and I-70 Bridge Improvements	Howard County	2022	Highway Capacity	Roadway Widening
92-1101-99	Baltimore and Potomac Tunnel	Office of the Secretary	NA	Miscellaneous	Miscellaneous
95-1401-59	Susquehanna Bridges	Office of the Secretary	NA	Commuter Rail	Other
61-0105-41	MD 3: US 50 to MD 32, Corridor Study	MDOT SHA	NA	Highway Capacity	Roadway Widening
61-0505-41	MD 295: MD 100 to I-195, Corridor Study	MDOT SHA	NA	Highway Capacity	Roadway Widening
61-0605-41	MD 175: MD 295 to MD 170	MDOT SHA	2025	Highway Capacity	Roadway Widening
61-1403-41	MD 198: MD 295 to MD 32	MDOT SHA	2034	Highway Capacity	Roadway Widening
63-0802-41	MD 140: Painters Mill Road to Owings Mill Boulevard Phase 2	MDOT SHA	2025	Highway Capacity	Roadway Widening
63-0803-46	I-795: Dolfield Boulevard Interchange	MDOT SHA	2040	Highway Capacity	New Interchange
64-1703-41	MD 32: MD 26 to I-70 Corridor Study	MDOT SHA	NA	Highway Capacity	Roadway Widening
66-0501-19	US 1: Baltimore County to Prince George's County Line Study	MDOT SHA	NA	Highway Preservation	Other
66-1403-41	I-70: MD 32 to US 29 Corridor Study	MDOT SHA	NA	Highway Capacity	Roadway Widening
66-1406-41	US 29: Middle Patuxent River to Seneca Driver – Phase 2	MDOT SHA	2030	Highway Capacity	Roadway Widening
66-1801-41	I-95: Active Traffic Management	MDOT SHA	NA	Highway Capacity	Roadway Widening
67-2101-03	MD 835C: Cockey Lane to Old Love Point Road	MDOT SHA	NA	Emission Reduction Strategy	Bicycle/Pedestrian Facilities



Memorandum

Subject: Fiscal Year (FY) 2022- FY 2025 Transportation

Date: 12/20/2021

In Reply Refer To: HFPP-15

Improvement Program (TIP)

Chief of Business Operations

From: Mr. Kurt Dowden

KURT A Digitally signed by KURT A DOWDEN

DOWDEN Date: 2021.12.20 07:18:08-05'00'

To: Division Administrators

The Eastern Federal Lands Highway Division (EFLHD) has developed the attached FY 2022 – FY 2025 Transportation Improvement Program (TIP) to describe those transportation projects that will be primarily implemented within the boundaries of the Federal Land Management Agency (FLMA) units located in your state. The Federal requirement under Title 23 U.S.C. § 204 requires that the TIP be developed as part of the transportation planning process for all Federal Lands projects.

The attached spreadsheet contains an overall list of the projects in your State that are currently programmed to be funded through the Federal Lands Transportation Program (FLTP), the Federal Lands Access Program (FLAP), or funds directly managed by the various FLMA partners. This list will soon be placed on the EFLHD website (https://flh.fhwa.dot.gov/programs/flpp/tip/efl.htm) to provide an easily accessible reference and information for citizens, affected public agencies, transportation agencies, private providers of transportation, and other interested parties.

Through this transmittal, we are seeking your assistance in transmitting the EFLHD's FY 2022 – FY 2025 TIP to your State Department of Transportation for inclusion (preferably as an appendix) into their Statewide Transportation Improvement Program (STIP) and to applicable Metropolitan Planning Organizations (MPO) for inclusion into their respective Transportation Improvement Programs (TIPs). If you have any questions or comments regarding the contents of this EFLHD TIP, please contact Mr. Lewis Grimm, Planning Team Leader, at (703) 404-6289 or Lewis Grimm@dot.gov.

Attachment

cc

State Transportation Planner



FY2022-FY2025 Transportation Improvement Program Federal Highway Administration Eastern Federal Lands Highway Division

J.	PRODUCTION .	-	DOMES	THE REAL PROPERTY AND PERSONS	DESIRE LA CONTRACTOR LA CONTRA	-	PERSONAL PRINCIPAL PRINCIP	TOTAL PROPERTY.	Parties Trapped STEED	-	mens.	mentione server	-
Marchael College College		_											
W March 105-200	-		Arm provide	National Manager Parkets	(NY Farbons, Succession, and Sign Proposession State Sig Parasent Rear Strokenia MS 275.		1.00	1 LINLANDE	70.11	prom	n Argentine	MO III	675,W
P Mark Street Street	past .	we	Prince Seringes and Avrill Proposite	Selector intelligent factors	Inglishing Empirimental and Marcha Edit.	MH	4.00	t papers	TWO IS	éroer	Faired	Marin.	WILM:
F 8404 (216 620)	ent.	40	hou house	Suffres Westington Parkers	Improve disable materal Elementing for introduction to solid, aland extends of the matter beaut.	MIX	1,00	t smooth	100-10	tros	to though	100.04	MIN
CAMPA LEGA BOTA		40	Acres (constité, frénce Conregér)	Automore Mandages Parkets PASS Manufacture Charles William	hodge Ayling and Captures Productions Structure No. 2020,0000, 3000, 4, 0000	atties	10.00	Louise	799-22	me	Factori	MODE	MIN.
of that we'd bookings	960	MI	Settment Day	Policy .	Meanight Sper Michiga Park	MIC	tue?	E SELECT	beaute.	294	Period	MH	265.25
E IT IT MODELL	460	ME	Array belonded	N. Month Solestern.	Protection bridge, that and commoner front at Natherstauth Ind	MIC	DART	1. Distance	169.00	0000	Parrel	100.00	CHURN
P MANAGEMENT	200	we	Array Minerald	Baltimon Medington Perhans	Impriora il madiani prossoner prose bei pulli soli soli si lise	MISC	400	4. 4,000,000,000	166.00	DO(viet)	Facine	1604	MILE.

1 Marco	Marine State	-	2000 PM	TANTON/ANDREY	1	-	and the latest	TOTAL PROPERTY.	-	-	-	District September 1	Typick Street,
Mandard CAMPETINGS	1004	100	nighty	Discoperin & Otto Canal National Interests Fact	Manuscribe shall be that and the flue flue fluence fluence fluence bridges statistics . 2007 and 4039.	was	PLAN.		THICH	eroes.	Figured	ieres.	MAK
er-belo procupation	969	ME.	Madrigue, Merspersers, Niegory	Precious & Ohio Canal National Hespital Park	Assert/Refusitions bridges (ISBN 8007) - 000F and 400P		0.00	f Landon	Tre II	store:	winge	sandun	MM

(mater)	PRODUCTION OF THE PERSON NAMED IN COLUMN 1	-	-	THE STATE THE PERSONS	SHAPPER	-	and a	MARKET .	State State	-	HANK	-	-
Aryland SEPTIME Propositi		_					100000			_			_
e har where their serie	age:	-	mateger .	mattered florid benden / (Ski) Genel Nacional response florid	along W010 and M010 to the fount of Millestagen, M0	100	nie	y (minerae	Title (1)	teacon.	to Groupe	M0-00	UK.NC
AND MINIS BUTGE ETC.	200	No.	Westinger	Activities Surgeryl Surgeryl	Placement preparation of springs fluids; and trail work at Burnality Bridge.	20	977	E KREENING	761-17	M/W	in Design	140.00	MUNE
Code (Sept. Magazine)	800	-	Moutington, Munigiment, Alogany	Sherapaste & Ohio Canal National Stitutes in Park	Repart Rehability on the National Collection	2000	896	1 1,000,000,00	160.21	STARE .	te design	24504	89.M

-	PROCESSOR TANK	-	(MARK)	MAIN, NEWS, ADMIT CA CORES MAINTENANCE	Telephone .	-	SAME IN	MATERIAL PROPERTY.	MANAGEMENT AND ADDRESS OF THE PARTY NAMED IN COLUMN TO PARTY NAMED IN C	(material)	HARRY.	DESCRIPTION OF REAL	-
Angeles (19.7-per		_					_						
NO THEO SECURIOR STOP AND	-	-	Magazer	Chesaphale & Otto Canal National Months Park	Property of print, descripe on Great Fails. Strengton Stand & at Sweets Lock Parking. Sees.	- Marie	no	a common	100.00	ww	in the spir	100.00	MO.N.
or bear specialists	807	40	Private Statement and Broom Privated	Selfron Metropo Cebery	lighting improvements on bouts (EE). Bruck SS, and i-fit interchanges.	wite	4.0	5 216,886.00	10/a.25	et yest	Faces	MINK	MAK
e programments	88	ME	Machigan, Mongomers, Magnet	Checaptote & Ohio Conel National Interests Chris	Report Plantace States bridges, \$250-3013, - 000F and 2528.	3000	639	1 Lemano	1904 (18	et ret	integer	jetos	MAKE
or governo	200	161	Meigres force	Congo Waltington Homer'd' Cartesto	Salvak sambianic Empirium 1000 048.	1000	639	d America	199-31	mye	Patred	Minis	MAKE
MMA 100 200	2019	мо	Prince George's	Bellinure Washington Parkway	Settment Wellington Farture; models safety improvements	MSC	REMB	5 390,000.00	Title 54	67140	integer	M0-05	MI.K
WHATU DOD	2019	мо	Prince Georges	Patient Research Beliga	Resurface Fowder Will Road from South Boundary to MD Route 197.	95	6.75	5 1,771,488.00	Title 23	67040	The Spiritime	20-04	PHS_RS
M0 SP MGA.2(3)	2009	MO	Prince Georgee	N/A	Rehabilitate Goobland SFC Bridge over 8- M Perhaps	8401	REMB	5 4,800,000.00	Other	67240	by the sign	140-04	XMON .
P-CKTO SIGN SIGN STATE	200	MO	Prederick	Catostin Mountain Park	Repair RT 11: Section & Familie Georifield Ad	201,200	N/P	1 1,000,000.00	Terror 28	- 37000	11.01100	MO-DE	MILK.
VP-NACE MIXED MIXED	2009	MO	Prince George's	National Capital Parks See	Marshall Half Access Road & Long Road percentination	MAN	NEMS	5 479,880.00	T80x 54	Page.	PROMINE	M0-04	MS,NC

.:||:|

.......

Highlighted Projects in multiple MPOs

APPENDIX F

FY 2022-2025 TIP AMENDMENT AND ADMINISTRATIVE MODIFICATION LOG

Summary of 2022 – 2025 TIP Amendments and Administrative Modifications

TIP ID	Project Title	Agency	Amendment/Administrative Modification Reason	Project Description	Date of BRTB/ Executive Committee Approval
40-1203-65	Kirk Bus Facility Replacement – Phases 1 & 2	MDOT Maryland Transit Administration	This amendment revises funding in Sections 5307 and 5339 in FY 2022. The change in funding is due to projects originally included on the MDOT MTA grant application not being eligible for 100% federal funding under Section 5339. This resulted in MDOT MTA having to substitute Section 5339 funding for Section 5307 funding. Section 5307 decreases by \$1.532 million in FY 2022 (\$1.226 million federal/\$0.306 million matching). Section 5339 increases by \$6.04 million in FY 2022 (\$4.832 million federal/\$1.208 million matching). The Estimated Total Cost remains the same at \$153.0 million.	Approximately 163 buses are stored, operated and maintained at the Kirk Division Bus Facility. Operations include preventive bus maintenance, inspections, heavy repairs, fueling, washing, administration, operator support facilities and dispatching. Phase I is the construction of a 100,000 square foot state-of-the-art, sustainable design, energy-efficient/green technology building that will house maintenance work to be performed in an enclosed environment, thereby enabling MTA to better control noise, exhaust fumes and visibility of the buses to the surrounding community. Phase II is the construction of a similar building to store buses overnight. Phase 1 completed; Phase 2 year of completion - May 2021.	Resolution #22-4: 8/24/2021
40-1502-69	Seniors and Individuals with Disabilities	MDOT Maryland Transit Administration	This administrative modification increases Section 5310 federal funds for capital assistance in FY 2022 in the amount of \$464,000 to provide continued capital and operating assistance. Additionally, the Federal Transit Administration is not requiring a local match for FY 2022 awards to non-profit organizations. Therefore, \$1.31 million of matching funds are removed from FY 2022. The estimated total cost for the Seniors and Individuals with Disabilities Program decreases \$846,000. The estimated total cost is now \$8.514 million.	This project provides capital and operating assistance to non-profit agencies who provide transportation services for the elderly and individuals with disabilities. Non-profit recipients are determined through a competitive selection process and based upon the Baltimore Area Coordinated Public Transit - Human Services Transportation Plan. Conformity Status: Exempt	Admin Mod: 9/10/2021

12-1706-11	MLK Boulevard and Howard Street Intersection Improvements	Baltimore City	This administrative modification updates the program funds category from Surface Transportation Block Grant (STBG) to National Highway Performance Program (NHPP). Because this project is on the National Highway System, MDOT SHA has recommended use of NHPP funds in place of STBG funds for this project. There were no changes to the actual funding. Therefore the estimated total cost for the MLK Boulevard and Howard Street Intersection Improvements remains the same at \$6.500 million.	Martin Luther King Jr. Boulevard and Howard Street intersection improvements will include roadway pavement rehabilitation and realignment, pedestrian ramp modifications, storm water drainage, stormwater management, signals, signing, roadway markings, street lighting and landscaping within the project limits. Engineering funds through NEPA approval were authorized in FY 2020. Engineering funds to complete final design were authorized in FY 2021.	Admin Mod: 9/28/2021
16-2201-13	Replacement of Bridge No. HO-040 on Union Chapel Road over Cattail Creek	Howard County	This amendment adds a new project to the FY 2022-2025 TIP. Inclusion of this project is necessary to allow MDOT-SHA to prepare and finalize NEPA documents for approval. Funding for this project includes \$900,000 for engineering (\$720,000 federal/\$180,000 match) in FY 2022 and FY 2023 and \$2,000,000 for construction (\$1,600,000 federal/\$400,000 match) in FY 2024. The total estimated cost of the project is \$2.90 million.	This project includes the replacement of bridge number HO-040 on Union Chapel Road over Cattail Creek. Bridge width, sidewalks and shoulders will be evaluated during engineering. Conformity Status: Exempt	Resolution #22-8 12/28/2021
14-2201-13	Patapsco Road Bridge over East Branch Patapsco River	Carroll County	This amendment adds a new project to the FY 2022-2025 TIP. Inclusion of this project is necessary to obtain federal funding which will be used to replace the existing deteriorating structure. Funding for this project includes \$603,000 for engineering (\$482,000 federal/\$121,000 match) in FY 2023 and \$1,266,000 for construction (\$1,013,000 federal/\$253,000 match) in FY 2024. The total estimated cost of the project is \$1.869 million.	This project includes replacement of the existing 1-span bridge with a new structure, including abutments. The new structure will consist of two 11' travel lanes, which is slightly wider than the existing structure. The replacement structure type, geometry, and lane use configuration will be determined during initial design. Conformity Status: Exempt	Resolution #22-8 12/28/2021
14-2202-13	Upper Beckleysville Road Bridge over Murphy Run	Carroll County	This amendment adds a new project to the FY 2022-2025 TIP. Inclusion of this project is necessary to obtain federal funding which will be used to replace the existing deteriorating structure. Funding for this project includes \$580,000 for engineering (\$464,000 federal/\$116,000 match) in FY 2023 and \$905,000 for construction (\$724,000 federal/\$181,000 match) in FY 2024. The total estimated cost of the project is \$1.485 million.	This project includes replacement of the existing 1-span bridge with a new structure, including abutments. The new structure will consist of two 11' travel lanes to match the existing approach roadway. The replacement structure type, geometry, and lane use configuration will be determined during initial design. Conformity Status: Exempt	Resolution #22-8 12/28/2021

12-1205-12	Central Avenue – Phase II	Baltimore City	This amendment adds a new project to the FY 2022-2025 TIP. This project was originally listed in the FY 2016-2019 TIP. The City desires to modify the striping plan to provide better bicycle facilities and increased pedestrian safety/comfort by lowering vehicular speeds. Inclusion of this project in the TIP is necessary to prepare and finalized NEPA documents. Funding for this project includes \$750,000 for construction (\$600,000 federal/\$150,000 match) in FY 2022. The total estimated cost of the project is \$53.451 million.	This project will provide protected bicycle facilities on the Central Avenue Reconstruction Phase II project between Baltimore Street and Fleet. Work for this project will include pavement markings, vertical elements for delineating and protecting the bicycle facilities, upgraded crosswalks, and traffic signal modifications. The project will amend the lane configurations in the original Phase II project between Fleet Street and Baltimore Street, by reducing the typical section from 5 travel lanes to 3 travel lanes, or 4 through lanes to 2 through lanes. This segment represents 0.44 miles of the 0.64 mile long project.	Resolution #22-9 1/21/2022
63-2202-13	I-95/I-695 Interchange Bridge Deck Replacement	MDOT SHA	This amendment adds a new project to the FY 2022-2025 TIP. Inclusion of this project is necessary to provide system preservation for 10 bridge decks at the I-95/I-695 interchange and to upgrade parapets to meet current safety criteria. Funding for this project includes \$1,970,000 for engineering (\$1,870,000 federal/\$100,000 match) in FY 2022 - FY 2024 and \$25,000,000 for construction (\$23,750,000 federal/\$1,250,000 match) in FY 2023 – FY 2024. The total estimated cost of the project is \$27.2 million.	Conformity Status: Exempt This project includes replacing bridge decks with latex modified concrete deck overlays on 10 bridges within the I-95/I-695 Interchange. The following structures are included: SB I-95 over I-95 Ramp I, SB I-95 over I-695, I-95 Ramp G over I-695, NB I-95 over I-695, I-95 Ramp C over I-695, SB I-95 over I-695 Ramp C, NB I-95 over I-695 Ramp C over I-95 Ramp G, SB I-95 & Ramp D over Sulphur Spring Road and NB I-95 & Ramp H over Sulphur Spring Road. No widening is associated with any of the deck replacements. MDOT SHA to use toll credits to increase federal funding to 95 percent.	Resolution #22-9 1/21/2022
11-1208-13	Harwood Road over Stocketts Run	Anne Arundel County	This administrative modification increases the construction cost \$345,000 in FY 2022 from \$2,515,000 to \$2,860,000. This includes an increase in federal funding from \$1,507,000 to \$1,978,000 and a decrease in matching funds from \$1,008,000 to \$883,000. The increase in cost is a result of construction material cost increases. The Estimated Total Cost of the project has a corresponding increase from \$3,292,000 to \$3,637,000.	Conformity Status: Exempt This project will replace the existing bridge over Stocketts Run. Three foot shoulders are planned on both sides of the road. Engineering funds were included in the FY 2014-2017 TIP. FY 2022 engineering funds are to complete final design. Conformity Status: Exempt	Admin Mod: 1/07/2022

60-9310-13	Areawide Bridge Replacement and Rehabilitation	MDOT SHA	This administrative modification shifts \$2.0 million in NHPP and state matching funds from FY 2022 Construction to FY 2022 Engineering (\$1.6 million federal funding/\$400,000 matching). This shift in funds is necessary to ensure the FY 2022-2025 TIP reflects MDOT SHA's updated programmed expenditures and project schedules. The Estimated Total Cost remains unchanged at \$245.0 million.	This is an ongoing program to provide major upgrades and maintenance of structures on State highways. These are non-capacity improvements which may include but are not limited to structural replacements, deck rehabilitation, superstructure replacements, parapet reconstruction, cleaning and painting, and general maintenance on various state-owned bridges. Conformity Status: Exempt	Admin Mod: 1/07/2022
60-9501-11	Areawide Resurfacing and Rehabilitation	MDOT SHA	This administrative modification shifts \$200,000 in STBG and state matching funds from FY 2022 Right of Way to FY 2022 Engineering funds (\$160,000 federal/\$40,000 matching). Additionally, \$4.0 million in Construction funds shift from STBG in FY 2023 to NHPP in FY 2023. This shift in funds is necessary to ensure the FY 2022-2025 TIP reflects MDOT SHA's updated programmed expenditures and project schedules. The Estimated Total Cost remains unchanged at \$349,650,000.	This is an ongoing program to provide periodic resurfacing and upgrading of auxiliary features on State highways. These are non-capacity improvements which may include but are not limited to milling, patching, sealing, and resurfacing of existing deteriorated state roadways. Other improvements such as ADA or guardrail may be included incidental to other resurfacing and rehabilitation improvements. Conformity Status: Exempt	Admin Mod: 1/07/2022
60-9504-04	Areawide Congestion Management	MDOT SHA	This administrative modification shifts \$2.0 million in STBG and state matching funds from FY 2024 and FY 2025 Other to FY 2022 Other (\$1.6 million federal funding/\$400,000 matching. This shift in funds is necessary to ensure the FY 2022-2025 TIP reflects MDOT SHA's updated programmed expenditures and project schedules. The Estimated Total Cost remains unchanged at \$103.975 million.	This is an ongoing program to provide traffic control, management, and monitoring on State highways. These improvements may include but are not limited to the employment of variable message signs, video for traffic management (CCTV), traffic management detectors, signal systemization and remote timing, permanent congestion monitoring systems employed by the CHART program, deployment of local jurisdiction intelligent transportation system (ITS) projects, and the development of park-and-ride facilities. Conformity Status: Exempt	Admin Mod: 1/07/2022
60-9506-38	Areawide Environmental Projects	MDOT SHA	This administrative modification shifts \$2.0 million in STBG and state matching funds from FY 2022 and FY 2023 Construction to FY 2022 and FY 2023 Engineering (\$1.6 million federal funding/\$400,000 matching. This shift in funds is necessary to ensure the FY 2022-2025 TIP reflects MDOT SHA's updated programmed expenditures and project schedules. The Estimated Total Cost remains unchanged at \$92.15 million.	This is an ongoing program to provide environmental and aesthetic improvements on MDOT SHA's highway network. These non-capacity improvements may include but are not limited to noise abatement, wetland management and rehabilitation, reforestation, landscaping, scenic beautification, and bicycle and pedestrian facilities. Conformity Status: Exempt	Admin Mod: 1/07/2022

60-9508-19	Areawide Safety and Spot Improvements	MDOT SHA	This administrative modification shifts \$1.0 million in HSIP and state matching funds from FY 2022-2023 Planning to FY 2022-2023 Engineering (\$960,000 federal funding/\$40,000 matching). Also shifts \$200,000 in HISP and state matching funds from FY 2022-2023 Planning to FY 2022-2023 Right of Way (\$160,000 federal funding/\$40,000 matching). Additionally shifts, \$2.0 million in NHPP and state matching funds from FY 2022-2023 Construction to FY 2022-2023 Engineering (\$1.6 million federal funds/\$400,000 matching). This shift in funds is necessary to ensure the FY 2022-2025 TIP reflects MDOT SHA's updated programmed expenditures and project schedules. The Estimated Total Cost remains unchanged at \$225.925 million.	This is an ongoing program to provide localized improvements to address safety and/or operational issues on State highways. These are highway improvements which may include but are not limited to projects dealing with bypass lanes, acceleration and deceleration lanes, turn lanes, rail crossings, intersection realignment, geometric improvements, safety improvements including bridge, bicycle, and pedestrian safety improvements, pavement markers, ADA improvements, guardrails, and roundabouts. Other improvements such as slope repairs, drainage improvements, and joint sealing may be included incidental to other safety improvements.	Admin Mod: 1/07/2022
60-9903-29	Areawide Transportation Alternatives Program	MDOT SHA	This administrative modification shifts \$2.0 million in TA and state matching funds from FY 2024 and FY 2025 Construction to FY 2022 Construction (\$1.6 million federal funding/\$400,000 matching. This shift in funds is necessary to provide adequate funding for the MDOT MTA Transportation Alternatives Program Grants. The Estimated Total Cost remains unchanged at \$28.6 million.	This is an ongoing program to expand travel choices and enhance the transportation experience by improving the cultural, historic, and environmental aspects of the Baltimore region's transportation infrastructure. These improvements may include but are not limited to bicycle and pedestrian facilities; rehabilitation of historic transportation facilities such as railroads and canals; conversion and use of abandoned railroad corridors; archaeological activities related to transportation impacts; and mitigation of water pollution caused by highway runoff. This program also includes Safe Routes to School program projects and Recreational Trails program projects.	Admin Mod: 1/07/2022
63-1802-41	I-695: I-70 to MD 43	MDOT SHA	This administrative modification shifts \$19.46 million in NHPP funds in FY 2022 and FY 2023 Construction to NHFP funds in FY 2022 and FY 2023 Construction. (\$19.46 federal/\$540,000 matching). This shift in funds reflects MDOT SHA's addition of this project to the state's Freight Financial Plan. The Estimated Total Cost remains unchanged at \$181.101 million.	Conformity Status: Exempt The purpose of this project is to utilize the inside shoulder to create a new travel lane on the inner and outer loops of I-695 during daily peak travel periods from I-70 to MD 43. In previous TIPs, this project also included the reconfiguration of the I-695 and I-70 interchange. The interchange is now a standalone project with TIP ID #63-2201-12. This project primarily uses federal funding due to toll credits. Conformity Status: Exempt	Admin Mod: 1/07/2022

11-2102-41	MD 2: US 50 to Baltimore Annapolis Boulevard	Anne Arundel County	This administrative modification, in accordance with an MOU between MDOT SHA and Anne Arundel County to advance roadway projects along MDOT SHA roads, shifts funding sources from 100% local funding to a combination of federal NHPP, state and local funding for engineering (\$320,000 federal/\$216,000 match) in FY 2022 and (\$440,000 federal/\$280,000 match) in FY 2023. The Estimated Total Cost of the project remains the same at \$16,503,000.	This project will evaluate capacity and safety improvements along MD 2 between US 50 and Baltimore Annapolis Boulevard near the Arnold Post Office. Bicycle and pedestrian facilities will be provided where appropriate. The estimated total cost is preliminary and will be refined in the future as the study progresses. Engineering funds will not take the project past the 30% design milestone. Anne Arundel County is contributing \$456,000 for engineering in FY 2022 and FY 2023. Conformity Status: Exempt	Admin Mod 2/04/2022
11-2103-41	MD 3: Saint Stephens Church Road to MD 175	Anne Arundel County	This administrative modification, in accordance with an MOU between MDOT SHA and Anne Arundel County to advance roadway projects along MDOT SHA roads, shifts funding sources from 100% local funding to a combination of federal NHPP, state and local funding for engineering (\$256,000 federal/\$277,000 match) in FY 2022 and (\$352,000 federal/\$384,000 match) in FY 2023. The Estimated Total Cost of the project remains the same at \$21,835,000.	This project will evaluate capacity and safety improvements along MD 3 between Saint Stephens Church Road and MD 175, Millersville Road. Bicycle and pedestrian facilities will be provided where appropriate. The estimated total cost is preliminary and will be refined in the future as the study progresses. Engineering funds will not take the project past the 30% design milestone. Anne Arundel County is contributing \$629,000 for engineering in FY 2022 and FY 2023. Conformity Status: Exempt	Admin Mod 2/04/2022
15-1501-13	Stafford Road Bridge #24 over Deer Creek	Harford County	This administrative modification increases construction costs in FY 2022, per MDOT SHA request, as a result of recent escalating material costs (\$280,000 federal/\$70,000 matching). The Estimated Total Cost of the project increases to from \$3,100,000 to \$3,450,000.	This project includes replacement of the entire bridge superstructure including the bridge deck and steel beams. The current sufficiency rating is 52.3. A four foot shoulder is planned on the east side of the bridge. Engineering funds were included in FY 2018. Additional engineering funds were included in FY 2020 to account for a design change from a deck replacement to a replacement of the entire superstructure. Conformity Status: Exempt	Admin Mod 2/04/2022
63-2202-13	I-95/I-695 Interchange Bridge Deck Replacement	MDOT SHA	This administrative modification reflects an addition of \$1,250,000 in federal construction funding in the FY 2023 (\$1.0 million) and FY 2024 (\$250,000) to the FY 2022-FY 2025 TIP. This additional federal funding reflects MDOT SHAs use of federal funding for overhead costs associated with this project's construction phase. The Estimated Total Cost of this project has a corresponding increase of \$1.25 million bringing the Estimated Total Cost to \$28,450,000.	This project includes replacing bridge decks with latex modified concrete deck overlays on 10 bridges within the I-95/I-695 Interchange. The following structures are included: SB I-95 over I-95 Ramp I, SB I-95 over I-695, I-95 Ramp G over I-695, NB I-95 over I-695, I-95 Ramp C over I-695, SB I-95 over I-695 Ramp C, NB I-95 over I-695 Ramps C & G, I-695 Ramp C over I-95 Ramp G, SB I-95 & Ramp D over Sulphur Spring Road and NB I-95 & Ramp H over Sulphur Spring Road. No widening is associated with any of the deck replacements. Conformity Status: Exempt	Admin Mod 2/04/2022

12-2007-11	Freemont Avenue Rehabilitation from Lafayette Avenue to Presstman Street	Baltimore City	This administrative modification increases Surface Transportation Block Grant funds for Engineering by \$200,000 (\$160,000 federal/\$40,000 match) in FY 2022. This increase is necessary to address scope changes including the addition of curb bumpouts, additional test pits for storm drain, and signal warrant analysis. The Estimated Total Cost of the project has a corresponding \$200,000 increase from \$7,070,000 to \$7,270,000.	Roadway rehabilitation work includes concrete roadway slab replacement, concrete type I and type II repair, full depth base repair, milling, paving, ADA compliant sidewalks, pedestrian ramps, crosswalks, drainage improvements, traffic signal replacement, signage, pavement markings, curb and gutter replacement, landscaping, trees, new street lights, and street light fixture upgrades. The project will also include pedestrian safety improvements. Engineering funds for preliminary design were appropriated in FY 2021. FY 2022 engineering funds are to complete final design. The estimated total cost has been revised from \$7.07 million to \$7.27 to reflect the actual costs of preliminary design and proposed final design costs. Conformity Status: Exempt	Admin Mod 3/04/2022
12-2010-11	Madison Street Rehabilitation from North Milton Avenue to Edison Highway	Baltimore City	This administrative modification increases NHPP funds for Engineering by \$300,000 (\$240,000 federal/\$60,000 match) in FY 2022. This increase is necessary to address scope changes including geometric modifications, sidewalk and curb and gutter modifications, additional crosswalks, and additional base repair. The Estimated Total Cost of the project has a corresponding \$300,000 increase from \$7,624,000 to \$7,924,000.	Roadway rehabilitation work includes concrete roadway slab replacement, concrete type I and type II repair, full depth base repair, milling, paving, ADA compliant sidewalks, pedestrian ramps, crosswalks, drainage improvements, traffic signal replacement, signage, pavement markings, curb and gutter replacement, landscaping, trees, new street lights, and street light fixture upgrades. Pedestrian improvements include bump outs for shorter crossings and improved crosswalks/intersections. Engineering funds for preliminary design were appropriated in FY 2021. FY 2022 engineering funds are to complete final design. The estimated total cost has been revised from \$7.624 million to \$7.924 million based on the actual costs of preliminary design and the proposed costs of final design. Conformity Status: Exempt	Admin Mod 3/04/2022
13-1208-13	Golden Ring Road Bridge No. B-0110 over Stemmers Run	Baltimore County	This administrative modification shifts \$600,000 (\$480,000 federal/\$120,000 matching) of STBG funds for engineering from FY 2023 to FY 2022. The shift in funds is necessary due to the continued deteriorating structural condition of the bridge which has been closed to traffic as a result of the deterioration. The Estimated Total Cost of this project has not changed and remains \$2,600,000.	This project includes replacement of the bridge carrying Golden Ring Road over Stemmers Run. The proposed bridge will have minimum 2 foot shoulders. Shoulder widths and sidewalks will be evaluated during preliminary engineering. Conformity Status: Exempt	Admin Mod 4/11/2022

63-2202-13	I-95/I-695 Interchange Bridge Deck Replacement	MDOT SHA	This administrative modification increases NHPP funds for Construction by \$4.128 million (federal \$3.928 million/\$200,000 match) in FY 2023 and 2024. The increase is necessary as a result of higher than expected construction costs due to escalating material costs. The Estimated Total Cost of this project has a corresponding increase of \$4.128 million bringing the Estimated Total Cost to \$32,578,000.	This project includes replacing bridge decks with latex modified concrete deck overlays on 10 bridges within the I-95/I-695 Interchange. The following structures are included: SB I-95 over I-95 Ramp I, SB I-95 over I-695, I-95 Ramp G over I-695, NB I-95 over I-695, I-95 Ramp C over I-695, SB I-95 over I-695 Ramp C, NB I-95 over I-695 Ramp C over I-95 Ramp G, SB I-95 & Ramp D over Sulphur Spring Road and NB I-95 & Ramp H over Sulphur Spring Road. No widening is associated with any of the deck replacements.	Admin Mod 4/11/2022
64-2201-13	MD 91: Bridge Replacement over North Branch of Patapsco River and MD Midland Railroad	MDOT SHA	This amendment adds a new project to the FY 2022-2025 TIP. The existing bridges are nearing the end of their lifespan and need to be replaced before they deteriorate into poor condition. Funding for this project includes \$10.475 million of STBG funds for construction (\$9.975 federal/\$500,000 match) in FY 2023-2024, \$788,000 in federal funds for engineering in FY 2022-2023, and \$74,000 in state funds for Right of Way acquisition in FY 2022-2025. The total estimated cost of the project is \$11.347 million.	This project replaces bridge no. 06020 over the North Branch Patapsco River and bridge no. 06047 over the Maryland Midland Railroad. The bridges will carry two 12' lanes with 8' bicycle compatible shoulders. A 5% overhead increase has been added to federal funding flows for each project phase. Conformity Status: Exempt	Resolution #22-11 4/26/2022
40-9502-05	Small Urban Transit Systems – Capital Assistance	MDOT MTA	This administrative modification increases Section 5339 funds by \$745,000 (\$596,000 federal/\$149,000 matching) in FY 2023. This increase in funds will provide capital assistance and enable locally operated transportation systems to meet local service needs. The Estimated Total Cost of this project increases from \$4.066 million to \$4.811 million.	Capital assistance to small urban transit systems throughout the region to purchase vehicles, equipment, and facilities. The Baltimore region's small urban transit system includes Carroll Transit System, Anne Arundel County, The City of Annapolis, and Howard County. Planned purchases include 2 small bus replacements, a minivan replacement, 2 heavy duty bus replacements, and continued preventative maintenance. Conformity Status: Exempt	Admin Mod 5/06/2022
40-1602-05	Urban Transit Systems – Capital Assistance	MDOT MTA	This administrative modification increases Section 5307 funds by \$659,000 (\$527,000 federal/\$132,000 matching) in FY 2023 and Section 5339 funds by \$250,000 (\$200,000 federal/\$50,000 matching) in FY 2023. This increase in funds will provide capital assistance for Harford County locally operated transportation systems in order to meet local service needs. The Estimated Total Cost of this project increases from \$4.401 million to \$5.310 million.	Capital assistance for the purchase of vehicles, equipment, and facilities, for Harford County (Harford County Transportation Services). Planned purchases include a heavy duty bus replacement, continued preventive maintenance, and 4 small bus replacements. Conformity Status: Exempt	Admin Mod 5/06/2022

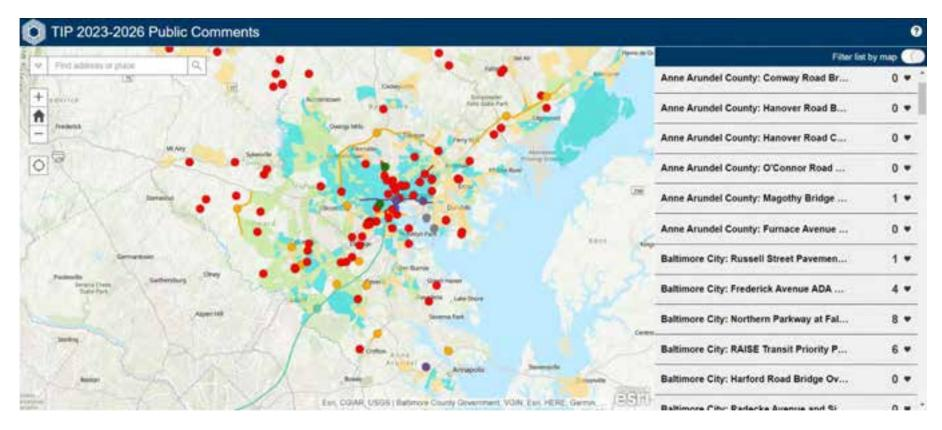
40-9501-05	Rural Transit Systems – Capital Assistance	MDOT MTA	This amendment revises funding in Section 5339 for FY 2023. The change in funding adds \$1.264 million (\$1.011 million federal/\$252,869) to provide continued capital assistance which will enable rural transit systems throughout the region to operate in order to meet local demand. The total estimated cost of the project increased from \$244,000 to \$1.507 million.	Capital assistance to small transit systems located throughout the Baltimore region to purchase vehicles, equipment and facilities. Baltimore region transit systems include Anne Arundel County and Baltimore County (Baltimore County Office on Aging), Carroll County (Carroll Transit), and Howard County (Howard Transit). The planned purchases are heavy duty and small bus replacements as well as expansions to small cutaway and medium buses.	Resolution #22-14 5/24/2022
12-2201-64	RAISE Transit Priority Project	Baltimore City	This administrative modification increases STBG funds for Engineering in FY 2022 by \$250,000 (\$200,000 federal/\$50,000 matching). This increase in funds is necessary to reflect the actual \$1.0 million grant amount awarded to MDOT MTA with the actual engineering costs. The Estimated Total Cost of this project increases from \$12.6 million to \$12.85 million. This administrative modification also changes the project name as a result of a Rebuilding American Infrastructure with Sustainability and Equity (RAISE) grant.	Conformity Status: Exempt The RAISE Transit Priority Project (Formerly: East-West Priority Corridor) proposes a comprehensive suite of investments that will facilitate more efficient transit trips, improve multi-modal connections, and address existing safety issues. This project applies strategies from the Transit Priority Toolkit to directly address existing challenges in the corridor, offering near-term investments to better connect people to jobs, education, amenities, and leisure activities while the region considers long-term options via the Regional Transit Plan. Planned strategies include dedicated bus lanes, peak only bus lanes, intersection queue jump for buses, transit signal priority, bus stop optimization, accessibility improvements, and bus bulbs. The corridor is currently served by multiple bus routes, including both the CityLink Blue and Orange. The state of Maryland is providing matching funds for this project. Conformity Status: Exempt	Admin Mod 6/21/2022
12-1403-13	Wilkens Avenue Bridge over Gwynns Falls	Baltimore City	This administrative modification revises the funding source from STBG funds for Construction in FY 2022 to NHPP funds for Construction in FY 2022. Since Wilkens Avenue is on the Expanded National Highway System, MDOT requested the change in funds. The Year of Operation is also revised from 2024 to 2025. The Estimated Total Cost of this project remains the same at \$14.8 million.	This project involves replacement of the bridge, which has deteriorated beyond repair. The existing sidewalks will be replaced with standard SHA and ADA compliant sidewalks. Engineering for this project was originally authorized in FY 2013 under TIP ID 12-1030-13. Conformity Status: Exempt	Admin Mod 8/05/2022

APPENDIX G

PUBLIC PARTICIPATION



INTERACTIVE MAP



https://bmc.maps.arcgis.com/apps/CrowdsourcePolling/index.html?appid=fab3c29ea3c24d2c949b2d31c2dd9897

STORY MAP



https://storymaps.arcgis.com/stories/042b874b71ab40a58ca1ea8bfab56f9f

PUBLIC INPUT PROJECT PAGE

https://publicinput.com/2023-2026TIP





ADVERTISEMENTS



INVESTING IN THE REGION'S FUTURE

The Baltimore Regional Transportation Board (BRTB) has a \$4.26 Billion Transportation Plan for the region and we want to know what you think!

Learn more at BALTOMETRO.ORG

VIRTUAL PUBLIC MEETING Tue, July 26 at 7:00pm

))BRTB







NOTICE TO INTERESTED PARTIES

https://publicinput.com/S852571

https://publicinput.com/A273568

https://publicinput.com/P280826

PRESS RELEASE



BALTIMORE, MD (Wednesday, June 29, 2022) - The Baltimore Regional Transportation Board (BRTB) has launched a draft of its 2023-2026 Transportation Improvement Program (TIP), which includes \$4.26 billion in proposed funding for highway, transit, bicycle and pedestrian projects over the next four years. Members of the public are invited to review and comment on the draft between now and August 1.

As the metropolitan planning organization for the Baltimore region, the BRTB releases. an annual TIP to help coordinate investments in transportation development throughout Anne Arundel, Baltimore, Carroll, Harford, Howard and Queen Anne's Counties, as well as Baltimore City. This year's draft TIP includes 132 projects, 7 of which are new

Highlights include:

- . Anne Arundel County is dedicating nearly \$16 million to funding for a multimodal Transportation Center at the Westfield Annapolis Mail in Parole to serve local and regional bus service, with potential future connectivity to modes such as bikeshare, carshare and ride hailing services.
- Baltimore City, in partnership with the state of Maryland, is investing \$50 million in a RAISE Transit Priority Project (formerly the East-West Priority Bus Comdor). which will facilitate more efficient transit trips, improve multi-modal connections, address safety issues and help reduce emissions.
- . Howard County is continuing a \$24 million project to expand Snowden River Parkway from Broken Land Parkway to Oakland Mills Road, adding third lenes in each direction and shared-use paths to encourage transportation alternatives.
- . Baltimore, Carroll and Harford Counties are dedicating funding for bridge improvement projects, including: 1-595 & Putty Hill Ave, 1-695 & 1-95 and US 40 & Gunpowder Falls (Baltimore); US 1 & Tollgate and Abingdon Road & CSX Railroad (Harford); and MD91 & Patapsco River North Branch and Gaither Road & Patapsco River South Branch (Carroll).

1000 Shiphatona Hoay 1 Stade 200 1 Salberman, MS, 21(20) 1 T (410) 722-0000 P (410) 722-0288 Witnessentoning

and another than an include the delegation of the second transfer and t

GLOSSARY OF ACRONYMS AND TRANSPORTATION PLANNING TERMS

August 2002

- MDOT SHA is dedicating \$180.2 million to reconstruct the interchange of I-695. at I-70 to improve safety and capacity. MDOT SHA is also dedicating \$133 million to widen I-695 from US 40 to MD 144 to improve safety and capacity.
- . The Maryland Port Administration is partnering with CSX to reconstruct the 125-year-old Howard Street Tunnel in order to create double-stack rail access to and from the Port of Baltimore. Adjustments to several other bridges in Baltimore City are also included.
- . The Maryland Transportation Authority is continuing a \$1.1 billion project in Baltimore and Harford Counties adding two additional Express Toll Lanes on I-95 from north of MD 43 to north of MD 24. This project is funded with toll revenues.

Returning this year is an <u>interactive project map</u>, where anyone can view and directly comment on specific projects. The Baltimore Metropolitan Council, the BRTB's parent organization, also created a story map to help folks more easily learn about the development of this year's TIP.

Find the draft 2023-2026 TIP by clicking here. For more a more detailed overview of each project sorted by sponsor, click: Anne Arundel County | Baltimore City | Baltimore County | Carroll County | Harford County | Howard County | Maryland Port Administration | Maryland Transportation Authority | MDOT MTA | MDOT SHA.

Comments on the overall plan will be accepted through Publicinus, by email at 2023-2025TIP gosphicingut.com, or through social media using #BRTBListens. Check online for a full list of ways to submit comment. Members of the public are also welcome to join us for a virtual town half meeting on July 26 at 7 p.m.



AND THE PERSON NAMED OF THE PERSON NAMED IN COLUMN TWO IS NOT THE PERSON NAMED IN COLUMN TO THE

COMMENTS

www.baltometro.org/sites/default/files/bmc_documents/general/transportation/tip/23-26/23-26TIP_Comments.pdf





The Metropolitics Planning Corporations for the Ballimore Region

You could build a feet busway (and small statems & parting lots next to major arteries' scowing it. He need to add lanes to the actual readway) along the whole langth of the Bethway for less than it will cost to rebuild the 4-70/4-005 intentionings, and you would have increased capacity for the entire region, and for all colorers, not just people who adds to drive and who obscure to own and can afford to operate a car — all those criteria are actually a _shrinking persentage, all the population!

We've built more than enough freeways - it's time to improve mobility radically, and for _everyone _ by building radical, fast modes of transportation that every dependent on automobiles.

PETER SANTH potential contribution of the Santhamacountries of the Sant

Hells, The region's transportation priorities should reflect increased emphasis in public transid and a shift away from partia importation. Accordingly, the final Transportation Improvement Program for 2023-2026 should reflect tower spending on flighway Capacity especially and Highway Preservation, and greater spending on Transit Preservation than what is proposed in the draft plan. Thank you.

MICHAEL SCEPANIAE - STRONG TOWNS BALTIMORE OVERWINDLESSY

Thank you for providing the apportantly to comment, Regarding the 3003-2006 TRI, I'm very hustrated to use such a large percentage allocated to roadway expension ("Highway Capacity"), in my mind, that percentage should be nearzero, inclead, that allocation should go toward projects categorized as "Transit Capacity". But, for the next threeyears, no funds are going toward transit expensions. Name.

The Baltimore City East-West Bus Corridor assents pretty substantial, but the fact that it falls under "Transit. Preservation" speaks to how it will in on way more the framut needle. We must stop adding more highway miles. We can't alford to ensimple them. The highestory that we are on and which you, the BNC, inlend to continue pursuing in not systematic - facally or environmentally.

According to Strong Towns, the American John Pien "standing of Tri,000 miles of roadway already in poor condition. The bill would profy have modernood 20,000 off those miles, and that would take a discade in which time the backing of maintenance would be even bigger. The same with bridges. Our isodership identified 45,000 bridges already in a state of disrepair. Over a decade, they would fix only 10,000 of them. That's all "Maryland's transportation promities need to be reset in a significant way. That set should shart with the 2003-2026 Titl.

ZIN ZINIJA, ALIOCIATED STUDENT CONSACTS OF BALTIMORE CITY - DEFURNMENT BYWATCOM

The Baltimore Regional Triansportation Board (BRTB) is sharing a budget plan that will distribute \$4.19 billion in total access several regions (including Baltimore City), OF \$400,000,000 for Baltimore City specifically, SLEB will ge to profit and \$8.27 will ge to highway presentantation. This is 27 will ge to highway presentantation. This is a will be statement by the Associated Student Congress of Baltimore City (ASCRC), ASCRC is the student government program for Baltimore City Public Schools and reginaters this sity's 74,000 billiotents. We are an organization that was founded to advante for students and registary meet with the district school quant and elected officials to share student perspectives, with our good of creating positive Charge in our community.

1800 Wildelman Way, Sels 190, School, NO, F1730 F. Place of In-F12-0500 F. average breathing.

Wating Chy of Immedia have Assert Carlo, School Co, School Carlo, Co of Essen, School Carlo, Person Cyses, Carlo Carlo, School Carlo, Person Cyses, Carlo Carlo, School Carlo, Person Cyses, Carlo Carlo, School Carlo,



The Allaboration Planning Corporation for the Bullimore Region

There doesn't seem to be a prioritization of mais transit, to help improve insreportation for students. Helping improve travel times and routes for students is a main. This money can fund projects that directly benefit the puople of Battimore, such as sensing the Ked Cod project canceled provincing by Governor Larry Region.

We believe that increased investments in city transportation will not only ensure safety in our transportation, but also create less traffic and simpler transportation options for students. At tiell screenisies are changing and many students will be reveing later-increming transportation options, and overly series, it is impressive that our evening and new trainit pations be optimized to fit the residual of students at lost schools.

No many students have to get up early and get harmy late because they need to wellch between howelforms that have large artised windows and frequent delays. There have been subsided on the light sat, such as a decimate in such duling due to a vincings of aperatur. The red line plot year canceled despite to potential to help improve transportation for city residents. We want to push that the transportation in Battimore City needs the help of this budget give, and advocate for mean trainers.

Revieting the size of a student metro transit power for feedback on those psycholog options sected be equally powerful and help improve transportation in the city.

We also word this budget to be shared directly with families with inhore aged stillarum throughout the rate so their can provide their own hydrogen and provide the budget plan, whicher shared through the mappins office or through the shared, so that familian can directly provide budgets to a convey of some land.

MICHIEF 9

Every send going to highway expansion over dedicated highs of way public frames as not in Bellimone's facial solvening softening and the highways are leg enough - either there is competitive, the approxime should not be hole to make it because and the public of the could legger for 15 towns daws due to just more people off the could.

So much of the traffic could be abnoted with a time using effort to provide truly congretamine trends options to the nester area.

1. Comprehensive commuter half to all the insign studying burbs. Delings Mills has the subway terminus, but I'm willing to bet a huge swetter of the population in the eries is unadling to use it because of its long freathers. tack of maintenance, and lack of selets. But receive into reviving the subsequent by putting mounty on the trains and in the riskings and getting riskshifty up to people trust using it to get to each directions rather then being stuck on the belowy and congesting roads. The fight religion to Tenzmum and its reliability is a known jobs tins - make it reliable, get the headway down, and people will use it. Edgewood and Apendoon. got the MARC, all reduced service. How are people living in these towns supposed to commute vehicle to Bulbimons when trains often only run three times a day? Or not at all on weekends? Laurei gets, the Carolier line, how are the wealthy fulls there supposed to get to Downtown Bulbinone to spend money and invest inthe cities with eclinars on the weekends? By our, un its, like most people think, and then they need parting m the disemper that comprise valuable under real estate. But thata it. The rest of the earths need commuter othermotive. Elicot City reget and a light red terminus in a decade? Maybe? Columbia is probably too Fichto ever word to touch a truin, thats just a cultural timing. Over Rooms and Panadiena delicitely need year access, but it blooks go all the easy to Annepolis. Sure, the TVP cannot inverage the funds to publi antively new rull lines - that will have to come from state legislature - but there are some of underwood rull lines at over, hell the B&D museum into disenteren has grade separated united track right believed it. Imagina a

1995 Princeton Hop, Sale 1995, Systems, ed., 2 (200 ft Prince 615-71)-8388 W annual contraction of the State County South Section County, Section County, Section County, Section County, Section County, Section Sect



The Michiganitian Floreing Organization for the Bullimore Region

- short run light not train from the museum / shopping parter with stops at Carnell Park, in Landbeans, with a territory, at the St. Dones MARCY Just fix the existing track and build stations. Which is 42...
- 3. Which stone copy disdicated right of way fixed transit. R., report trains. Streetizers There is a transport for them this vibran and street an extraction of widely provided to Endors Hill, Fails France or Center after them you will be provided to the control of the cont
- 6. There are time if inter land proposals or time document, and notice of them are particularly impressive. If we want triving to be first class the way the Complete Streets entirence policies, we need protected the land want let people get process must of the city. Tons of streets are in self-of shape, rather than people ground an highway expension. If the BETB can't do anything to add in additional stands that it, needed, at feast spend that momey rederecting Complete Streets in the city to support bising as a first class obtain. Again, Fortland. They have bide bodies and all over now, and are travel within about a mink of disenturer or feeting to the influence of the city to support the plant what they managed there are down here? Parting of the receive piets supporting the attention.

Expending roads means more maintenance burden later for roads people become more dependent on because everything a built amount roads. We have to change course to restable between, we need to nice management in the things that will make people yet out of their says to solve the halfs, not put more of their in the road.

11995E/U DWITTE HEACHICASE WOMEN EAST, MARKENIN/DC

According Miss-Attained:

BACTIMON MARC RUSSS

BRITAGE

CEDAN LANC ENVIRONMENTAL JURNICE MANISTER

CONTRAL MARYLAND TRANSPORTATION ALLIANCE

Cutan Water Attron

CLINATE REALTY, BALTIMORE AND CHAPTER

CONLINOR FOR SAMETER GROWTH

Downtown Residents Advocacy Network (Swittwork)

HOWING COLARY CLIMITS ACTOR.

BUTTO BUTTON AND COUNTY

SANON NETWORK FOR SUSTAINABLES

MANGANO NEWSCRIPS

Marrone Sewa Cris

MSC DIMAN AUTHOR WING

THE FLIND FOR EINCKTONN, ENCELLANCE

TWEET CHOICES

There you for the apportunity to provide injust on the Draft 2003-2006 Transportation improvement Program (TPT) for the Balancom region. The TPF can be simply described as the first of regions throughoutston projects using Televial

** TOTAL PROGRAMMENT OF THE PROG



The Abstraces has Floreing Congestionated for the Bullimore Region

funds over the next four years. However, we believe it is engorated to each at this document not simply as a collection of individual projects, but as a program that reflects our region's transportation priorities.

Many of the underlighed organizations have submitted community for the region's last hap TWs. In the 2018 TW letter we wrote:

"Linghartumining, this Linght ToP dises not promotine agreeming in a using their will do amplitude but women the interviewne cross facility and states and use world. The CONDS-25 pendemic is lest assist crisis. Out find highlighted have black prouple and other communities of critics have been disapportionately improved by prior are questly. Meanwhite, the climate crisis continues to impair with the transportation sector as the reproduct laws survey of greenhouse gas environants. And the nation and economics observed and expression is all new jumps, due to devalute of compact taken and final use deviations designed to exclude and arranges to bairly present."

to the 2003 FP letter we referenced that provide and then wrote:

"These resilies have not fundamentally changed in the last year. Couple some improvements in gamiling by setepper, the 2012-2015 TVP is all fundaments from the last serving on final five infrastructure that exact educate name problems than it purports to solve in the previous TVP we need that the SLX billion for highway capacity are SSI times for S2 willow purports for intend capacity, its this principle are year deliver, for transit capacity, SSI times for S2 willow purposes of the highway capacity correspond 1000 pleases of billion deliver; mathematically specifies, the region is now question in the highway capacity correspond 1000 pleases to provide the purpose of the principle of the purpose of specifies and the state of the purpose. The corresponding of the region is now many driving. No increde Manyland was setting now high- for which while investigate a significant of the purphose."

Now for the Craft 2023-2028 TW we could be adoned those serve promounts vertication, and thely would still hald min. The 2023 TW still hop years differs for treats capacity or commonly risk passage, but \$500 million for my many passage aspectly, for fact, the one positive step that the BETS book in law year's TW, not adding any man for highway passage projects, has been revenued. The 2023 TW width fact new highway capacity property into the property property, before that this region is in a deep transportation hale and the first step in patting out of it is a put down the above.

We will the BATE to remain from the Crish 2005-2006 TP the four highway capacity projects issue in Table 6.7, As highlighted in our 2005 fetter, miny of the similar difficults who serve on the Sobril have expressed a beside to invest in a multi-model transportation system that reduces our dependence on zero. Sinfortunately, the examiny continues to full short of the restoric as entained of it the regional approxing priorities the BYTS approxims each year.

As regional busines, you have obtains to thereps the status pure. For exempts, the BBTB could use around before surface transportation funding for transit, time and parkets are infrastructure return their continuing its practice of spending them exclusions on made.

In Sect, Section RA of the Chart TM states. The TM is required to rate full advantage of the increased floodelity of Federal regiment utilization (FVRRA) and Federal Transit Advancements (FVRA) capture funds. ASCOT provides a "Subtravent of consumeration of that consideration of this provision (flooring funds) has been subtract in the development of all state indications." The has larged navious of Reside federal turbs are the basiconal interest in the federal regime (RMP) and the Surface It emportation flooring Fragman (FVRA), showever, according to the Subtraction flooring federal and the least federal super from EV 2023 through EV 2020, there are used 600P or STBG funds long flowed to

130) Windows Way, Selv 200, Authoria, MJ, Julia * Place (10-12-100) * and infrastrong Sings Christ International Control Cont



The Attitude Housey Cognitions for the Bullimore Region

If the respon date not take the recovery timp of recirciting from furth, every from extening roads and towards, and provide transportation, then we will protective on a business are used path that continues to hold this reproduces how reaching its full protectial accommodity, violately, and environmentally.

Heury Cook Henry cool (Figure Laser

I am very disapprompted in reviewing the 2023-2028 TP and blockinging that vert some group amount blown is need and flaghway experience and very, very 18th for active transportation network construction and maintenance. Having envisioned arms public comment and the 8FTR response, you have clearly been introduced by the conseque of indused demaind and the fact that building more linguisty results in review staffer. Also, you are stearly aware of the climate (into and are growing it by over prioritizing precise refuse transportation at the social of all other reviews if

I would salt on BRTE to change their sulfure and reflect the lephonhhip that our region needs for transportation othershiptions. Installable separate bits/pediatrice interthier in ALI statemy projects (including maintenance projects). A monatorium on highway subming or other projects that will increase total riselfs. Reclarge of streets and bridges maintenance to private safety and science for voluntable medicates.

As a regional transportation bound, there is after a decided lack of regional view for completing take and pedestrian coherens that connect residents to public transic, commercial distributions, etc. Special focus should be placed on projects that connect residents outside by lake pedestrian share-out rather than forcing users to foliose a consequence of enables. Funding individual projects that do not connect to entiring infrastructure does not address our resident needs.

I would like to see BETS set goes for the regestation at directing funding bounds active trend options and public transit until these areas nearly at least parity with extensions agend infractions.

Finally, I would also call on MTB to evaluate projects with a greater factor on contembring, financial as well as or contembral. New build property should include an articipated around maintenance cost projection and. If releases, patiential replacement logs at the end of useful tile.

Nos Sextoir Merou@berspidret.com

As the developers of the Superconducting Magnetic seviration (SCAMBILY) than system, Baltimore Wavnington Rapid Rail (BNRR) is committed to building a system that all improve the transportation landstope for the region

The SCNNGESV represe and provide later high-speed passenger rail service for thousands, diserting millions of use Vigo - and their hernful greenhouse gas pressions - from but injects. The replication is assessed expected from their act rip diservies will help Maryland actives by an quality goods, chulish for the service of our planet and future green store.

This project will bring more than \$30 billion in direct posteraction spending to the region. It will also open amples apportunities to develop expectating reduction, businesses, and premiate. This edds up to an unprecedented expectating for sustainable growth for the region. Not only will see benefit locally, successful development of the SCANASEV will serve as a blueprint for other region metopulitan arrays in the country to look to when developing fundamentally growth plans.

Time Chy of International Way, Sure SID, Authoria, MS, 21 EM F. House SID-72-6000 F. ann Enthropeaning
Sime Chy of International Arts. Review Carely, Exchange Carely, Correl Carely, Surely, Carely, Carely,



The Michigantikas Planning Commissions for the Bullingon Region

SWMR has evaluated parts of the 2022-2004 Transportation improximent program and provides the following community:

- The Description (pg. £31 of 471) should be updated to note that the Draft Environmental Angust Statement was consisted on sensory 15, 2021.
- The Description (pg. 3/31 of 4/31) indicates "No schedule of funding for further phosps have been identified."
 This should be applied to in effect that the priject has been averaged an additional 3/36 relifies in federal funding 134 million are awarded in March 2000 and 12 religion was awarded in Movember 2001.

We're glad to be included in the Transportation Information Program and Art Quality Conforming Delarromation, and back foreasts to useing the tracits.

Public Comments Received On Individual Projects

11-1402-13 Maconin Belog: Road Belog: over Magonin River.

JON KORIN BOOK (INSPIRALATE STARS)

Was Lane markings in the shoulders will fill a gap in that road which has bive lenes on either you of the bridge

11-2101-66 Pascus Taxasportance Contra

201 KDWW horn, jumpgrad sizes 25546

The project stock indicate standards are paths to provide upto ecoso so the propried transformation or time of finite.

13-2101-66 FARILL TRANSPORTATION CONTRA

Jos Munitir president/concest ref25403

It would be greatly appreciated if a dedicated title time could be allited in Reopete ruled at least to Ridgely. The sharman and algoe do NOT size traffic and it is extremely languages to state them. Spend has increased that to new paring. Tom, of 5 has been spent on advantage no one uses but restring for cyclists and take commuten other than sign. I have been setting to the county about the law has peer 10 years. I have for my life every time I stommade to work along Bartagete from Community they to Admiral.

11-3101-66 PARKET TRANSPORTATION CHATTR

Shoven Oncon annepote@hotmat.com 21118

As large as a "multi-control transportation person" includes the large string Beingdes, for all for it! We need to take a hard bulk at making being more proclaid beingdood from Anne Synamic Layers, and perso built from 10 days in Eprispo and Degrare WW about of the stores on making walking and bring a proofs of 10.

180 Mindress Way, Sale NR, bettered, MJ, 712M P. Hone & UNIX SHOW P. or a delignation of the Control C



The Abbrigged has Planning Commissions for the Bullimon Region

I gold HRVE to converent - though not an any link - to the area other as "less recome region", Equinded by RVE, Nie. 50, Chesterford, Hawkers, and Social Region Redge costs. I level in these for 24 years. Two MVD, The Midges, Ashers Farres, Drouppinton, North Niver Forest, Holden Viere Farm, or All, comprised of horses in the SVE-BOOK range? It is not contributed by a "live recome region" INT. These for a new denount?

11-2106-13 CONWAY ROAD BRIDGE OVER SITTLE PAYMENT RIVER

Streets Overv amaging the least com. 21118

I have right off Conseasy and hearithy enabytes shoulders and solowarks atting the bridge. There is a very wide shoulder are both sides of the bridge- stry simulative to cycling, and having it continue scruts the bridge-analytic by sery liquestrial.

12-2102-03 Elegyway Missoc Street's Print?

District Process Sweetingersessing 1912

This is a critical connection in the Balkimore Greenary Trails Senteum as each as the long distance hade of nettonal organizations. The East Coard Greenary and the September 1995 National Memoria Trail. Please must more hants into completing the related the gaze in at all three networks, and please promities a larger Balkimore Region Trail Nationals that debands into the commenting counties, with more trail connectionly to destinations, tolerals, and Asserts for all.

16-0436-13 British Rather and Deck Rationalists

Snum London stanboylohnem@ymelion 23043

This is how transportation manay ought to be spent. Maintaining not expending National

16-0436-13 BROOK BINAN AND DICK REPLACEMENT

Cificanosi Criette priviosigignol aren 2110.

would love it if this could also be pained with patternion access some it is very difficult for proper waiting or being to access the phopping area.

16-1410-41 Sementin Roses Fanceier: Bedens Land Passwer to Discaso Migh Roses

Stock Constant Shareholdshram@gmst.com 20003

Why is a community which is actually blassics and activable are we expanding lanes for cars? Build the most use lates for blass and patientness, improve interestions with staffs circles. The traffs in this area A) its never actually that except peak community hours B) Traffs and consistent by solution. Its results if you peer design and consistent use of traffic signish when thisy are not variancey. Share are more efficient traffic contain resistance to be had. Why in a

THE Windows Way, Sale Sills, Actions, MS, 2120 F. From J. D. E. Stratter F. was introduced in a company of the second process of the



The Michiganithus Phonoray Commissions for the Bullimore Region

simate charge reality are we expending capacity for cars? It just doesn't make serie. Maintain the infrastrutture you have the climb merhalit and had up an liabilities you work he able to mantain in the hature.

16-1410-41 Secretary Body February Backey Laur Percent to Carpert Mala Rosel

C Gramors Colette private allignations: 21113

Histing worked on this area for several search to tension with the traffic on SEP, White there is some congression during real hour, it is otherwise one a problem, so addition, adding another lake will only result to driven specially and new accidents. What this structs healy needs is the multi-size pathway. There are has storp along the distribution of the results are placed to any of the story. Safe ways to cross SEP are also returning. We the short lare and focus on the multi-size path undersal.

16-1410-41 SACHIDEN RIVER PARRIERY: BACKET LAND PARRIERY TO CARLAND MILLS ROKD

JONNESS offers investoff great com 21011

It is unmanablely and recibles to continue to writen made when the funding could be used to allowate congestion via trained and bilestiped facilities, included demand is real and would only server to congress this area even more. The planned shared use parts should stay, November, the most wildering should not

25-1801-41 I-95 Eavests Tox. Lives Northwood Extravols

COREY sammers (Publish sizes 21124)

We are easily specifying 1.1 billion distant greatly a quarter of all funding in the Baltimore region) on Lesus larve, but partly build proper DC (see transit? Our streets could be as this hierardy as Ansterdam with that sind of money. We could tasks the order real live, transferroring the region with that sind of money.

30-2501-82 DUNGALK MAURIC TERMINAL RESILENCY AND FLOOD MITIGATION REPROVIMENTS

Lane Somman yesterdynalism Tibit

I am a former Turner Station 640 21222 resident who worked with Port DERathmene (expensing, I stive this proestive approach to previously demage and potential too, of the at POE. Climate Change is real. Army Corps recently stomplished a hydrology study for Turner Station and determined that the same lends of protection is needed. HOPEPSULY it will get horbed. Take zone and stay rails.

\$1-2301-41 MD 2: US 50 to Amious Roke

ANDWWIGUS

This product does not address the falling intersection of NO 2 @ College Parkway (but to the north of this CP).

100 Montes Way, Link ND, between M. F. F. M. F. House G. W. T. H. F. Free at 10-12-1000 F. even deliquencing of the manufacture Cont., between Cont., Cont. Cont. Cont., State Cont., State



The Michigantifica Planning Commissions for the Bullimore Regio

61-2301-41 MO 2: US 50 TO AMOUR ROAD

Jos Koron keen profignatione 21146.

There should be a shared-use put? instead of side-sale from the BEA fool to Rt 3.

61-2302-41 MD 3: WAUGH DWHI ROAD/RESEL ROAD TO M032/1-97

Steven Overs annapolo@hotmol.com 21118

I troud this south every single day! A third lane equal to higgly iteraficial in allestating some of the byttlenecks along that structural flows 3.

63-1704-13. US 1: BROOK REPLACEMENT IN HT CSX

Assessed Daylor abeptivate@gran.com 21227

To start, I really want to their you for the work you do have. I believe this aspect of government is to crucial yet not really as recognized by the public as it should be

Furgive rise if a recommendation of the globals of this project build being that you consider extending the false land from the Hardware Recommendation of the false land from the Hardware Recommendation of the false secretarily and secondation of the false secretarily appeal to the total only land and an extendibly and even foundation for could not be even false.

Also are the topic of the labe lanes I also feel the resol to bring this up. This alignment will be much larger but I ask that I pas hear the rule. If not for this plan their the next assembly possible, And If this is past completely usually of your production their please at least complete the design implications. The lake forms at the Milethorpe Marc March and using that animal section of Route I are not assembly a security consists rath. At this plane they asset trust is as sense at inversariable, a districted take lane for each disease. However the biggest issue the forced in the fact that this lates are between the ruled and shoulder. That deserve the biggest issue the found is the fact that the lates lanes are between the ruled and shoulder. That deserve implies the late acts as a buffer for parked care, which essentially rules are the safety of cyclics, of people, lass reluxable than a period care. Worse yet there's not buffer for the lates the safety of cyclics, of people, lass reluxable than a period care. Worse yet there's not buffer for the lates that said, all it has is the Airches of a period lane has for a Aircept rous. Went really most care will give for the lates that lates in the Airches and powerful animal three lates with a first in the design regions the discontaining of people force acts are placed to the first state states, if ever, has remember using these lates yet there is an error understanding force or as going to just lated the force between the beginning or a care as going to just lated the force that is a people to be an exist to it. Personally to search search as any life, but it dissolutely links my heart to yet the force as a policy for a second and the receive executive and the second executive and the secon

About her weeks ago if witnessed the hamble adhered to a cyclist being lot by a car while using these lesss custofier to seemed lies they were about to use the ort serior as all to get across the bridge sensite there not being any real accessibility for cycling. The cyclind see on clear agains, the driver was during her being any real accessibility for cycling. The cyclind see on clear agains, the driver was during handled to find themself in this shadow, and the cops there are not seemed to phase that postupon while along their beat to help the equind must. The first thing that came to me was furl, just complete arguer of the cyclind access of all that if the core is no understand that them may be a see to prevent the force apparent gapon.

130 Minimum Way, Lieb ND, Antonio, MJ, 2130 F. Price #10-723-0000 F. even biologostology. Name On all instantia Anna March Care, Antonio Care, Carel Carel, Nather Carel, National Carel, Name Anna (Carel, Name Anni Carel, Name Anna (Carel, Name Anna (Carel)).



RESPONSE TO COMMENTS

www.baltometro.org/sites/default/files/bmc_documents/general/transportation/tip/23-26/23-26TIP Comments BRTBResponse.pdf



SUMMARY OF PUBLIC COMMINTS AND BITTS RESPONSES.

SUCKED Associate and a President Physical Acts of the Control of t

Many of the comments below are shortened for purposes of space. The full set of comments was shared with all BRTB, Technical Committee, and interagoncy Consultation Group members and are also located on the BMC metasts.

Let us say up front that we are very appreciative of the effort so many individuals and organizations have gone through to review materials and send in comments. This is informative for all of our members and does have an impact on the planning process. As in customery for the BRTB, we share all comments and responses with everyone who commented as well as on the BMC website and include them in the final TIP and Conformity Determination documents.

Baltimore-Washington Superconducting Maglev (SCMAGLEV) Project - Neb Sertau - Baltimore
Washington Rapid Rail

The description (pg. 321) should be updated to note that the Draft EIS was completed on 1/15/2021. The description (pg. 321) indicates "No schedule or funding for further phases have been identified." This should be updated to reflect that the project has been awarded on additional \$25M in federal funding. \$24M was awarded in 1/2020 and \$2M was awarded in 1/2020.

BRTB response Thank you for the additional information. The project description has been revised on both points and will be reflected in the final goodment.

2. Conway Road Bridge over Little Pataxent River - Steven Onkert

I heartily endonce shoulders and sidewalks along the bridge. There is a very wide shoulder on both sides of the bridge - very conducive to cycling, and having it continue across the bridge would be very beneficial.

BRTB response: Specific design will be determined during the project, however accommodations will be made for binyclisht and pedestrians. Design is currently in the schematic design phase and is expected to be complete in 2024. Anne Arundel County anticipates holding a public meeting after some development is complete, around 30%. This is articipated to occur around February or March 2023.

3. Dundalk Marine Terminal Resiliency and Flood Mitigation Improvements - Larry Bannerman

I kne this proactive approach to preventing damage and potential loss of life at the PGB. Climate Change is seal. Army Corps recently completed a hydrology study for Turner Station and determined that the same kinds of protection is needed. HOPEPULLY it will get funded.

BRTB response. Thank you for your support for the Dundalk Marine Terminal project. This project is currently in the procurement stage with construction anticipated to begin in late spring or early summer of 2023.

The Turnet Station analysis was completed under the Ficodpisin Management Services (FPMS) Program and included mapping and assessment of existing stormwister infrastructure, stormwister modeling with regards to flooding for existing conditions and a variety of rainfall events. It also included modeling and mapping for sea level rise and potential sainfall oceratios as well as evaluating measures for reducing flood risks to buildings, bridges and roadways.

Funding would have to be secured under other federal aid programs or by another non-federal sponsorsuch as Baltimore County.

4. Greenway Middle Branch Phase 2 : Daniel Paschall - East Coast Greenway

This is a critical connection in the Baltimore Greenway Trails Network as well as other long distance trails of national significance. Please invest more funds into completing the rest of the gaps in all of these metworks, and please prioritize a larger Baltimore Region Trail Network that extends into the surrounding counties with more trail connectivity to destinations, trainst, parks, and homes for all



SUMMARY OF PUBLIC COMMENTS AND BITTS RESPONSES

OUT STOCK Tourished Stocker Stockers and Physical New

BRTB response: Raitimore City DOT is currently advancing design work on the northern segment of the Battimore Greenway that will close the gaps between the Herting Run Trail, Druid Hill Park, and Leakin Park. The City is monitoring grant opportunities and other programs for funding to continue to advance the progress on the stall network.

Beginning in fall 2022, BRTB will lead an effort to develop a Vision for an Integrated Regional Bicycle Network in coordination with member jurisdictions. The plan will focus on developing a regional bicycle and shared use facility network that will improve regional connectivity, safety, and mobility by increasing access to jobs and other daily activities and providing transportation and recreational opportunities.

BRTB will also continue to support the realization of the Petapsoo Regional Greenway, a 40-mile, shared use that sunning through the Petapsoo Valley from Baltimore's Inner Harbor to Sykesville in Carrol County, by premoting coordination between jurisdictions and leading preliminary design efforts for trail segments in partnership with member jurisdictions.

5. Howard County Bridge Repair and Deck Replacement (BRDR)

Shaun Lahmann - This is how transportation money ought to be spent. Maintaining not expanding tabilities.

BRTB response, in addition to the generic BRDR projects in Howard, Baltimore and Harford Counties, there are nearly 30 individual bridge repair or replacement projects within the Baltimore region identified in the 2022-2026 TIP.

C Gelwicks - Would lave it if this could also be paired with pedestrian access since it is very difficult for people walking or bitting to access the shopping area.

BRTB response: Each bridge repair or replacement is evaluated to determine the fessibility of adding pedestrian and/or bicycle facilities. In many cases this can be accomplished through the addition of wider shoulders capable of accommodating bicycles and pedestrians. Projects that are in the beginning concept stages typically provide the public with the opportunity to provide comments on the specifics of the proposed design.

6. Magothy Bridge Road over Magothy River - Jon Korin

Bike Lane markings in the shoulders will fill a gap in that road which has bike lanes on either side of the bridge.

BRTB response: There appears to be available space on the structure to provide marked bicycle lanes.

Anne Arundel County Traffic Engineering will review this request.

7. Parole Transportation Center

Jon Korlin - The project should include shared-use paths to provide safe access to the proposed transit center on bike or foot.

Jon Mueller - It would be greatly appreciated if a dedicated tike lane could be added to Bestgate Road at least to Ridgely. The sharrows and signs do NOT slow traffic and it is autremely dangerous to size there. I have been writing to the county about this for over 10 years. I fear for my life every time I commute to work along Bestgate from Generals Hwy to Admired.

Shaven Onken - As long as a "multi-model transportation center" includes bike lates along literapate, the all for its two need to take a hard lock at making biking more practical throughout Anne Anundel County. Just came back from 10 days in Europe and they are WAY shead of the curve on making wisking and biking a priority!!!



SUMMARY OF PUBLIC COMMENTS AND BITTS RESPONSES

SUPPLYING A CONTRACTOR OF SUPPLY PROPERTY AND ASSESSMENT OF SUPPLY ASSES

BRTB response: Per the County's Bicycle Map and the recommendations of the Perole Mobility Study, shared-use paths are planned along Housely, Bestgate and Generals Highway leading to the Perole Transportation Center, While "offsite" access improvements were included in a RAISE Grant application, they would likely be part of a separate construction project.

Additionally, there is a small segment of Sextgate Road that currently has an existing shared-use path.

E. Snowden River Parkway: Broken Land Parkway to Oakland Milts Road

Shoun Lehmann - Why in a community which is actually bleadle and walkable are we expanding lanes for cars? Build the multi-use lanes for bikes and pedestrians. Improve intersections with traffic circles...don't overbuild and load up on liabilities you won't be able to maintain in the future.

C Gelwicks - While there is some congestion during rush hour, it is otherwise not a problem. What this stretch yield needs is the multi-use pathway. There are bur stope along this stretch with no sidewalk to get to any of the stores. Safe ways to cross SAP are also missing. No the third lane and focus on the multi-use path instead.

Jecardo - It is unmicessary and reckless to continue to wider roads when this funding could be used to alleviate congestion via transit and bike/ped facilities. The planned shared use path should stay, however, the road widening should not.

BRTB response: Howard County feels this improvement best serves a range of transportation functions and is being designed to meet both ourselt and projected traffic demand, and will be delivered in phases based on both demand and available funding. The project is not peoposing to change the current signal based intersection design approach since the county has already invested in this more cost affective approach.

This project will also include a shared-use-gath and bus stop improvements that will be delivered as part of the county project as well as private sector development projects on the comidor.

9. MD 2: US 50 to Arnold Road

Jon Korin - There should be a shared-use path instead of sidewalk from the S&A Trail to Rt. 2.

BRTB response: This project is in the beginning of concept design which provides the public with the apportunity to provide comments on the specifics of the proposed design during the process. Options for connections to the BAA Trail will be evaluated.

Anonymous - This project does not address the failing intersection of MD 2-(0 College Parkway)

BRTB response. The current project will take improvements to 30% design by summer 2023. MDOT SHA's: Transportation System Management and Operations (TSMO) System #3 dose include the MD 2 confider from US S0 to MD 100 and MDOT SHA, in partnership with Anne Asundel County, will continue to address Hauses and develop solutions for segments along MD 2.

10. MD 3: Waugh Chapel Road/Riedel Road to MD32/1-97 - Steven Onkers

I travel this route every single day! A third lans would be hugely beneficial in alleviating some of the buttlenecks along that stretch of Route 3.

BRTB response: Therit you for your support of this project which does include a third through lane in each direction. Cumently this project is only funded for 20% design while handing for final design and construction is waiting to be identified.



SUMMARY OF PUBLIC COMMENTS AND BITTS RESPONSES

No. 6200 Science at the State of State

11. US 1: Bridge Replacement over CSX - Abraham Drude

Consider extending the bike lane from the Halethorpe Macc Station on US 1, on to the bridge, and up to the Guinness Brewery. That would add an extremely valuable element of accessibility and even touristy appeal to the location/stea. The possibilities that could lay a foundation for could not be overstated.

Newby on US 1

The bike lanes at the Halethorpe Marc Station and along that entire section of US 1 are not , safe. The biggest issue (ive found is the fact that the bike lanes are between the road and shoulder. That dynamic implies the bike lane acts as a buffer for parked cars, which essentially makes the safety of cyclists, of people, less statuble than a purked car. Worse yet there's no buffer for the bike lare itself, all it has in the 4 inches of a painted lane line for a 40 mph road. This flaw in the design language absolutely discourages people from using the bike lanes.

BRTB response: The original structure, built in 1930, was rated in poor condition. The new structure includes wider lanes and 3 foot shoulders allowing cyclists to more safety travel along US 1, which is a "single the road" facility.

Due to the increased pedestrian activity associated with the Duinness Open Gate Brewery, the extension of sidewalk from Clark Soulevand to the Brewery was added to the project.

MDOT SHA considers access and mobility for all users in the design of projects. Your comments will be forwarded to the MDOT SHA District 4 office which will reach out to discuss your safety-related concerns along US 1.

MOOT MTA notes this refers to infrastructure off of MOOT MTA property, therefore these is a kind to their sole. MOOT MTA does support bike connections to all of their rail stations, including MARC, and bles to support that connectivity with bike perking, and with the expanding shifty to bring bikes on the train. MDOT MTA participants on the BRTB's dicycle and Padestrian Advisory Group and also on the Patiessoc Regional Greenway planning beam.

BRTB continues to support the realization of the Patapsco Regional Greenway (PRG), a 45-mile, shared use trail running through the Patapsco Valley from Baltimore's inner Harbor to Sykewille in Carroll County. BMC recently led positionary design of the PRG trail segment from Elizidge to Guinness Open Gate. Brawary, BMC is also embatking on preliminary design of the PRG trail segment from Guinness Open Gate. Brawary to Southwest Area Park which will include analysis of connections to the Patapsco Light Rail Station.

12. I-695/I-70 interchange - Rolf Sjogren

This does not need to be re-built, to the tune of hundreds of millions of dollars. The only thing that might possibly make a difference on the Beltway is if you built a fast, convenient transit option paralleling it, with parking lots at each stop. Another main cause of congestion on the Beltway is actually the non-surforcement of the speed limit (speed cameras please), so there are fender-benders which tie up traffic almost on a daily basis. You could build a fest busway (just small stations & parking lots next to major artistics' obsoling it.

BRTB response. This project in part of Governor Hogan's Traffic Relief Plan to improve traffic operations in the Baltimore region. The 1495 and 1-70 "Triple Bridges" esterchange was constructed in 1965 and carries much more traffic than the original design intended resulting in congestion and travel delays. While the bridges within the incentising remain structurally sound, they are nearing the end of their structural life and need to be replaced. Due to the unique configuration of the interchange, which stacks three levels of



SUMMARY OF PUBLIC COMMENTS AND BRTB RESPONSES.

Shift from the community franchisms from and the formand or facility from their free

roadways and bridges one on top of one other, it is not possible to make the necessary improvements without impacting the entire interchange.

Congestion on 1-695 primarily is due to increased demand during peak travel times. MDDT SHA is currently modifying and repurposing the existing shoulders on the inner and Outer Loops of the Beltway between 1-70 and MD 43 to create an extra travel lane in each direction to alleviate recurring and non-recurring (incident relaxed) congestion.

13.1-695: 1-70 to MD 43 - Januardo

With an estimated cost of \$180 million why does the state insist on building more and more lanes? More lanes do not fix traffic this induced demand is seen in cities across the country (LA, Houston, Daffax, etc.). This would only serve to cause more congestion and more pollution during a climate crisis. Funding has to be reclirected from road wildering projects like this to more tobust public transit.

BRTB response, Using the shoulders on I-695 during peak travel hours is an example of how MDDT SHA has begun to emphasize operational approaches to addressing traffic congestion, as opposed to the traditional approach of adding lanes. This project will modify and repurpose existing shoulders on the inner and Outer Loops of the Baltimore Betway (I-653) during peak travel times, in lieu of roadway widening. Part-time shoulder use (PTSU) is a Transportation Systems Management and Operations (TSMO) statingly that utilizes technology-based solutions to optimize the performance of existing facilities in a costeffective manner. Retrofitting shoulders for part-time use preserves the shoulder during most hours of the day and is not a permanent conversion of the shoulder to a full-time travel lane.

14.1-95 Express Toll Lanes Northbound Extension - Corey

We are easily spending 1.16 (nearly a quarter of all funding in the flattimore region) on Laxus lanes but can't build proper DC-like transit? Our streets could be as bike friendly as Amsterdam with that kind of money. We could build the entire red line, transforming the region with that kind of money.

BRTB response: Regarding the I-95 Expects Toll Lance, nearly coverity percent of the funds under the highway capacity category in the TIP go to this one project being advanced by the Maryland Transportation. Authority using Toll Revenues. This project is in the TIP for air quality purposes only.

The I-95 comidor is a major East coast trade and travel comidor and in this region supports multiple activity centers, distribution facilities, sixports, and the Port of Baltimore.

15. Transit for Baltimore City Students - Zen Zineer - Associated Student Congress of Baltimore City (ASCBC)

There doesn't seem to be a prioritization of mass transit, to help improve transportation for students. Helping improve travel times and routes for students is a must. We believe that increased investments in city transportation will not only ensure safety in our transportation, but also create less traffic and simple transportation options for students. Revisiting the idea of a student metro transit council for feedback on these expanding options would be equally powerful and help improve transportation in the city.

BRTB response: MDDT MTA is currently working with Baltimore City Public Schools and the Flund for Educational Excellence to establish a Youth Advisory Council starting in the 2022-2023 Academic Your.

16. Transit and Bike/Pedestrian - Melenie S

Comprehensive construiter rail to all the major outlying buries. More inner city dedicated right of way fixed transit. If, more trains. Streetcoard. There are like 3 bike lane proposals in this document is Baltimore City, and none of them are particularly impressive - if we want biking to be first class the way the Complete Streets ordinance ordains, we need protected bike larves that let people get across most of the city.



SUMMARY OF PUBLIC COMMENTS AND BITTS RESPONSES

The second of the Control of the Con

BRTB response: The draft 2023-2026 TIP is the list of regional transportation projects requesting federal funding in the near term. The BRTB recognizes that the transework of the TIP does not help the public to identify other important transportation priorities. To plan for future transit options, the logist transportant transportation priorities. To plan for future transit options, the logist Maryland Fasconal Transit Plan, prepared by MDOT MTA, identifies short, mid, and langer-term opportunities to implement transit along 30 regionally significant contidors. There is a multi-agency team in place to implement recommendations from the plan, in addition to the east-west and north-south contidors MDOT MTA is currently advancing, the BRTB is currently conducting a pilot transit fractionality study for a mid-opportunity contidor identified in the RTP from BWI to Columbia. Potential bransit modes will be identified in each of these studies based on indentific, connections to employment and other factors. Funding was approved in the SRTB's Unified Planning Work Program (UPWP) to conduct additional feasibility studies at the conclusion of the pilot study.

The TIP includes multiple projects throughout the region that include bloycle competible shoulders, shared, use picture, and/or separated bloycle facilities and many bridge projects that include shoulder width determination to be completed during design. As bridges are replaced, MOGT SHA evaluates bridges for upgrades to include sidewalks and broycle facilities.

Another place in the TIP to lock for bicycle projects is under MDCT SHAs Transportation Alternatives Program. A number of bicycle projects are also under consideration for the Transportation Alternatives Program with bicycle and pediestrian grojects funded in previous years including the MDCT ATTA led Parapasco Pediestrian Bridge Connection that includes \$780,000 to design a bicycle and padentrian connection between Charry Hill and the Patapasco Light Rail Station that borders Southwest Area Plack. While the TIP is specifically to identify requests for federal funding, another source of funding outside the TIP is the MCOT SHA managed Kim Lamphier Bikoways Network Program.

The BRTB is committed to insproving bicycle and pedestrian safety and access across the region. These set a number of bicycle projects in the planning stage with support in the current UPWP including the Concept Plan for Bicycle and Pedestrian Improvements Along US at (InJaski Highway) in Harford County and the preliminary design of the Passpaco Regional Greenway (PRG) from Guinness Open Gate Breway to Boothwast Area Park.

17. Overall policy and project selection — letter jointly submitted by the following organizations: 1198@EU United Healthcare Workers East, Manyland DC, Adustion Med-Atlantic, Battmore MARC Riders, Bitemore, Cedar Lane Environmental Justice Ministry, Central Manyland Transportation Afrance, Clean Water Action, Climate Reality, Battmore Ana Chapter, Coalition for Smarter Growth, Downtown Residents Advocacy Network (Battmore), Howard County Climate Action, Individual Howard County, Labor National Excellence, Transit Choices

As highlighted in our 2021 letter, many of the elected officials who serve on the Board have expressed a desire to invest in a multi-modal transportation system that reduces our dependence on cars. Unfortunately, the reality continues to fall short of the shetoric as evidenced in the regional spending priorities the BRTB approves each year.

We ask the BRTB to remove from the Craft 2023-2025 TIP the four highway capacity projects listed in Table II-2.

The two largest sources of Resible federal funds are the National Highway Performance Program (NHPP): and the Surface Transportation Block Grant Program (STBG). However, according to the tables summarizing federal and for each fiscal year from FY 2023 through FY 2026, there are zero NHPP or STBG funds being flaved to transit.



SUMMARY OF PUBLIC COMMENTS AND BITTS RESPONSES

MATERIAL TO A CONTRACT OF THE PROPERTY OF THE

BRTB response: While there are a number of highway expansion projects in the TiP, it is a far ory from just 5 or 10 years ago. There has been a closely shift bound on equitable, multi-model transportation system for a number of years that its supported by a finde range of state, regional and local planning studies. That said, there is much progress will to be made. Planning studies are underway that will ensure transit capacity projects are included in upcoming FIPs. To plan for future transit options, the Certifical Maryland flegional Transit Plan, prepared by MDOT MTA, identifies short, mior, and longer form opportunities to implement transit along 30 regionally significant confiders. There is a multi-agency team in place to implement recommendations from the plan, in addition to the east-sect and north-south confiders MDOT MTA is currently advancing. BRTB is currently conducting a pilot transit flexibility study for a mid-opportunity confided identified in the Plan from SWI to Columbia. Potential transit modes will be identified in each of these studies based on kidenship, connections to employment and other factors. Funding is approved in the BRTB's Unified Planning Work Program to conduct additional flexibility studies at the conclusion of the pilot.

Regarding the continent on no new highway projects in the last TIP, II of the 4 projects were included as planning studies under Anne Arundel County and continue this year under MDOT SHA. For MD 2 there is a request for a continuous third lane, but the project also adds sidewalks and a connection to the S&A Trail. Additionally, the County Increased service on the Gold Line Extension which parallels MD 2. Similarly for MD 3, in addition to a third lanes there is a shared use path, sidewalks, choosingles and improved service on the Corton Express. For MD 214 there is a sitio a shared use path, proposed and currently trainst via the South County Call in Ride. These projects, which support not just motories but also pedestrians, cyclists and trainsit users, have been on the books for many years and have a commitment to recyclimized.

We thuly appreciate your support for transit and other modes of transportation. The transit projects that were implemented this spring along MD 2 and MD 3 were sourced from the Central Maryland Transit Development Plan. Additional funding must be provided by MDOT MTA through the Locally Operated Transit System (LOTS) program for operating in order to accelerate more of the priorities within this plan and other transit plans. Capital funds are decloated to construction projects while operating funds are obtained through separate formula authorizations and distributed based on the sales's discretion. We would also encourage you to activity participate in the five-year transit development plans that are being funded through grants from MDOT MTA. These plans guide the expansion of operations and budgets at the local level.

The Maryland Department of Transportation is aware of the Residity of certain PHWA fund sources that allows transferring between loadinary and transit capital needs. MDOT stones to balance capital needs across modes and her, and will, use similar flexibility as needed on a case by case basis. MDOT, with BRTB approval, flexes millions annually from the Congestion Mitigation and Air Quality (CMAQ) program to MDOT MTA and additional funds are flexed from the Transportation Alternatives (TA) program to MDOT MTA MOOT has influent such a transfer of STES funds in the past and depending on the needs. MOOT could again transfer STEG funds for a significant project need in the Ballimore region.

18. About direction of BRYB - Henry Cook

I would call on BRTB to change their culture and reflect the leadership that our region needs for transportation infrastructure, include separated bike/pedestrian infrastructure in ALL roadway projects (including maintenance projects). A moratorium on highway widening or other projects that will increase sofal traffic. Redesign of streets and bridges mainteined to prioritize safety and access for vulnerable road users.

As a regional transportation board, there is also a decided lack of regional view for completing bike and pedestrian hetworks that connect residents to public transit, commercial destructions, etc. Special focus should be placed on projects that connect religibleshoods by bike/pedestrian short-cut rather than forcing



SUMMARY OF PUBLIC COMMENTS AND BITTS RESPONSES

Mathematical States and Supering States and Transport of the Action of the Control of the Control

users to follow a car-based road network. Funding individual projects that do not connect to existing infrastructure does not address our region's needs.

I would like to see BRTB set goels for the organization at directing funding lowerds active transit options and public transit until these areas reach at least parity with automobile-based infrastructure.

Finally, I would also call on BRTB to evaluate projects with a greater focus on sustainability. Triancial as well as environmental. New build projects should include an anticipated annual maintenance cost projection and, if relevant, potential replacement cost at the end of useful life.

BRTB response: The MDOT SHA "Policy for Accommodating Sicycles and Pedestrians on State Highways", included in the Bicycle and Pedestrian Guidelines Issued in May 2007, states that, "The State Highways", included in the Bicycle and Vester Highways Administration (SHA) shall make accommodations for bicycling end weaking a routine and integral element of planning, design, construction, operations and maintenance activities as appropriate." It is MDOT SHA's policy that all projects on state highways are required to be evaluated for the potential to include or improve bicycle facilities to the maximum extent feesible based on design guidance provided in the Bicycle Policy & Design Guidelines released in January 2015.

There are various policies for each jurisdiction in relation to locally managed roadways.

Referring to our LPWP, or work program, we are in the second phase of developing a Climate Change Toolkit for our members, there is a task to help integrate Connected and Automated Vehicles into local planning, and an effort to streamline Electric Vehicle changing stations throughout the region. Last year the BRTB completed a study looking at possible barriers in the transportation system to supporting healthy communities. A email grant program recently funded design studies for take and transit projects in Annapolis and Baltimore City. Additionally, the BMC just hired a planner to focus on multi-model topics. This position will augment current staff in those areas.

Beginning in full 2022, BRTB will lead an effort to develop a Vision for an integrated Regional Bicycle Natwork in coordination with member jurisdictions. The plan will focus on developing a regional bicycle and shared use facility network that will improve regional connectivity, safety, and mobility by increasing access to jobs and other daily activities and providing transportation and recreational opportunities. During 2022, RMC purchased a sidewalk dataset covering the entire region that will be used for a variety of Taska, including major gaps that need to be addressed.

19. Too much highway, not enough transit

Michael Scepaniak - Strong Towns Baltimore - I m very flustrated to see such a large percentage allocated to Highway Capacity, ... should be near zero. Instead, that allocation should go toward projects categorized as Transit Capacity, The Baltimore City last-West Bus Corridor sounds pretty substantial, but the fact that. It falls under "Transit Preservation" speaks to how it will in no way move the transit needle. Maryland's transportation provides need to be reset as a significant way.

Peter Smith: The region's transportation priorities should reflect increased amphasis in public transit and a steff away from car transportation. Accordingly, the final Transportation improvement Program for 2003–2026 should reflect lower spending on Highway Capacity especially and Highway Preservation, and greates spending on Transit Preservation than what is proposed in the draft plan.

Brian Seel —how on earth, in the year 2022, are you still putting so much of the budget toward additional today capacity for mostly single occupant vehicles, instead of for mass transit, or low carbon options like walking or biking facilities.

Henry Cook - I am very disappointed that vest sums are programmed towards road and highway expansion and very, very little for active transportation network construction and maintenance. Having reviewed prior



SUMMARY OF PUBLIC COMMENTS AND BITTS RESPONSES.

JEEN AND VANCOURAGE STREET, THE PROPERTY OF

public comment and the SRTB response, you have clearly been introduced to the concepts of induced demand and the fact that building more highways results in more traffic. Also, you are clearly sware of the climate crisis and are ignoring it by over-prioritizing private vehicle transportation at the cost of all other modes of transportation.

BRTB response: The draft 2023-2026 TIP does not reflect all transit ovestments in the region since it only includes the projects requesting flederal funding in the near term. The BRTB recognizes that the framework of the TIP does not help the public to identify other important transportation priorities; many current and ongoing projects and new sources of funding are summarized below.

To gian for future transit options, the Central Maryland Regional Transit Plan, prepared by MDOT MTA, identifies short, mic, and longer term opportunities to implement transit along 30 regionally significant contidors. There is a mutil-spericy team in place to implement recommendations from the plan, in addition to the east-west and north-south conidors MDOT MTA is currently advancing, IRTIS is currently conducting a plot transit feasibility study for a mid-opportunity control in the Plan from SWI to Columbia. Potential transit endes will be identified in each of these studies based on ridership, connections to employment and other factors. Funding is approved in the BRTB's Unified Planning Work Program to conduct additional feasibility studies at the conclusion of the pilot.

BMC staff is also reviewing projects for the fraçally constrained Long-Range Transportation Plan. An unprecedented 60 transit projects were submitted of high, medium and lower priorities by SRTB trembers and MDCT MTA. These cambidate projects will be evaluated using updated selection criterial prepared by BMC staff and approved by the SRTB. We welcome your participation in the preparation of <u>Sanifactory</u> 2050: <u>Adapting to the Challenges of Tomorrors preparation activities.</u>

The Rebuilding American infrastructure with Sustainability and Equity (RAISE) Transit Priority Project — or RAISE Project for short — is a collaborative effort between Maryland Department of Transportation (MDDT MTA) and Sattimore City Department of Transportation (RDDDT). The RAISE Project proposes enhancements to the City, Ink Silas and City, Link Orange lines to provide faster, more reliable transit and improved pedestrian safety along the 20-mile contidor extending from the Western terminus of CMS in Sattimore County through Baltimore City and ending at the Eastern Terminus of Fox Ridge in Sattimore County. The Project will immance access and mobility to essential services, Jobs, neelth care, and schools along the cortidor. It will evaluate more than 10 miles of Dedicated Sus Lanes (DSLs), Transit Signal Priority (TSP), neel-time signage, upgraded bus shelters, enhanced pedestrian and bloycle safety, and installation of additional electric vehicle changing stations along the project corridor. The angoing \$50 million RAISE Project is financed through a combination of Federal, State, and local funding.

in addition to the RAISE grant, MDOT MTA has announced the launch of its Fast Forward: Customer Experience Enhancement Project, a \$42 million initiative funded by the passage of the American Rescue Plan Act of 2021. Fast Forward is a wide-vanging effort that focuses on improving transit reliability, travel times and outdomer safety and access, with the overall goal to enhance the MDOT MTA passenger's complete transit expellence from door to door.

There are three ongoing Fast Forward corridors:

- Charles & Light Street Sus Lane Pliot (Conway St. to Saratoga St, and Pratt St. to Lombard St.)
- . Harford Avenue Bus Lane Pilot (Forrest Ave. to Biddle St.)
- York Road Bus Lens Pilot (Radnor Ave. to Bellona SI)

MARC Updates

 Riverside Heavy Maintenance Building - Construction on the MARC Riverside Heavy Maintenance Building is now under way. This will free up existing shop space for PMs and require, improve operational efficiency and reduce rolling stock downtime.



SUMMARY OF PUBLIC COMMENTS AND BITTS RESPONSES

No. of the Contract of the Con

- Mertins Yard Expension Supports future service expansion and other major projects including the replacement of the B&P Tunnel
- Frederick Douglass Tunnel Replacement program will triple sepacity and increase travel speeds.

Recent Eurmarks include:

- So million for Bathimore Penn Station Facility Improvements Complements the Amtrak and Penn Station Partners projects that will enhance platform scoein, station capacity, and passenger amenities, while restoring the historic Baltimore Penn Station building and complex to a State of Good Repair
- \$1 million for Electric Locomotives -Specification development for replacement of MARC's six HHP-8 electric locomotives, which are now approximately 21 years old and need to be planned for replacement as they reach and of life. MTA intends to procure rolling stock that will allow for MARC number output as they reach and of life.

Run-Through Service & Closing the Gap.

- Service to Celaware The goal to extend MARC service 20 miles from Penyville, MO to Newark, DE. Proposed pilot service of 2 AM and 2 PM trains from Penyville to Newark
- Service to Virginia The goal is to extend MARC service if miles from Union Station in DC to Alexandria, VA. Proposed pilot service of 2 AM and 2 PM trains in Alexandria, VA.

Please refer to htm (and a Commissional Transportation Program (CTP) for a full picture of MOOT MTA's aw year capital budget from FY 2022-FY 2027, beginning on poll page 167. The backborre of the CTP is state funding and these is considerably more funding for transit than the federal funding that appears in the 19.

20. Parole Transportation Center - Steven Onkert

On the map, the area noted as "low income region", bounded by 1-97, Rts. 50, Chestertield, Hawkins, and Bacon Ridge ranch. Twin Hills. The Ridges, Ashers Fiarms, Crosspoints, North River Forest, Hidden View Farm, are ALL, comprised of homes in the 600-600K ranget? How can this possibly be a "low income sector?"??

BRTB Response: The DRTB defines kise-income as the population with incomes at or below 200% of the poverty level. The primary data sounce for data on low-income persons is the Cercus Bureaux American Community Survey (ACS). According to the latest 5-year ACS estimates, 27.4% of the population in the Battimore region has an income at or below 200% of the poverty line. The BRTB uses a geography called a Transportation Analysis Zone (TAZ) to model travel behavior. They are constructed using Cercus Block units and are smaller than Census Tracts. We identify low-income TAZs through the use of a regional threshold. A TAZ is identified as a low-income sees if it has a occomitation of low-income population (below 200% of the poverty level) greater than the regional average of 21.4%. So any TAZ where more than 21.4% of persons are estimated to have incomes below 200% of the poverty level will be considered low-income.

While this method is useful, it does include assumptions that can have significent margins of extor associated with them. Plast of this is because the data we rally an from the Centure Bureau its provided at the Centure Block Group level, which are simaliar geographic areas than Centure Tracts. Margins of error tend to be larger in amalier geographic areas. TAZs can be even smaller geographics than Centure Block Groups, requiring a method to apportion Centure Block Groups atta to the TAZ level. Apportioning data from the larger geographic units (Centure Block Groups) to smaller geographic units (TAZs) can introduce error as well. This can particularly be the case for steas where the population of low-income persons is very near the tegional average, because that makes it more likely that the margin of error will spen the threshold for being considered a low-income area. This is the case for the area you identified when you look at the



SUMMARY OF PUBLIC COMMENTS AND BITTE RESPONSES.

2007 2025 in graph today improvement frogeries and the Associated Air Studies Configurate Discount about

Census Tract level data. Every method requires some simplifying assumptions, and we chose ours based on prior work at the BRTB and based on the methods trusted at other organizations doing similar work. However, you may find some inconsistencies when looking at individual TAZs. When you look at the region or a county, you're likely to have a reasonably accurate picture of where low-income populations live.

APPENDIX H

ASSOCIATED BRTB RESOLUTIONS

BALTIMORE METROPOLITAN PLANNING ORGANIZATION

BALTIMORE REGIONAL TRANSPORTATION BOARD RESOLUTION #23-2

APPROVAL OF THE BALTIMORE REGION 2023-2026 TRANSPORTATION IMPROVEMENT PROGRAM AND THE ASSOCIATED CONFORMITY DETERMINATION OF THE 2023-2026 TIP AND MAXIMIZE2045

WHEREAS, the Baltimore Regional Transportation Board is the designated Annapolis and Baltimore, the counties of Anne Arundel, Baltimore, Carroll, Harford, Howard, and Queen Anne's, as well as representatives of the Maryland Department of Transportation, the Maryland Department of the Environment, the Maryland Department of Planning, the Maryland Transit Administration, and Annapolis Transit; and Metropolitan Planning Organization for the Baltimore region, encompassing Baltimore Urbanized Area, and includes official representatives of the cities

and meets all of the requirements of the May 2016 final rule governing the development WHEREAS, the FY 2023-2026 Baltimore Region Transportation Improvement Program was prepared in response to the Infrastructure Investment and Jobs Act (IIJA), of metropolitan plans and programs, and all projects and activities funded in the FY 2023 2026 TIP have been developed in relationship to the regionally adopted Maximize2045: A Performance-Based Transportation Plan; and WHEREAS, the FY 2023-2026 Baltimore Region Transportation Improvement Program is a prioritized program of transportation projects which are financially constrained by year and includes a financial plan that demonstrates that projects can be implemented using available revenue sources; and WHEREAS, the conformity analysis as reported in the "Conformity Determination of the FY 2023-2026 Transportation Improvement Program and Maximize2045," dated August 2022, provides the basis for a finding of conformity to the 8-hour ozone national ambient air quality standard (NAAQS) SIP for the Baltimore region, which includes meeting the 2012 Reasonable Further Progress motor vehicle emissions budgets, as determined adequate by U.S. EPA. This addresses three ozone NAAQS: 1997, 2008, and 2015. (Attachment 1: Tables 1 and 2); and

Program including a public review from June 29 to August 1, 2022. The public meeting. The draft FY 2023-2026 TIP document was also supported by an online a range of outreach strategies were employed to share information about the FY 2023-2026 Baltimore Region Transportation Improvement Storymap, dashboard, and interactive map. Some XX comments were submitted and review included presentations to BRTB subcommittees and one virtual considered by the BRTB; and WHEREAS,

WHEREAS, the FY 2023-2026 Baltimore Region Transportation Improvement Program uses federal and matching funds as well as Toll Revenues (for project categories see Attachment 2).

NOW, THEREFORE, BE IT RESOLVED that the Baltimore Regional Transportation Board approves the FY 2023-2026 Baltimore Region Transportation Improvement Program. I HEREBY CERTIFY that the Baltimore Regional Transportation Board, as the Metropolitan Planning Organization for the Baltimore region, approved the aforementioned resolution at its August 23, 2022 meeting.

8-23-2022 Date

Sam Snead, Chair Baltimore Regional Transportation Board

Attachment 1

Table 1. VOC Emissions Test Results (average summer weekday, tons/day)

2025 2035 2045	15.74	40.2 40.2	Pags Pags
	Total Emission	Conformity Budget	Conformity Res

Baltimore region (motor vehicle emission budgets determined adequate by EPA 1 2012, 8-hour ozone Reasonable Further Progress (RFP) SIP budget for the on February 22, 2016)

Table 2. Weekday NOx Emissions Test Results (average summer weekday, tons/day)

2045	9.83	93.5	Pass
2035	10.48	93.5	Pass
2025	18.42	93.5	Pass
	Total Emissions	Conformity Budget ¹	Conformity Result

¹ 2012, 8-hour ozone Reasonable Further Progress (RFP) SIP budget for the Baltimore region (motor vehicle emission budgets determined adequate by EPA on February 22, 2016)

Attachment 2

Overview of the 2023-2026 TIP

- 131 federally-funded and regionally significant projects
- 7 are new projects
- \$4.25 billion in proposed federal, state, local, and toll funds
- \$2.59 billion federal; \$1.66 billion state/local
- highway, transit, bicycle and pedestrian projects
- maintaining, operating and expanding the transportation system
- Projects support long-range transportation goals
- for example: accessibility, safety, and prosperity.
- Funding limited
- Programmed funds cannot exceed what is reasonably expected to be available from local, state, and federal sources

2023 - 2026 TIP Project Categories

- 35.3 percent highway preservation
- 21.3 percent highway capacity
- 18.8 percent transit preservation
- 10.6 percent ports
- 6.5 percent emission reduction strategies
- 4.4 percent commuter rail preservation
- 2.4 percent environmental and/or safety

0.7 percent enhancement program

- 0.04 percent miscellaneous
- 0.0 percent transit capacity (no projects submitted in this timeframe)
- 0.0 percent commuter rail capacity (no projects submitted in this timeframe)

APPENDIX I

GLOSSARY OF TERMS

GLOSSARY OF TERMS

3-C	Continuing, cooperative and comprehensive	MDOT	Maryland Department of Transportation
ACS	American Community Survey	MDTA	Maryland Transportation Authority
ADA	Americans with Disabilities Act of 1990	MPA	Maryland Port Administration
BMC	Baltimore Metropolitan Council	MPO	Metropolitan Planning Organization
BRTB	Baltimore Regional Transportation Board	MTA	Maryland Transit Administration
CAAA	Clean Air Act Amendments of 1990	NAAQS	National Ambient Air Quality Standards
CFR	Congressional Federal Register	NBI	National Bridge Inventory
CIP	Capital Improvement Program	NEPA	National Environmental Policy Act
CMAQ	Congestion Mitigation and Air Quality	NHPP	National Highway Performance Program
CMP	Congestion Management Process	NHS	National Highway System
CTP	Consolidated Transportation Program	NOx	Oxides of Nitrogen
DBE	Disadvantaged Business Enterprise	NPMRDS	National Performance Management Research Data Set
DOT	Department of Transportation	OA	Obligation Authority
EJ	Environmental Justice	PAC	Public Advisory Committee
EPA	Environmental Protection Agency	PBPP	Performance Based Planning and Programming
ERS	Emission Reduction Strategy	PHED	Peak-hour Excessive Delay
FARS	Fatality Analysis Reporting System	PM2.5	Particles smaller than 2.5 micrometers
FAST	Fixing America's Surface Transportation	POP	Program of Projects
FHTF	Federal Highway Trust Fund	RIPD	Regional and Intermodal Planning Division
FHWA	Federal Highway Administration	ROW	Right-of-Way
FTA	Federal Transit Administration	SHA	State Highway Administration
HHS	U.S. Department of Health & Human Services	SIP	State Implementation Plan
HSIP	Highway Safety Improvement Program	STIP	State Transportation Improvement Program
ICG	Interagency Consultation Group	SOV	Single Occupancy Vehicle
IIJA	Infrastructure Investment and Jobs Act	TAM	Transit Asset Management
IRI	International Roughness Index	TAZ	Transportation Analysis Zone
ITS	Intelligent Transportation Systems	TERM	Transit Economic Requirements Model
LOTTR	Level of Travel Time Reliability	TIP	Transportation Improvement Program
LRTP	Long-range Transportation Plan	TTTR	Truck Travel Time Reliability
M&O	Management and Operations	TZD	Toward Zero Deaths
MAA	Maryland Aviation Administration	ULB	Useful Life Benchmarks
MAP-21	Moving Ahead for Progress in the 21st Century	USC	United States Code
MARC	Maryland Commuter Rail	VOC	Volatile Organic Compounds
MD-JARC	Maryland Job Access Reverse Commute Program	WMATA	Washington Metropolitan Area Transit Authority
MDE	Maryland Department of the Environment		

APPENDIX J

PROPOSED CONGRESSIONALLY DESIGNATED PROJECTS

City of Annapolis	
PROJECT NAME	REQUESTED AMOUNT
Electric Transit Systems Project	\$3,000,000
West East Express (WEE) and College Creek Connector Trail	\$2,750,000
Annapolis G0 on-demand transit	\$1,500,000
Anne Arundel County	
PROJECT NAME	REQUESTED AMOUNT
BWI Spur Trail Extension to Nursery Road Light Rail	\$2,000,000
Parole Transportation Center	\$5,000,000
Odenton MARC Station Development	\$5,000,000
Trail Spurs and Connectors	\$1,500,000
Baltimore City	
PROJECT NAME	REQUESTED AMOUNT
Baltimore Greenway Trail Network	\$2,500,000
Prioritizing Accessibility in Gateway Transit Corridors	\$3,000,000
Baltimore County	
PROJECT NAME	REQUESTED AMOUNT
Broening Highway/Sparrows Point Interchange	\$1,000,000
Carroll County	
N/A	
Harford County	
PROJECT NAME	REQUESTED AMOUNT
N/A	
Howard County	
PROJECT NAME	REQUESTED AMOUNT
South Entrance Trail	\$5,900,000
Montgomery County Flash Bus Expansion to Howard County Maryland	\$3,350,000
Queen Anne's County	
PROJECT NAME	REQUESTED AMOUNT
Thompson Creek Connector Road	\$3,500,000
US 50 Pedestrian and Bicycle Overpass	\$15,000,000

Maryland Department of Transportation - Maryland Aviation Administration		
PROJECT NAME	REQUESTED AMOUNT	
Air Traffic Control Tower's at BWI and Martin Airports	\$20,700,000	
Relocating Taxiway F at BWI Airport	\$20,000,000	
Maryland Department of Transportation – Maryland Transportation	n Authority	
PROJECT NAME	REQUESTED AMOUNT	
Tier II NEPA Bay Crossing	\$10,000,000	
Maryland Department of Transportation – Maryland Transit Administration		
PROJECT NAME	REQUESTED AMOUNT	
MARC Train Penn Line Fourth Track at BWI	\$7,000,000	
Eastern Bus Division – Zero Emission Conversion Project	\$10,000,000	
Maryland Department of Transportation – Maryland State Highway Administration		
PROJECT NAME	REQUESTED AMOUNT	
Thomas Johnson Bridge Design	\$10,000,000	
I-81 Phases 3-4 Reconstruction	\$10,000,000	
Triple Bridges Study	\$750,000	
I-695 Interchange Reconstruction at I-70	\$10,000,000	

These projects could be included in the adopted transportation plan if additional funds beyond the reasonably anticipated financial resources identified in the plan become available.



Anne Arundel Count	ty
--------------------	----

11-1801-42 - Hanover Road Corridor Improvement	106
11-1103-13 - Furnace Avenue Bridge over Deep Run	108
11-1208-13 - Harwood Road Bridge over Stocketts Run	110
11-1402-13 - Magothy Bridge Road Bridge over Magothy River	112
11-1403-13 - O'Connor Road Bridge over Deep Run	114
11-1601-19 - McKendree Road Culvert over Lyons Creek	116
11-1602-13 - Polling House Road Bridge over Rock Branch	118
11-2105-13 - Hanover Road Bridge over Deep Run	120
11-2106-13 - Conway Road Bridge over Little Patuxent River	122
11-2107-13 - Jacobs Road Bridge over Severn Run	124
11-2101-66 - Parole Transportation Center	126
Baltimore City	
12-2301-39 - Northern Parkway at Falls Road Traffic Safety and Bike Facility Improvements	129
12-2303-25 - Frederick Avenue ADA Upgrades (Brunswick to S. Pulaski)	131
12-1218-07 - Citywide Traffic Signals, Intelligent Transportation System and Safety Improvements	133
12-1701-04 - Transportation Management Center Upgrade	135
12-2102-03 - Greenway Middle Branch Phase 2	137
12-2304-07 - Communication Upgrades - Wireless	139
12-1215-13 - Perring Parkway Ramp over Herring Run	141
12-1216-13 - Sisson Street Bridge over CSX Railroad	143
12-1404-11 - Belair Road Complete Streets	145
12-1601-13 - Orleans Street Bridge over I-83 and City Streets	147

Page 508 of 514 2023-2026



12-1602-13 - Remington Avenue Bridge over Stony Run	149
12-1603-13 - Radecke Avenue and Sinclair Lane over Moores Run	151
12-1604-13 - I-83 Concrete Deck Mill and Resurface	153
12-1605-13 - Moravia Road Ramp Bridge over Pulaski Highway	155
12-1801-13 - Monroe Street Ramp over CSX and Russell Street over CSX	157
12-2001-11 - 25th Street Rehabilitation from Greenmount Avenue to Kirk Avenue	159
12-2002-13 - 41st Street over I-83, MTA Light Rail Tracks, and Jones Falls	161
12-2003-19 - Citywide Asset Management	163
12-2005-13 - Brehms Lane over Herring Run	165
12-2007-11 - Fremont Avenue Rehabilitation from Lafayette Avenue to Presstman Street	167
12-2008-13 - Hanover Street Over CSX	169
12-2009-13 - Howard Street over I-83, CSX, Amtrak, and Jones Falls	171
12-2010-11 - Madison Street Rehabilitation from North Milton Avenue to Edison Highway	173
12-2011-11 - Park Heights Avenue from West Rogers Avenue to Strathmore Avenue	175
12-2012-11 - Patapsco Avenue from Magnolia Avenue to Patapsco River Bridge	177
12-2013-11 - Pennington Avenue Rehabilitation from Birch Street to East Ordnance Road	179
12-2015-13 - Waterview Avenue over Ramp to 295	181
12-2106-13 - Harford Road Bridge Over CSX	183
12-2302-11 - Russell Street Pavement Rehabilitation from Russell Street Viaduct to City Line	185
12-2201-64 - RAISE Transit Priority Project	187
12-1901-99 - Capital Project Delivery Services	189
Baltimore County	
13-0001-13 - Dogwood Road Bridge No. B-0072 Over Dogwood Run	191

Page 509 of 514 2023-2026



13-0803-13 - Mohrs Lane Bridge No. B-0143 over CSX Railroad	193
13-1012-13 - Hammonds Ferry Road Bridge No. B-0100 over CSX Railroad	195
13-1107-13 - Piney Grove Road Bridge No. B-0140 over CSX railroad	197
13-1108-13 - Peninsula Expressway Bridge No. B-0119 over CSX Railroad	199
13-1208-13 - Golden Ring Road Bridge No. B-0110 over Stemmers Run	201
13-1701-13 - Rossville Boulevard Bridge No. B-0132 over Amtrak & Orems Road	203
13-8901-14 - Bridge Inspection Program	205
Carroll County	
14-1103-13 - Stone Chapel Road Bridge over Little Pipe Creek	207
14-1602-13 - Gaither Road Bridge over South Branch Patapsco River	209
14-1603-13 - McKinstrys Mill Road Bridge over Sam's Creek	211
14-1802-13 - Hughes Shop Road Bridge over Bear Branch	213
14-2101-13 - Old Kays Mill Road Culvert over Beaver Run	215
14-2102-13 - Brown Road Culvert over Roaring Run	217
14-2103-13 - McKinstrys Mill Road over Little Pipe Creek	219
14-2201-13 - Patapsco Road Bridge over East Branch Patapsco River	221
14-2202-13 - Upper Beckleysville Road Bridge over Murphy Run	223
14-9401-14 - Bridge Inspection Program	225
Harford County	
15-1001-13 - Abingdon Road Bridge #169 over CSX Railroad	227
15-1601-13 - Glenville Road Bridge #30 over Mill Brook	229
15-2001-13 - Grier Nursery Road Bridge #43 over Deer Creek	231
15-2002-13 - Hookers Mill Road Bridge #13 over Bynum Run	233

Page 510 of 514 2023-2026



15-2101-13 - Madonna Road Bridge #113 over Deer Creek	235
15-2102-13 - St. Clair Bridge Road Bridge #100 over Deer Creek	237
15-2103-13 - Stafford Road Bridge #162 over Buck Branch	239
15-2104-13 - Trappe Church Road Bridge #161 over Hollands Branch	241
15-2201-13 - Moores Road Bridge #78 over a tributary to Gunpowder Falls	243
15-2202-13 - Hess Road Bridge #81 over Yellow Branch	245
15-9411-14 - Bridge Inspection Program	247
Howard County	
16-1410-41 - Snowden River Parkway: Broken Land Parkway to Oakland Mills Road	249
16-1901-42 - US 29/Broken Land Parkway Interchange and North South Connector Road	251
16-0436-13 - Bridge Repair and Deck Replacement	253
16-2201-13 - Replacement of Bridge No. HO-040 on Union Chapel Road over Cattail Creek	255
Maryland Transportation Authority	
22-1901-45 - I-95 Fort McHenry Tunnel: Port Covington Access	257
22-2201-19 - I-895/Baltimore Harbor Tunnel Toll Plaza and Interchange Improvements	259
25-1801-41 - I-95 Express Toll Lanes Northbound Extension	261
25-2101-41 - I-95 Southbound Part-Time Shoulder Usage	263
Maryland Port Administration	
30-2101-82 - Dundalk Marine Terminal Resiliency and Flood Mitigation Improvements	265
30-2301-83 - Port of Baltimore Rail Capacity Modernization Project	267
32-2101-83 - Howard Street Tunnel	269
MTA - Transit	
40-1602-05 - Urban Transit Systems - Capital Assistance	271

Page 511 of 514 2023-2026



40-1802-05 - Bus and Paratransit Vehicle Overhaul and Replacement	273
40-9501-05 - Rural Transit Systems - Capital Assistance	276
40-9502-05 - Small Urban Transit Systems - Capital Assistance	278
40-9901-01 - Ridesharing - Baltimore Region	280
40-0104-61 - Small Urban Transit Systems - Operating Assistance	282
40-1203-65 - Kirk Bus Facility Replacement - Phase 1 & 2	284
40-1204-64 - Bus and Rail Preventive Maintenance	286
40-1502-69 - Seniors and Individuals with Disabilities	288
40-1603-61 - Urban Transit Systems - Operating Assistance	290
40-1801-64 - Agencywide System Preservation and Improvement	292
40-1803-64 - Bus System Preservation and Improvement	294
40-1804-63 - Metro and Light Rail Rolling Stock Overhauls and Replacement	296
40-1805-64 - Metro and Light Rail System Preservation and Improvement	299
40-2301-65 - Eastern Bus Facility	301
40-2302-63 - Zero Emission Infrastructure and Rolling Stock	303
40-9204-61 - Rural Transit Systems - Operating Assistance	306
MTA - Commuter Rail	
70-1501-53 - MARC Rolling Stock Overhauls and Replacement	308
70-1502-54 - MARC Improvements	311
70-1503-55 - MARC Facilities	314
Office of the Secretary	
90-1401-39 - State Safety Oversight	317
90-1901-99 - Baltimore-Washington Superconducting Maglev (SCMAGLEV) Project	319

Page 512 of 514 2023-2026



SHA - Regional	
60-9903-29 - Areawide Transportation Alternatives Projects	321
60-9506-38 - Areawide Environmental Projects	323
60-9504-04 - Areawide Congestion Management	326
60-9310-13 - Areawide Bridge Replacement And Rehabilitation	329
60-9501-11 - Areawide Resurfacing And Rehabilitation	331
60-9508-19 - Areawide Safety And Spot Improvements	334
60-9511-19 - Areawide Urban Reconstruction	338
60-0702-99 - Morgan State University Transportation Research Program	341
SHA - Anne Arundel County	
61-1701-41 - MD 175: Sellner Road/Race Road to McCarron Court	343
61-2301-41 - MD 2: US 50 to Arnold Road	346
61-2302-41 - MD 3: Waugh Chapel Road/Riedel Road to MD32/I-97	348
61-2303-41 - MD 170: Norcross Lane to Wieker Road	350
61-2304-41 - MD 214: MD 468 to Camp Letts Road	352
61-2101-13 - MD 173: Bridge Replacement over Rock Creek	354
SHA - Baltimore County	
63-1601-41 - I-695: US 40 to MD 144	356
63-1802-41 - I-695: I-70 to MD 43	358
63-1701-13 - I-83: Bridge Replacement over Padonia Road	360
63-1704-13 - US 1: Bridge Replacement over CSX	362
63-1706-13 - US 40: Bridge Replacements over Little & Big Gunpowder Falls	364
63-2001-13 - MD 151/MD 151B: Bridge Replacements	366

Page 513 of 514 2023-2026



63-2002-13 - I-695: Bridge Replacement on Putty Hill Avenue	368
63-2201-12 - I-695: Reconstruction of Interchange at I-70	370
63-2202-13 - I-95/I-695 Interchange Bridge Deck Replacement	373
SHA - Carroll County	
64-2201-13 - MD 91: Bridge Replacements over North Branch of Patapsco River and MD Midland Railroad	375
SHA - Harford County	
65-1601-12 - MD 24: South of Stirrup Run Culvert to Deer Creek Bridge, Section G	378
65-2101-13 - US 1: Bridge Replacements at Tollgate Road and Winters Run	380
SHA - Howard County	
66-1703-41 - MD 32: Linden Church Road to I-70, Capacity & Safety Improvements	382

Page 514 of 514 2023-2026